COUNTY OF SAN MATEO PLANNING AND BUILDING DEPARTMENT

DATE: February 23, 2022

- **TO:** Planning Commission
- **FROM:** Planning Staff
- **SUBJECT:** Consideration of a Design Review Permit and a Non-Conforming Use Permit, pursuant to Sections 6565.3 and 6137 of the San Mateo County Zoning Regulations, respectively, and a Grading Permit for 305 cubic yards of earthwork, pursuant to Section 9283 of the San Mateo County Grading Regulations, to allow construction of a new 2,644 sq. ft. two-story, single-family residence with an attached two-car garage on a nonconforming 6,205 sq. ft. parcel, at 434 Summit Drive in the County unincorporated Emerald Lake Hills area. A Non-Conforming Use Permit is required to allow lot coverage of 28.25 percent, where 25 percent is the maximum, floor area of 2,644 sq. ft. where 2,400 sq. ft. is the maximum, and a combined side yard setback of approximately 16 feet, where 20 feet is the minimum, in the Residential Hillside (RH) Zoning District. Four (4) significant trees are proposed to be removed.

County File Number: PLN 2021-00029 (Spiegel)

PROPOSAL

The applicant is proposing to demolish the existing single-family residence and garage and construct a new house with an attached two-car garage on a non-conforming 6,205 sq. ft. parcel, where 12,000 sq. ft. is the minimum parcel size. The project requires a Design Review Permit for the new development and removal of four significant trees, a Non-Conforming Use Permit to allow exceptions to the floor area and lot coverage limits and for a reduced left side setback, as described above, and a Grading Permit for 305 cubic yards (200 c.y. of cut and 105 c.y. of fill) of earthwork. The property slopes up from the street, and from the right-side property line downward to the left side property line with an average slope of 9 percent. Surrounding parcels are of conforming and non-conforming sizes and are also developed with single-family residences.

RECOMMENDATION

That the Planning Commission approve the Design Review Permit, Non-Conforming Use Permit, and Grading Permit, for County File Number PLN 2021-00029, based on and subject to the required findings and conditions of approval listed in Attachment A.

BACKGROUND

Report Prepared By: Erica Adams, Project Planner, Telephone 650/363-1828

Applicant: Daniel Spiegel, of Spiegel Aihara Workshop

Owner: Katrien Masschelein and Alexander Lee-Rodgers

Location: 434 Summit Drive, Emerald Lake Hills

APN: 057-143-100

Size: 6,205 sq. ft.

Existing Zoning: RH/DR (Residential Hillside/Design Review)

General Plan Designation: Low Density Residential/Urban

Sphere-of-Influence: City of Redwood City

Existing Land Use: Single-Family Residential

Water Supply: City of Redwood City Municipal Water Department

Sewage Disposal: Emerald Lakes Sewer District

Flood Zone: Zone X, Panel Number 06081C0282E, Effective Date: October 16, 2012

Environmental Evaluation: This project is exempt from environmental review pursuant to the California Environmental Quality Act (CEQA) Guidelines, Section 15303, Class 3, relating to construction single-family residence in a residential zone, in an urbanized area where all public services and facilities are available, and the project area is not environmentally sensitive. The property is located in an established residential community and is served by public water and sewer districts.

Setting: The property slopes up from the street with an average slope of 9 percent, and is developed with a single-family residence constructed in 1941. Surrounding parcels are of conforming and non-conforming sizes and are also developed with single-family residences.

Chronology:

<u>Date</u>		Action
June 13, 2018	-	Planning Commission approves a Non-Conforming Use Permit (PLN 2017-00365) for a 1,788 sq. ft. addition to the existing residence. No construction occurred.
September 8, 2020		The subject parcel is sold to new owners.
January 26, 2021	-	Application is submitted for Design Review Permit for a new house. Application is subsequently deemed incomplete.
April 5, 2021		Additional application materials are submitted and routed for review-by-agencies.
June 11, 2021	-	Project deemed complete and scheduled for Design Review hearing.
July 6, 2021		At the Emerald Lake Hills Design Review Officer (DRO) hearing, the DRO recommended approval of the project.
October 20, 2021		Staff encourages the applicant to make project modifications to better comply with the zoning regulations. Modifications resulted in minor exterior changes with regard to Design Review.
December 7, 2021	-	Revised plans are submitted which increase the project's compliance with zoning regulations.
February 23, 2022		Planning Commission public hearing.
51001001011		

DISCUSSION

- A. <u>KEY ISSUES</u>
 - 1. Conformance with the General Plan

The General Plan Visual Quality Policy 4.4 requires the appearance of urban development to "promote aesthetically pleasing development." The General Plan then calls for the establishment of guidelines for communities to achieve these goals. The establishment of the Design Review (DR) Zoning District, Section 6565 of the San Mateo County Zoning Regulations, is the mechanism that fulfills this directive. A project that complies with the Emerald Lake Hills Design Standards (Section 6565.15 of the San Mateo County Zoning Regulations) therefore conforms to the General Plan Policies 4.14 (*Appearance of New Development*) and 4.35 (*Urban Area Design Concept*). These policies require structures to promote and enhance good design, as well as improve the appearance and visual character of development in the area by managing the location and appearance of the structure. The project has been reviewed by the Emerald Lake Hills Design Review Officer and has been found to be in compliance with the Design Review Standards for Emerald Lake Hills. A detailed discussion is provided in Section A.3 of this report.

2. <u>Conformance with the Zoning Regulations</u>

A summary of project conformance with the current requirements of the Residential Hillside Zoning District is provided in the table below:

Development Standards	Zoning Requirements	Existing (to be demolished)	Proposed
Minimum Building Site Area	12,000 sq. ft. for slope of 9%	6,205 sq. ft.* 9% slope	No change
Minimum Building Site Width	50 ft.	61 ft.	No change
Minimum Setbacks			
• Front	20 ft.	27.07 ft.	20 ft.
• Rear	20 ft.	41.97 ft.	20 ft.
 Sides* 	* *Combined total of 20 feet with a minimum of 7.5 ft. on each side	Left side 9.75 ft.	Left side 8'-7 $\frac{5}{8}$ "*
		Right side 6.65 ft.	Right side 7.5 ft.
		Combined approx. 16	Combined approx. 16
Maximum Lot Coverage	25% or 1551.2 sq. ft.	22.8% or 1,413 sq. ft.	28.25% * or 1,753 sq. ft.*
Maximum Building Floor Area	30% or 2,400 sq. ft.	24.5% or 1,995 sq. ft.	42.6%* or 2,644 sq. ft.*
Maximum Building Height	28 ft.	21 ft.	28 ft.
Minimum Parking	2 covered spaces and 2 uncovered guest spaces	2 covered space and 2 uncovered guest spaces	2 covered spaces and 2 uncovered guest spaces

Development Standards	Zoning Requirements	Existing (to be demolished)	Proposed
* Non-conformity will be addressed by the Use Permit application.			

The existing residence, built in 1941, was constructed prior to the adoption and implementation of current zoning regulations, and therefore does not conform to the minimum side setback and combined side setback of the RH Zoning. New development is required to conform to the existing zoning district unless a Non-Conforming Use Permit is granted. The requested Non-Conforming Use Permit is necessary to address the proposed lot coverage, floor area, and front left side yard setbacks (as indicated by an asterisk *).

Project conformance with Use Permit findings is discussed in further detail in Section A.4 of this report.

3. Conformance with the Design Review Regulations

The project was heard on July 6, 2021, at the Emerald Lake Hills Design Review Officer meeting. Two members of the public submitted written correspondence (Attachment J) and attended the Zoom meeting. The correspondence expressed concern regarding the number of exceptions being sought for this project. One letter of support of the project was received prior to the Planning Commission hearing (Attachment J).

At the hearing, the DRO recommended approval of the design review permit, finding that the design of the new house is consistent with applicable Design Review Standards, Section 6515.15 of the Zoning Regulations. In addition, the DRO recommended that the project better comply with the zoning regulations and that changes to the proposal should be made. The applicant modified the design to reduce the level of non-conformity of the proposal by reducing the size of the garage by 44 sq. ft. and meeting the 20foot front yard setback. Project modifications resulted in minor exterior changes with regard to Design Review.

The project's compliance with these Design Review Standards is discussed below:

- a. <u>Site Planning</u>: Requires the siting of new buildings on a parcel in locations which achieve the following five objectives:
 - (1) Minimize tree removal.

The applicant submitted an arborist report from Ellyn Shea, Consulting Arborist, dated February 3, 2021 (Attachment G), which was prepared to evaluate the health of the trees, both on site and ones in close proximity on adjacent properties, and potential construction impacts. The report was reviewed by the County Arborist and staff.

The applicant stated that the proposed residence was designed to preserve two mature Coastal Oak trees, 21-inch and 28-inch DBH (diameter at breast height) in the right rear yard.

The proposal involves the removal of four (4) significant trees either due to proximity to proposed development or due to tree health. The trees proposed for removal are located in the front yard and within the Summit Drive public right-of way. The condition of two (2) Coast Redwoods, a 17-inch DBH and 11inch DBH, were determined to be poor (Trees No.3 and No.4). An 8-inch DBH Scarlet Oak tree (Tree No.2) is too close to proposed development, and a 10-inch DBH Coast Oak tree (Tree No.5) is near the house footprint and will be impacted during excavation. The County Arborist concurred with these assessments.

Oak trees are classified within the RH Zoning as native trees and must be replaced with a native species. A condition of approval (No. 4) has been proposed requiring the trees to be replaced at a 1:1 ratio with a 15-gallon or greater tree of a native species. Tree protection measures, as provided in the arborist report, are required by Condition No. 3 for the remaining trees on the site during construction.

(2) Minimize alteration of the natural topography.

The subject parcel has a mild cross parcel slope with disturbed areas which are flat. The proposed 305 c.y. of grading is needed for a new house pad and driveway and is a moderate amount that would not significantly alter the natural topography.

(3) Respect the privacy of neighboring houses and outdoor living areas.

The proposed residence respects the privacy of neighboring houses, as the side of the house closest a property line (right side) has smaller windows. Additionally, both decks are positioned for privacy, with one deck in the rear yard and a second story deck located ten feet from the left property line. In addition, the parcels around the subject parcel are irregular in shape and development on the property have staggered alignment which allows for privacy. Furthermore, the proposed development will retain mature trees in the rear portion of the yard and along the property lines on adjacent parcels.

Based on the foregoing, privacy impacts to the neighboring houses and outdoor living areas are minimized with this proposal.

(4) Minimize blockage of sunlight on neighboring housing and outdoor living areas.

Blockage of sunlight on outdoor living areas is minimized. The tallest portions of the proposed residence will not block sunlight on neighboring houses or outdoor areas due to adherence to the required minimum setbacks, existing mature trees, and the location of adjacent development.

(5) Minimize alteration of streams and natural drainage channels.

There are no streams or drainage channels that would be impacted by this project.

b. <u>Architectural Styles</u>: Requires buildings to be architecturally compatible with existing buildings and reflect and emulate architectural styles and the natural surroundings of the immediate area.

There is a wide array of residential styles in the immediate surrounding area. The proposed residence has a contemporary style that differs from the neighborhood, but integrates wood in the design to achieve compatibility. As such, the DRO found that the architectural style of the project is compatible with nearby residences and the natural surroundings.

c. <u>Unenclosed Spaces</u>: Requires avoiding the creation of space beneath buildings and prohibits buildings that are predominantly built on stilts.

No unenclosed spaces, or structures built on stilts, would be created by this proposal.

d. <u>Building Shapes and Bulk</u>: Requires that buildings are designed with shapes that respect and conform to the natural topography of the site.

The subject parcel has a slope of 9 percent and has previously been developed with a flat building pad area. The proposed development will conform to the existing topography. In addition, the proposed roof

would have an angular design which provides some change in the shape of some of the elevations.

e. <u>Facades</u>: Requires well-articulated and proportioned facades.

The proposed residence has a contemporary style that would achieve articulation using the application of different siding materials and window patterns. The proposed structure will not create any massive blank walls.

f. <u>Roofs</u>: Requires pitched roofs.

The roof plan of the house includes pitched roofs and complies with this design standard.

g. <u>Materials and Colors</u>: Requires that varying architectural styles are made compatible by using similar materials and colors that blend with the natural setting and the immediate area.

The proposed development utilizes stucco and wood as siding exterior materials. Stucco is not identified as a recommended material; however, it is often used as it meets fire codes. The proposed development would have light grey stucco exterior and would integrate cedar siding which is compliant with the DR standards and blend with the natural setting.

h <u>Utilities</u>: New utilities should be placed underground.

As required by zoning, new utilities are proposed to be placed underground.

i. <u>Paved Areas</u>: Requires minimization of paved areas.

The amount of proposed paved area is limited to that necessary for appropriate vehicle access and parking. The surface of the existing driveway to the detached garage (to be demolished) at the rear of the parcel would be removed. The applicant proposes to use pavers for the walkways and around the rear patio.

4. <u>Conformance with the Use Permit Regulations</u>

As a legal, non-conforming parcel (6,205 sq. ft., where 12,000 sq. ft. is the minimum), development which does not meet current zoning standards can be allowed with the approval of a Non-Conforming Use Permit, per Section 6137 of the Zoning Regulations. The following is a discussion of the project conformance with required findings, per Sections 6137 and 6503 of the

Zoning Regulations, for the Planning Commission to grant the Non-Conforming Use Permit:

a. <u>The proposed development is proportioned to the size of the parcel on</u> which it is being built.

The parcel is non-conforming in size, approximately 50 percent smaller than the minimum lot size. The exceptions being requested are relatively minor where the residence would appear proportional to the parcel size as viewed from the street. The proposed lot coverage of the proposed residence is over the maximum by 3.25 percent or 196 square feet. The proposed floor area is over the maximum by 244 sq. ft. (approximately the size of one additional room). Both exceedances are indiscernible to the public and do not substantially alter the project's proportionality.

b. <u>All opportunities to acquire additional contiguous land in order to</u> achieve conformity with the zoning regulations currently in effect have been investigated and proven to be infeasible.

All parcels contiguous to the sides of the subject parcel are privately owned and developed with single-family residences. The acquisition of these properties to achieve a conforming parcel and project size is not feasible because the adjacent parcels are already developed, are either non-conforming in size, or do not have an adequate amount of square footage over the minimum parcel size. One adjacent parcel exceeds the minimum parcel size and could provide additional square footage to improve the subject parcel's conformity, however, the owner contacted the owner of that neighboring parcel and was not able to purchase additional land (Attachment K).

c. <u>The proposed development is as nearly in conformance with the</u> zoning regulations currently in effect as is reasonably possible.

As described in Section A.2 of this report, the proposal requires relief from three requirements of the RH Zoning District, combined side yard setback, lot coverage, and floor area. The exceptions are relatively minor and are as nearly in conformance with the zoning regulations currently in effect as is reasonably possible, as described by staff below:

Combined Side Yard Setback: The request for an 8'- $7^{\frac{5}{8}}$ left setback, exceeds the minimum RH Zoning District 7.5-foot setback, however a 12.5-foot is minimum is required to achieve a 20 feet combined side yard setback. The 4-foot encroachment is necessary to accommodate 36 sq. ft. portion of a garage within the left setback.

Lot coverage and floor area: The parcel is much smaller than adjoining parcels. The requested additional 3.25 percent of lot coverage and 244 sq. ft. of additional floor area are reasonable to allow the property owner to achieve development preferences such as maintenance of design integrity, retention of mature, native trees and leaving portions of the parcel undisturbed.

d. <u>The establishment, maintenance, and/or conducting of the proposed</u> <u>use will not, under the circumstances of the particular case, result in a</u> <u>significant adverse impact to coastal resources, or be detrimental to</u> <u>the public welfare or injurious to property or improvements in the said</u> <u>neighborhood.</u>

The proposed design of the residence is compatible with the surrounding residences or with the Emerald Lake Hills community due to project adherence to Emerald Lake Hills Design Review Standards and achieves development preferences such as maintenance of design integrity, retention of mature, native trees and leaving portions of the parcel undisturbed. The project has been reviewed by Cal-Fire and the Department of Public Works and preliminarily approved. Conditions of approval have been added to Attachment A. The project is not located in the Coastal Zone and would not impact coastal resources. Based on the foregoing, staff has determined that this proposal would not be detrimental to the public welfare or injurious to property or improvements.

e. <u>Use permit approval does not constitute a granting of special</u> <u>privileges.</u>

Section 6137 allows for substandard-size parcels to request relief from development standards which are based on a model of conforming parcel size. The requested setback encroachment, lot coverage, and square footage is consistent with minor exceptions which are commonly granted for existing residences at the staff level through a Home Improvement Exception (HIE). An HIE can be used to grant encroachment of up to 150 sq. ft. into a side setback, or an additional 250 sq. ft. of floor area. However, in this case, the proposed design of this residence makes future additions difficult to construct without diminishing the overall desired aesthetic. Due to the minor nature of the exceedances which could be achieved through a future HIE, the exception is not granting any special privilege that cannot eventually be granted. In addition, the lot is significantly substandard in size and the size of the proposed residence would be consistent with other houses in the neighborhood.

5. <u>Conformance with the Grading Ordinance</u>

The granting of the requested grading permit will not have a significant adverse effect on the environment. The proposed grading is required to construct a new single-family residence. This project has been reviewed by the Department of Public Works and the Building Inspection Section's Geotechnical Engineer.

The project conforms to the criteria of Chapter 8, Division VII, San Mateo County Ordinance Code ("Grading Regulations" or "Grading Ordinance"), including the standards referenced in Section 8605. The project, as proposed and conditioned, conforms to the standards in the Grading Ordinance, specifically in the areas of erosion and sediment control, dust control, and the timing of grading activity.

The project is consistent with the General Plan. As proposed and conditioned, the project complies with General Plan Policies 2.23 (*Regulate Excavation, Grading, Filling, and Land Clearing Activities Against Accelerated Soil Erosion*) and 2.17 (*Erosion and Sedimentation*), because the project includes measures to maintain the existing slope and minimizes the removal of significant trees.

B. ENVIRONMENTAL REVIEW

This project is exempt from environmental review pursuant to the California Environmental Quality Act (CEQA) Guidelines, Section 15303, Class 3, relating to construction single-family residence in a residential zone, in an urbanized area where all public services and facilities are available, and the project area is not environmentally sensitive. The property is located in an established residential community and is served by public water and sewer districts.

C. <u>REVIEWING AGENCIES</u>

Building Inspection Section Building Geotechnical Section Building Drainage Section Department of Public Works Cal-Fire Emerald Lake Heights Sewer Maintenance District County Arborist Redwood City Water

ATTACHMENTS

- A. Recommended Findings and Conditions of Approval
- B. Assessor's Parcel Map and Vicinity Map
- C. Project Survey and Site Plan
- D. Project Floor and Elevations Plans
- E. Color Board
- F. Project Civil Plans
- G. Arborist Report
- H. Use Permit Supporting Statements
- I. Recommendation letter dated October 20, 2021
- J. Correspondence
- K. Request to purchase additional land from neighboring parcel

EDA:cmc - EDAGG0028_WCU.DOCX

County of San Mateo Planning and Building Department

RECOMMENDED FINDINGS AND CONDITIONS OF APPROVAL

Permit or Project File Number: PLN 2021-00029 Hearing Date: February 23, 2022

Prepared By: Erica Adams, Project Planner For Adoption By: Planning Commission

RECOMMENDED FINDINGS

For the Environmental Review, Find:

 This project is exempt from environmental review pursuant to the California Environmental Quality Act (CEQA) Guidelines, Section 15303, Class 3, relating to construction single-family residence in a residential zone, in an urbanized area where all public services and facilities are available, and the project area is not environmentally sensitive. The property is located in an established residential community and is served by public water and sewer districts.

For the Design Review, Find:

- 2. This project, as designed and conditioned, has been reviewed under and found to be in compliance with the Design Review Standards as stipulated in Chapter 28, Section 6565.15, of the San Mateo County Zoning Regulations. The proposal was reviewed and recommended for approval by the Emerald Lake Hills Design Review Officer (DRO) on July 6, 2021.
- 3. After consideration of project plans and public testimony, the DRO found that the proposed house design, as proposed and conditioned, is in compliance with the Design Review Standards because the project: (a) incorporates materials which comply with the Design Review Standards, (b) has a building shape minimizes bulk by varying building height and use of a variety of geometric shape planes (c) facades are proportioned and patterned, and (d) respects privacy of neighboring houses.

For the Non-Conforming Use Permit, find:

4. That the project complies with the required findings for a Non-Conforming Use Permit per Section 6137 in that:

- a. The development is proportioned in size as the subject parcel is approximately 50 percent the size of a conforming parcel, the exceptions are minor in scale, equivalent to approximately one additional room. The development achieves development preferences such as maintenance of design integrity, retention of mature, native trees and leaving portions of the parcel undisturbed.
- b. Both adjacent parcels are developed and there are no opportunities to acquire contiguous land.
- c. The proposed development is as nearly in conformance with the zoning regulations currently in effect as is reasonably possible, as the project requires relatively minor relief from the zoning regulations for the side yard, lot coverage and floor area.
- d. The proposal will not be detrimental to the public welfare or injurious to property or improvements, as the new construction will conform with the minimum side setback of 7.5 feet on each side, the project has been reviewed and recommended for approval by the Emerald Lake Hills Design Review Officer, and no concerns were raised by reviewing agencies such as the Building Section, Department of Public Works or Cal-Fire.
- e. The exceptions requested are not granting any special privilege as the yard encroachments and additional square footage of lot coverage and floor area are allowed under this proposal are compatible to minor exceptions commonly granted for existing homes through a Home Improvement Exception (HIE) and would result in a residence consistent with other houses in the neighborhood.

For the Grading Permit, find:

- 5. That the granting of the permit will not have a significant adverse effect on the environment. The proposed grading is required to construct a new single-family residence and associated improvements. This project has been reviewed by the Department of Public Works and the Building Inspection Section's Geotechnical Engineer.
- 6. That the project conforms to the criteria of Chapter 8, Division VII, San Mateo County Ordinance Code, including the standards referenced in Section 9280. The project, as proposed and conditioned, conforms to the standards in the Grading Regulations, specifically in the areas of erosion and sediment control, dust control, and the timing of grading activity.

7. That the project is consistent with the General Plan. As proposed and conditioned, the project complies with General Plan Policies 2.23 (*Regulate Excavation, Grading, Filling, and Land Clearing Activities Against Accelerated Soil Erosion*) and 2.17 (*Erosion and Sedimentation*), as the project includes measures to minimize the potential for erosion and sedimentation.

RECOMMENDED CONDITIONS OF APPROVAL

Current Planning Section

- 1. The project shall be constructed in compliance with the plans approved by the Planning Commission on February 23, 2022. Any changes or revisions to the approved plans shall be submitted for review by the Community Development Director to determine if they are in substantial compliance with the approved plans, prior to being incorporated into the building plans. Adjustments to the design of the project may be approved by the Design Review Officer if they are consistent with the intent of and are in substantial conformance with the Planning Commission approval. Adjustments to the design during the building permit stage may result in the assessment of additional plan resubmittal or revision fees. Alternatively, the Design Review Officer may refer consideration of the adjustments, if they are deemed to be major, to a new Emerald Lake Hills Design Review public hearing which requires payment of an additional fee of \$1,500 and surcharges.
- 2. The design review permit shall be valid for five (5) years from the date of final approval, in which time a building permit shall be issued, and a completed inspection (to the satisfaction of the building inspector) shall have occurred within 180 days of its issuance. The design review approval may be extended by one (1) year increment with submittal of an application for permit extension and payment of applicable extension fees sixty (60) days prior to the expiration date.
- 3 Four significant trees (Trees 2-5) as shown on plans dated April 1, 2021 are approved for removal. Trees designated to remain shall be protected from damage during construction per the project arborist report. Any additional tree removal is subject to the San Mateo County Tree Ordinance and will require a separate permit for removal.
- 4. The applicant shall plant four (15-gallon) replacement trees that are native to the area, two of which shall be oaks, prior to final approval of the building permit. The applicant shall provide photographs to the Design Review Officer to verify adherence to this condition prior to a final building permit sign-off by the Current Planning Section.
- 5. The approved exterior colors and materials shall be verified prior to final approval of the building permit. The applicant shall provide photographs to the Design Review Officer to verify adherence to this condition prior to final Planning approval of the building permit.

- 6. Prior to the Current Planning Section approval of the building permit application, the applicant shall also have the licensed land surveyor or engineer indicate on the construction plans: (1) the natural grade elevations at the significant corners (at least four) of the footprint of the proposed structure on the submitted site plan, and (2) the elevations of proposed finished grades. In addition, (1) the natural grade elevations at the significant corners of the proposed structure, (2) the finished floor elevations, (3) the topmost elevation of the roof, and (4) the garage slab elevation must be shown on the plan, elevations, and cross-section (if one is provided).
- 7. Once the building is under construction, prior to the below floor framing inspection or the pouring of the concrete slab (as the case may be) for the lowest floor(s), the applicant shall provide to the Building Inspection Section a letter from the licensed land surveyor or engineer certifying that the lowest floor height, as constructed, is equal to the elevation specified for that floor in the approved plans. Similarly, certifications on the garage slab and the topmost elevation of the roof are required.
- 8. If the actual floor height, garage slab, or roof height, as constructed, is different than the elevation specified in the plans, then the applicant shall cease all construction and no additional inspections shall be approved until a revised set of plans is submitted to and subsequently approved by both the Building Official and the Community Development Director.
- 9. The applicant shall adhere to all requirements of the Building Inspection Section, the Department of Public Works, and the County Fire Department.
- 10. No site disturbance shall occur, including any grading or tree/vegetation removal, until a building permit has been issued.
- 11. To reduce the impact of construction activities on neighboring properties, comply with the following:
 - a. All debris shall be contained on-site; a dumpster or trash bin shall be provided on-site during construction to prevent debris from blowing onto adjacent properties. The applicant shall monitor the site to ensure that trash is picked up and appropriately disposed of daily.
 - b. The applicant shall remove all construction equipment from the site upon completion of the use and/or need of each piece of equipment which shall include but not be limited to tractors, back hoes, cement mixers, etc.

- c. The applicant shall ensure that no construction-related vehicles impede through traffic along the right-of-way on Summit Drive. All construction vehicles shall be parked on-site outside the public right-of-way or in locations which do not impede safe access on Summit Drive. There shall be no storage of construction vehicles in the public right-of-way.
- 12. Noise sources associated with demolition, construction, repair, remodeling, or grading of any real property shall be limited to the hours from 7:00 a.m. to 6:00 p.m., weekdays, and 9:00 a.m. to 5:00 p.m., Saturdays. Said activities are prohibited on Sundays, Thanksgiving, and Christmas (San Mateo County Ordinance Code Section 4.88.360).
- 13. All new power and telephone utility lines from the street or nearest existing utility pole to the main dwelling and/or any other structure on the property shall be placed underground.
- 14. The property owner shall adhere to the San Mateo Countywide Stormwater Pollution Prevention Program "General Construction and Site Supervision Guidelines" including, but not limited to, the following:
 - a. Delineation with field markers of clearing limits, easements, setbacks, sensitive or critical areas, buffer zones, trees, and drainage courses within the vicinity of areas to be disturbed by construction and/or grading.
 - b. Protection of adjacent properties and undisturbed areas from construction impacts using vegetative buffer strips, sediment barriers or filters, dikes, mulching, or other measures as appropriate.
 - c. Performing clearing and earth-moving activities only during dry weather.
 - d. Stabilization of all denuded areas and maintenance of erosion control measures continuously between October 1 and April 30.
 - e. Storage, handling, and disposal of construction materials and wastes properly, so as to prevent their contact with stormwater.
 - f. Control and prevention of the discharge of all potential pollutants, including pavement cutting wastes, paints, concrete, petroleum products, chemicals, wash water or sediments, and non-stormwater discharges, to storm drains and watercourses.
 - g. Use of sediment controls or filtration to remove sediment when dewatering site and obtain all necessary permits.
 - h. Avoiding cleaning, fueling, or maintaining vehicles on-site, except in a designated area where wash water is contained and treated.

- i. Limiting and timing application of pesticides and fertilizers to prevent polluted runoff.
- j. Limiting construction access routes and stabilization of designated access points.
- k. Avoiding tracking dirt or other materials off-site; cleaning off-site paved areas and sidewalks using dry sweeping methods.
- I. Training and providing instruction to all employees and subcontractors regarding the Watershed Protection Maintenance Standards and construction Best Management Practices.
- m. Additional Best Management Practices in addition to those shown on the plans may be required by the Building Inspector to maintain effective stormwater management during construction activities. Any water leaving the site shall be clear and running slowly at all times.
- n. Failure to install or maintain these measures will result in stoppage of construction until the corrections have been made and fees paid for staff enforcement time.

Water Efficient Landscape Ordinance (WELO)

15. The project is subject to compliance to the Water Efficient Landscape Ordinance (WELO): <u>http://planning.smcgov.org/documents/water-efficient-landscape-ordinance-welo</u>.

Building Inspection Section

- 16. A building permit is required.
- 17. A completed Request for Address Assignment Form shall be submitted to the Building Inspection Section (<u>buildingcounter@smcgov.org</u>) a minimum of 2 weeks prior to submittal of a building permit application.
- 18. Prior to the issuance of the building permit, the applicant shall have prepared, by a registered civil engineer, a drainage analysis of the proposed project and submit it to the Drainage Section for review and approval. The drainage analysis shall consist of a written narrative and a plan. The flow of the stormwater onto, over, and off of the property shall be detailed on the plan and shall include adjacent lands as appropriate to clearly depict the pattern of flow. The analysis shall detail the measures necessary to certify adequate drainage. Post-development flows and velocities shall not exceed those that existed in the pre-developed state. Recommended measures shall be designed and included in the improvement plans and submitted to the Drainage Section for review and approval.

County Fire Department

- 19. Fire Department access shall be to within 150 feet of all exterior portions of the facility and all portions of the exterior walls of the first story of the buildings as measured by an approved access route around the exterior of the building or facility. Access shall be a minimum of 20 feet wide, all weather capability, and able to support a fire apparatus weighing 75,000 lbs. Where a fire hydrant is located in the access, a minimum of 26 feet is required for a minimum of 20 feet on each side of the hydrant. This access shall be provided from a publicly maintained road to the property. Grades over 15 percent shall be paved and no grade shall be over 20 percent. When gravel roads are used, it shall be class 2 base or equivalent compacted to 95 percent. Gravel road access shall be certified by an engineer as to the material thickness, compaction, all weather capability, and weight it will support.
- 20. All buildings that have a street address shall have the number of that address on the building, mailbox, or other type of sign at the driveway entrance in such a manner that the number is easily and clearly visible from either direction of travel from the street. New residential buildings shall have internally illuminated address numbers contrasting with the background so as to be seen from the public way fronting the building. Residential address numbers shall be at least six feet above the finished surface of the driveway. An address sign shall be placed at each break of the road where deemed applicable by the San Mateo County Fire Department. Numerals shall be contrasting in color to their background and shall be no less than 4 inches in height, and have a minimum 1/2-inch stroke. Remote signage shall be a 6-inch x 18-inch green reflective metal sign.
- 21. A fire flow of 500 gpm for 2 hours with a 20-psi residual operating pressure must be available as specified by additional project conditions to the project site. The applicant shall provide documentation including hydrant location, main size, and fire flow report at the building permit application stage. Inspection required prior to Fire's final approval of the building permit or before combustibles are brought on site.
- 22. Maintain around and adjacent to such buildings or structures a fuel break/firebreak made by removing and clearing away flammable vegetation for a distance of not less than 30 feet and up to 100 feet around the perimeter of all structures, or to the property line, if the property line is less than 30 feet from any structure.
- 23. All roof assemblies in Very high Fire Hazard Severity Zones shall have a minimum CLASS-A fire resistive rating and be installed in accordance with the manufacturer's specifications and current California Building and Residential Codes.
- 24. Smoke alarms and carbon monoxide detectors shall be installed in accordance with the California Building and Residential Codes. This includes the requirement

for hardwired, interconnected detectors equipped with battery backup and placement in each sleeping room in addition to the corridors and on each level of the residence.

- 25. An approved Automatic Fire Sprinkler System meeting the requirements of NFPA-13D shall be required to be installed for your project. Plans shall be submitted to the San Mateo County Building Inspection Section for review and approval by the authority having jurisdiction.
- 26. A statement that the building will be equipped and protected by automatic fire sprinklers must appear on the title page of the building plans.
- 27. An interior and exterior audible alarm activated by automatic fire sprinkler system water flow shall be required to be installed in all residential systems. All hardware must be included on the submitted sprinkler plans.
- 28. This project is located in a wildland urban interface area. Roofing, attic ventilation, exterior walls, windows, exterior doors, decking, floors, and underfloor protection to meet CRC R327 or CBC Chapter 7A requirements.

Department of Public Works

- 29. Prior to the issuance of the building permit, the applicant shall submit a driveway "Plan and Profile," to the Department of Public Works, showing the driveway access to the parcel (garage slab) complying with County Standards for driveway slopes (not to exceed 20 percent) and to County Standards for driveways (at the property line) being the same elevation as the center of the access roadway. When appropriate, as determined by the Department of Public Works, this plan and profile shall be prepared from elevations and alignment shown on the roadway improvement plans. The driveway plan shall also include and show specific provisions and details for both the existing and the proposed drainage patterns and drainage facilities.
- 30. No proposed construction work within the County right-of-way shall begin until County requirements for the issuance of an encroachment permit, including review of the plans, have been met and an encroachment permit issued. Applicant shall contact a Department of Public Works Inspector 48 hours prior to commencing work in the right-of-way.
- 31. Prior to the issuance of the Building Permit, the applicant will be required to provide payment of "roadway mitigation fees" based on the square footage (assessable space) of the proposed building per Ordinance No. 3277.

Grading Conditions

- 32. No grading shall be allowed during the winter season (October 1 to April 30) to avoid potential soil erosion, unless the applicant applies for an Exception to the Winter Grading Moratorium and the Community Development Director grants the exception. Exceptions will only be granted if the associated building permit is a week or less from being issued, dry weather is forecasted during scheduled grading operations, and the erosion control plan includes adequate winterization measures (amongst other determining factors).
- 33. Add notes with the following minimum dust control measures:
 - a. Water all construction and grading areas at least twice daily.
 - b. Cover all trucks hauling soil, sand, and other loose materials, or require all trucks to maintain at least 2 feet of freeboard.
 - c. Pave apply water two times daily or apply (non-toxic) soil on all unpaved access roads, parking areas, and staging areas at the project site.
 - d. Sweep streets daily (with water sweepers) if visible soil material is carried onto adjacent public streets.
 - e. Enclose, cover, water twice daily, or apply (non-toxic) soil binders to exposed stockpiles (dirt, sand, etc.).
- 34. Prior to issuance of the grading permit "hard card," the property owner shall submit a schedule of all grading operations to the Current Planning Section, subject to review and approval by the Current Planning Section. Along with the "hard card" application, the applicant shall submit a letter to the Current Planning Section, at least 2 weeks prior to commencement of grading, stating the date when grading operations will begin, anticipated end date of grading operations, including dates of revegetation, and haul route. If the schedule of grading operations calls for the grading to be completed in one dry season, then the winterization plan shall be considered a contingent plan to be implemented if work falls behind schedule.
- 35. It shall be the responsibility of the engineer of record to regularly inspect the erosion control measures for the duration of all grading remediation activities, especially after major storm events, and determine that they are functioning as designed and that proper maintenance is being performed. Deficiencies shall be immediately corrected, as determined by and implemented under the observation of the engineer of record.

36. For the final approval of the grading permit, the property owner shall ensure the performance of the following activities within thirty (30) days of the completion of grading at the project site: (a) the engineer shall submit written certification that all grading has been completed in conformance with the approved plans, conditions of approval/mitigation measures, and the Grading Regulations, to the Department of Public Works and the Planning and Building Department's Geotechnical Engineer; and (b) the geotechnical consultant shall observe and approve all applicable work during construction and sign Section II of the Geotechnical Consultant Approval form, for submittal to the Planning and Building Department's Geotechnical Engineer and the Current Planning Section.

Redwood City Water

37. An upgrade to the 5/8-inch water main may be required to achieve mandated water flow levels for fire suppression.

Emerald Lake Heights Sewer Maintenance District (Sewer District)

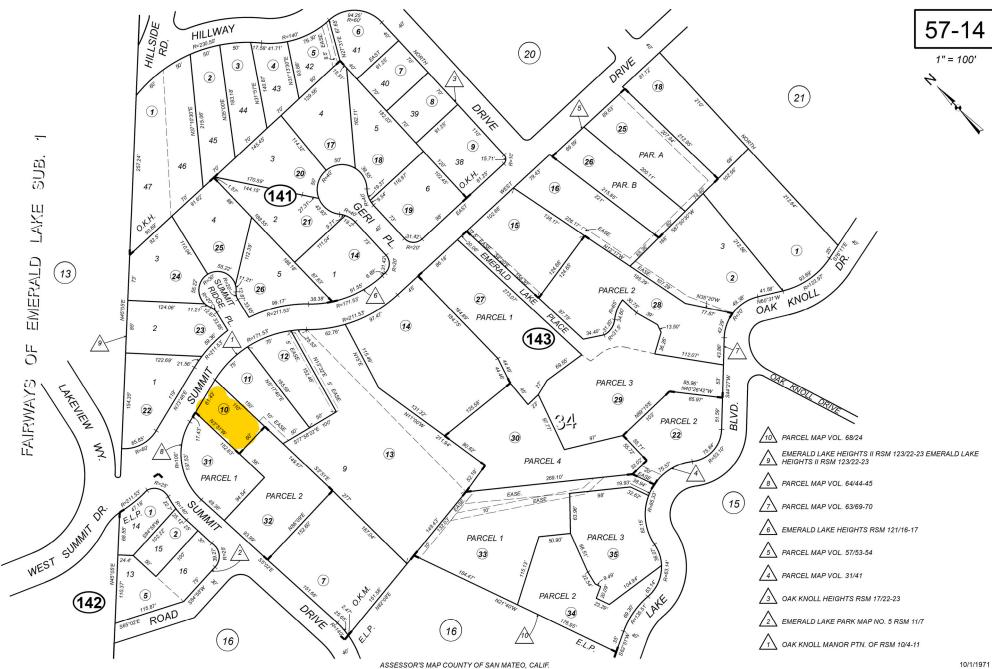
- 38. The applicant shall submit building plans to the Sewer District for review when the building permit application is submitted to County of San Mateo Building Inspection Section. The plans shall indicate the location of the existing and proposed sewer laterals to the Sewer District main. The County Sanitary Sewer and Streetlight Requirements Checklist can be found on our website at http://publicworks.smcgov.org/sewer-services. All appropriate information and notes shall be included on the plans.
- 39. A Sewer Inspection Permit must be obtained to cap the existing sewer lateral prior to demolition of the existing building. Sewer Inspection Permit may be obtained from the Sewer District office at 555 County Center, 5th Floor, Redwood City.
- 40. The applicant shall pay a plan review fee in the amount of \$300. Payment shall be made to the County of San Mateo.

EDA:cmc - EDAGG0028_WCU.DOCX

ATTACHMENT B

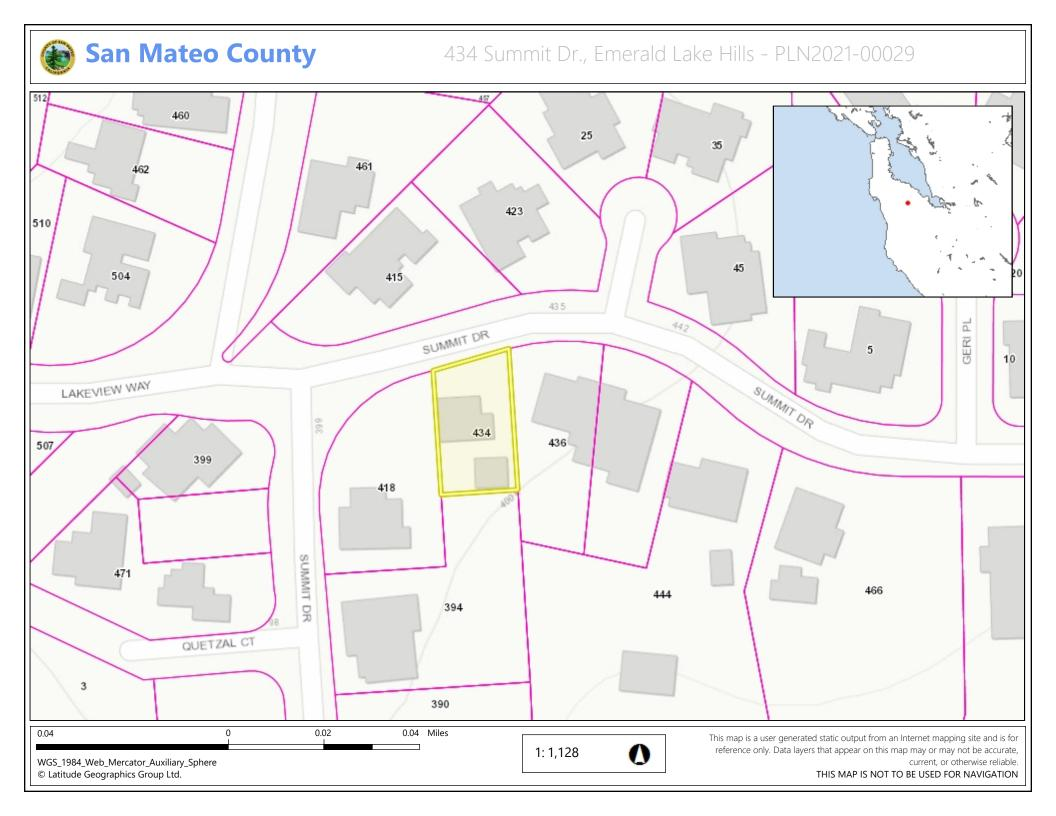


COUNTY OF SAN MATEO - PLANNING AND BUILDING DEPARTMENT



G.L.

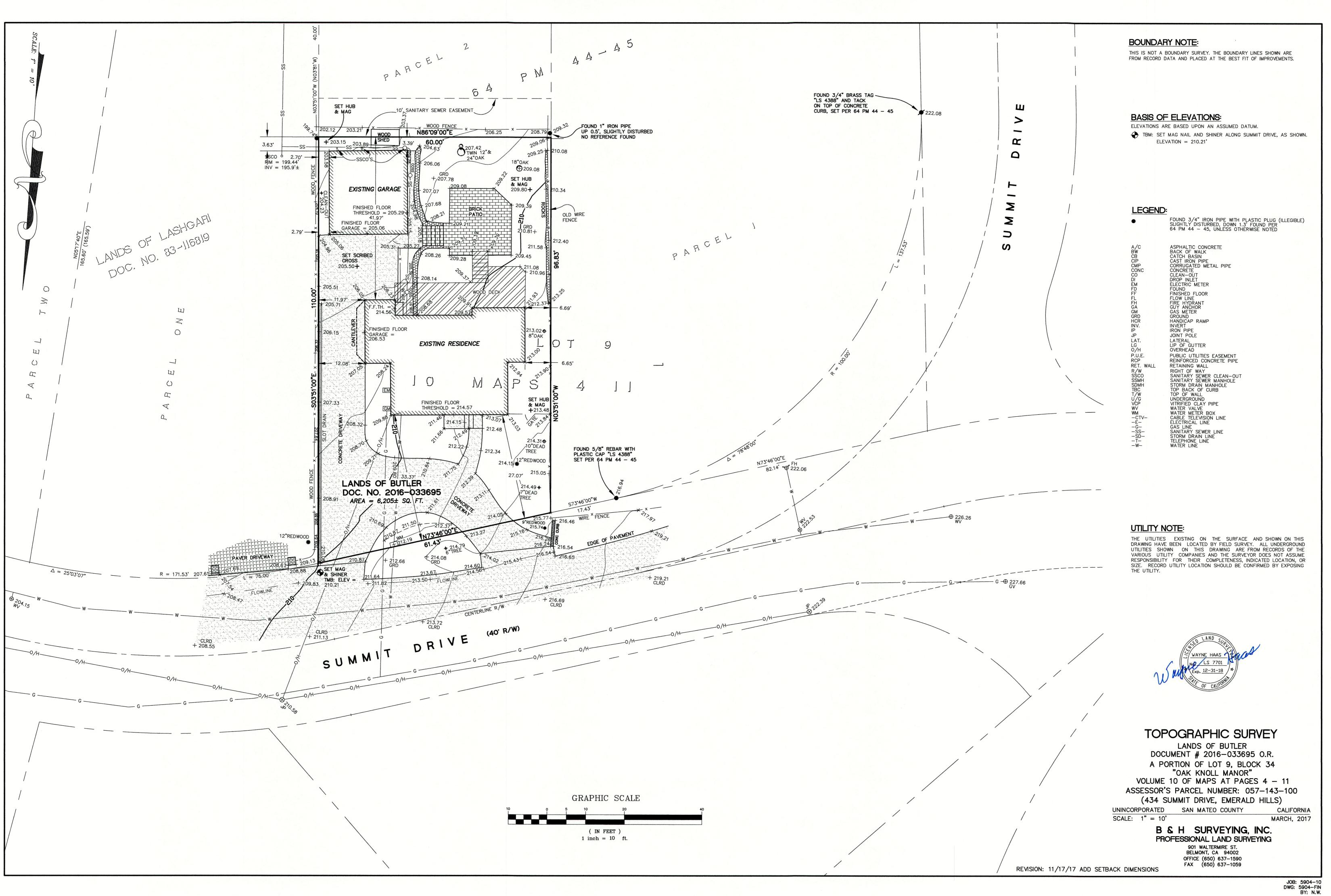
10/1/1971

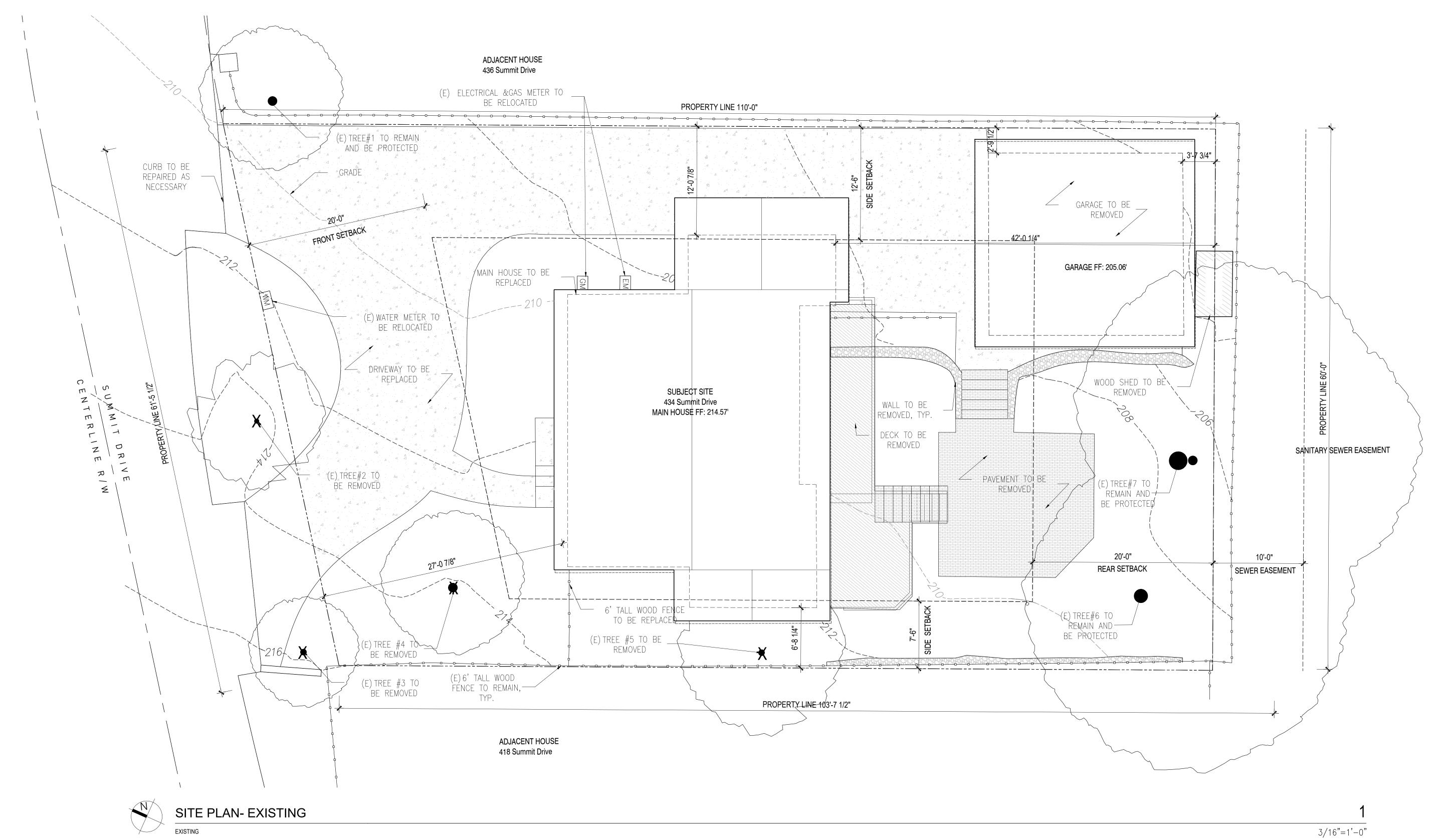


ATTACHMENT C



COUNTY OF SAN MATEO - PLANNING AND BUILDING DEPARTMENT







1. SEE L400 FOR TREE INVENTORY 2. SEE A001 FOR PARCEL INFORMATION



SAW

MASSCHELEIN RESIDENCE

434 SUMMIT DRIVE EMERALD HILLS, CA 94062

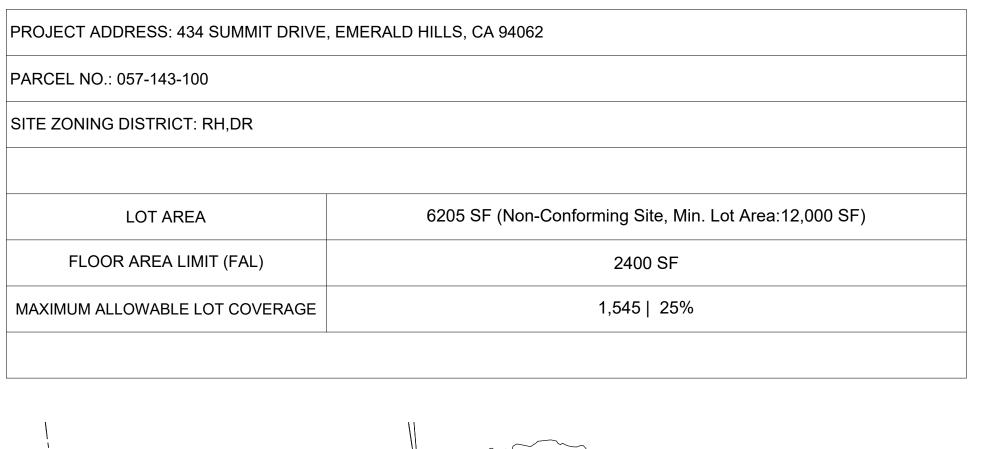
PLANNING PERMIT SET

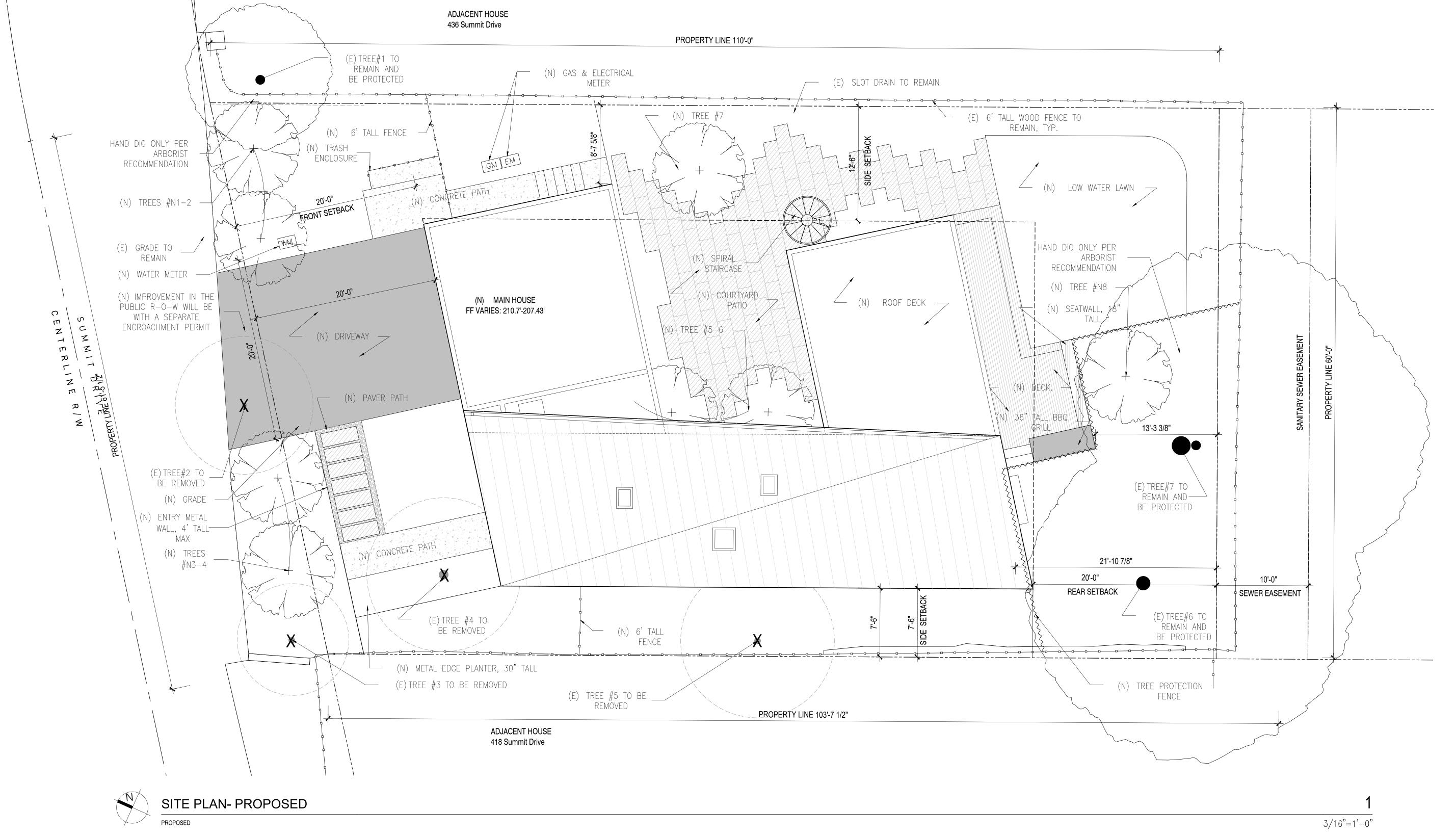
SITE PLAN - EXISTING

Date: Drawn By: Checked By:

November 15, 2021 SL DS







PROJECT DATA				
	EXISTING (SQ FT)	PROPOSED (SQ FT)		
SQFT OF STRUCTURES	980 SF (Main House) +427.5 SF (Garage) = 1407.5 SF	2, 643.5 SF (Previously Permitted For 2700 SF)		
FLOOR AREA RATIO (FAR)	22.8%	42.6%		
LOT COVERAGE	1247 SF (Main House) +561 SF (Garage) = 1808 SF 29.3%	1,733 SF (Main house) 27.92%		
LANDSCAPING AREA	665 SF- REHABILITATE	1730 SF - NEW		
TREE PROTECTION FENCE	~~~~~~~~~~~~~~~~~~~~~~~~~~~~~~~~~~~~~~~			



- 1. SEE L400 FOR TREE INVENTORY.
- 2. SEE L100 FOR LANDSCAPE MATERIALS.
- 3. SEE CIVIL DWG FOR GRADING AND DRAINAGE PLAN.
- 4. SEE ARBORIST REPORT AND CIVIL SHEET C-3.2 FOR TREE PROTECTION DETAILS.

SAW

MASSCHELEIN RESIDENCE

434 SUMMIT DRIVE EMERALD HILLS, CA 94062

PLANNING PERMIT SET

SITE PLAN - PROPOSED

Date: Drawn By: Checked By:


November 15, 2021 SL DS

A001 Scale: 3/16" = 1'-0"

ATTACHMENT D



COUNTY OF SAN MATEO - PLANNING AND BUILDING DEPARTMENT



VACINITY MAP

PLAN

CONTACT INFORMATIO

OWNER:

ALEXANDER B LEE-RODGERS & KATE MASSCHELEIN 434 Summit Drive, Emerald Hills, CA 94062 908.328.1488 / 650.313.3873 kmassch8@its.jnj.com bl307z@gmail.com

CIVIL ENGINEER:

SURVEYOR:

B & H SURVEYING, INC. 901 WALTERMIRE ST. BELMONT, CA 94002 650.637.1590

STRUCTURAL ENGINEER:

NOTES:

1
128"=1'-0"

ARCHITECT:
DAN SPIEGEL
SAW // SPIEGEL AIHARA WORKSHOP
2325 3rd Street, Suite 216
San Francisco, CA 94107
650.200.3723
dspiegel@s-a-works.com
LANDSCAPE ARCHITECT:
MEGUMI AIHARA
SAW // SPIEGEL AIHARA WORKSHOP
2325 3rd Street, Suite 216
San Francisco, CA 94107
415.545.8577
megumi@s-a-works.com
GEOTECHNICAL ENGINEER:
GEOFORENSICS INC.
561-D Pilgrim Drive, Foster City, CA 94404
650.349.3369
dan.geoforensics@yahoo.com
GENERAL CONTRACTOR:

MASSCHELEIN RESIDENCE 434 SUMMIT DRIVE, EMERALD HILLS, CA 94062 APN 057-143-100 RH & DR PERMIT

DRAWING LIST			
Dwg #	Drawing Name	Scale	
G100	COVER SHEET	NTS	
G101	NOTES	NTS	
G102	NOTES	NTS	
AX001	SITE PLAN - EXISTING	3/16" = 1'-0"	
A001	SITE PLAN - PROPOSED	3/16" = 1'-0"	
AX100	PLANS - EXISTING - FIRST FLOOR	1/4" = 1'-0"	
AX101	PLANS - EXISTING - ROOF PLAN	1/4" = 1'-0"	
A100	PLANS - PROPOSED - FIRST FLOOR	1/4" = 1'-0"	
A101	PLANS - PROPOSED - SECOND FLOOR	1/4" = 1'-0"	
A102	PLANS - PROPOSED - ROOF PLAN	1/4" = 1'-0"	
A110	PLANS - DIAGRAMS - FIRST FLOOR PLAN - EXISTING	1/4" = 1'-0"	
A111	PLANS - DIAGRAMS - FIRST FLOOR PLAN - PROPOSED	1/4" = 1'-0"	
A200	ELEVATIONS - PROPOSED	1/4" = 1'-0"	
A201	ELEVATIONS - PROPOSED	1/4" = 1'-0"	
A300	SECTIONS - PROPOSED	1/4" = 1'-0"	
L100	LANDSCAPE PLAN - PROPOSED	3/16" = 1'-0"	
L101	IMPERVIOUS AREA CALCULATIONS	3/16" = 1'-0"	
L400	PLANTING PLAN - PROPOSED	3/16" = 1'-0"	
LL100	LIGHTING PLAN - PROPOSED	3/16" = 1'-0"	
5904-FIN	TOPOGRAPHIC SURVEY	1" = 10'	
C-0		AS SHOWN	
C-1	NOTES SHEET	NTS	
C-2	GRADING AND UTILITY PLAN	1" = 10'	
C-3	EROSION AND SEDIMENT CONTROL PLAN	AS SHOWN	
C-3.1	BEST MANAGEMENT PRACTICES	NTS	
C-3.2	TREE PROTECTION PLAN	1" = 10'	
C-4		AS SHOWN	
C-4.1	DETAIL SHEET	AS SHOWN	

SAW

www.s-a-works.com ////



SITE DATA:		
a) PROPERTY ADDRESS:	434 SUMN EMERALD	
b) APN:	057-143-10	00
c) BUILDING TYPE:	2 STORY	SINGI
d) ZONING:	RH, DR	
e) OCCUPANCY:	R-3	
f) HEIGHT LIMIT:	28′	
g) LEGISLATIVE SETBACKS:	N/A	
h) STORIES:	2	
i) BASEMENT:	0	
j) TYPE OF CONSTRUCTION:	V-B	
k) LOT AREA:	6,757.3 SF	- (NO
I) PROJECT DATA:		
EXISTING FLOOR AREA: 1ST: GARAGE (DETACHED): TOTAL: PROPOSED FLOOR AREA: 1ST/GROUND:	985 427.5 1,412.5 1,730	SF SF
2ND FLOOR: TOTAL:	910.5 2,640.5	SF

SCOPE OF WORK

THE PROPOSED PROJECT INCLUDES A NEW 2688 SF RESIDENCE LOCATED TOWARDS THE NORTH WEST SIDE OF THE LOT. THE PROPOSED LOCATION ENCROACHES 5' ON THE FRONT SETBACK TO GIVE MORE SPACE FOR THE EXISTING OAK TREES IN THE REAR YARD AND TO PROVIDE MORE NATURAL LANDSCAPE THROUGHOUT THE SITE. THE PROJECT ALSO INCLUDES NEW LANDSCAPING CONSISTING OF A NEW COURTYARD SPACE, AN ORCHARD, AND A NEW LAWN.

CODES:

ALL WORK SHALL COMPLY WITH ALL APPLICABLE LOCAL AND STATE CODES INCLUDING, BUT NOT LIMITED TO:

- 1. 2019 CALIFORNIA BUILDING CODE VOLUMES 1 & 2 2. 2019 CALIFORNIA RESIDENTIAL CODE
- 3. 2019 CALIFORNIA GREEN BUILDING STANDARDS CODE (CALGREEN)
- 4. 2019 CALIFORNIA MECHANICAL CODE
- 5. 2019 CALIFORNIA ELECTRICAL CODE
- 6. 2019 CALIFORNIA PLUMBING CODE
- 7. 2019 CALIFORNIA ENERGY CODE 8. 2019 CALIFORNIA FIRE CODE
- 9. CURRENT SAN MATEO COUNTY MUNICIPAL CODE

434 SUMM EMERALD	IIT DRIVE, HILLS, CA 94062
057-143-10	0
2 STORY S	SINGLE FAMILY RESIDENCE
RH, DR	
R-3	
28′	
N/A	
2	
0	
V-B	
6,757.3 SF	(NON-CONFORMING)
0.05	SF
985 427.5	SF
1,412.5	SF

MASSCHELEIN RESIDENCE

434 SUMMIT DRIVE EMERALD HILLS, CA 94062

PLANNING PERMIT SET

COVER SHEET


November 2, 2021 Date: Drawn By: Checked By:


G100

Scale:

JF DS

NTS





PROJECT DATA				
	EXISTING (SQ FT)	PROPOSED (SQ FT)		
SQFT OF STRUCTURES	980 SF (Main House) +427.5 SF (Garage) = 1407.5 SF	2, 643.5 SF (Previously Permitted For 2700 SF)		
FLOOR AREA RATIO (FAR)	22.8%	42.6%		
LOT COVERAGE	1247 SF (Main House) +561 SF (Garage) = 1808 SF 29.3%	1,733 SF (Main house) 27.92%		
LANDSCAPING AREA	665 SF- REHABILITATE	1730 SF - NEW		
TREE PROTECTION FENCE	~~~~~~~~~~~~~~~~~~~~~~~~~~~~~~~~~~~~~~~			



- 1. SEE L400 FOR TREE INVENTORY.
- 2. SEE L100 FOR LANDSCAPE MATERIALS.
- 3. SEE CIVIL DWG FOR GRADING AND DRAINAGE PLAN.
- 4. SEE ARBORIST REPORT AND CIVIL SHEET C-3.2 FOR TREE PROTECTION DETAILS.

SAW

MASSCHELEIN RESIDENCE

434 SUMMIT DRIVE EMERALD HILLS, CA 94062

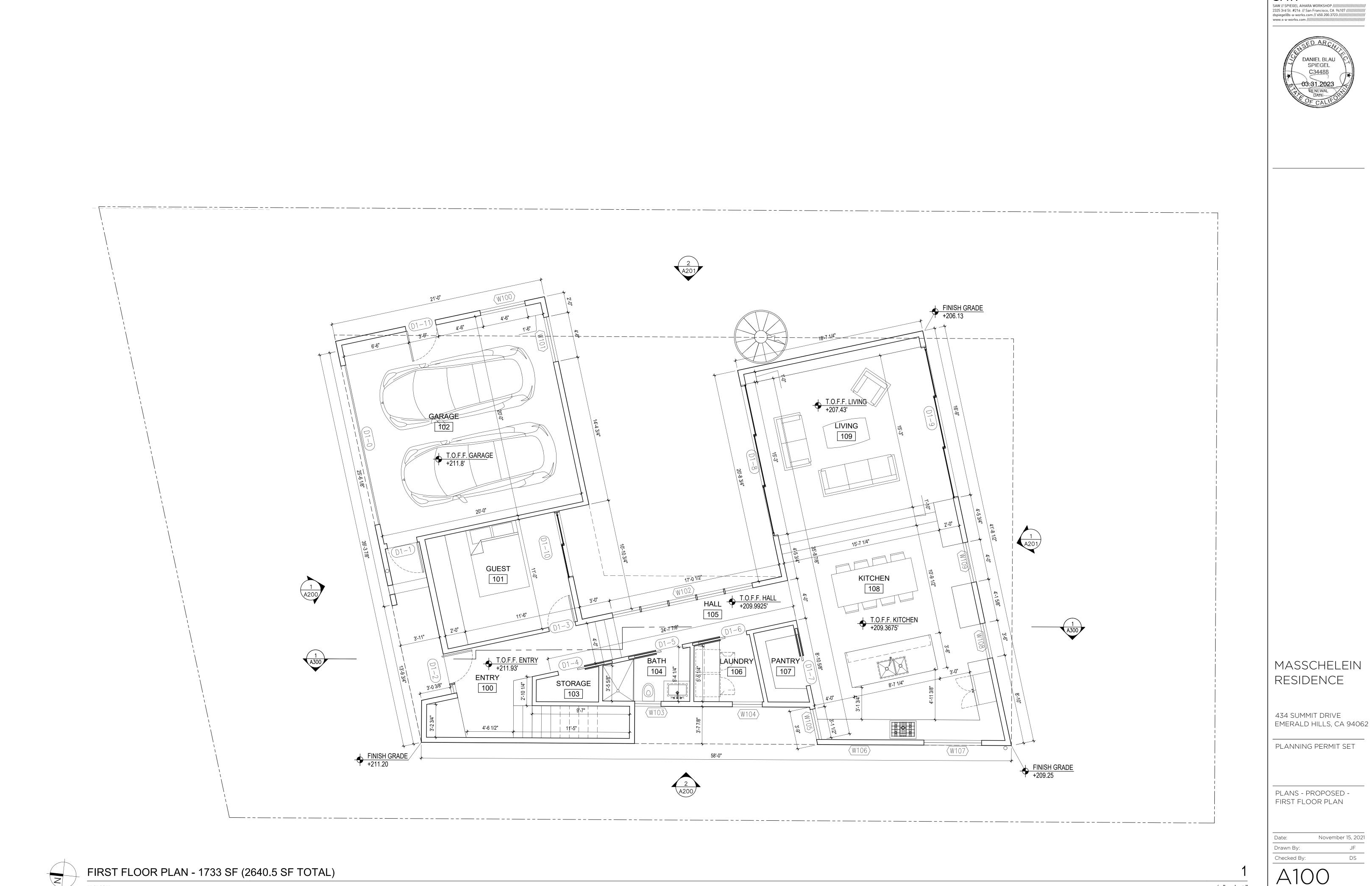
PLANNING PERMIT SET

SITE PLAN - PROPOSED

Date: Drawn By: Checked By:

November 15, 2021 SL DS

A001 Scale: 3/16" = 1'-0"

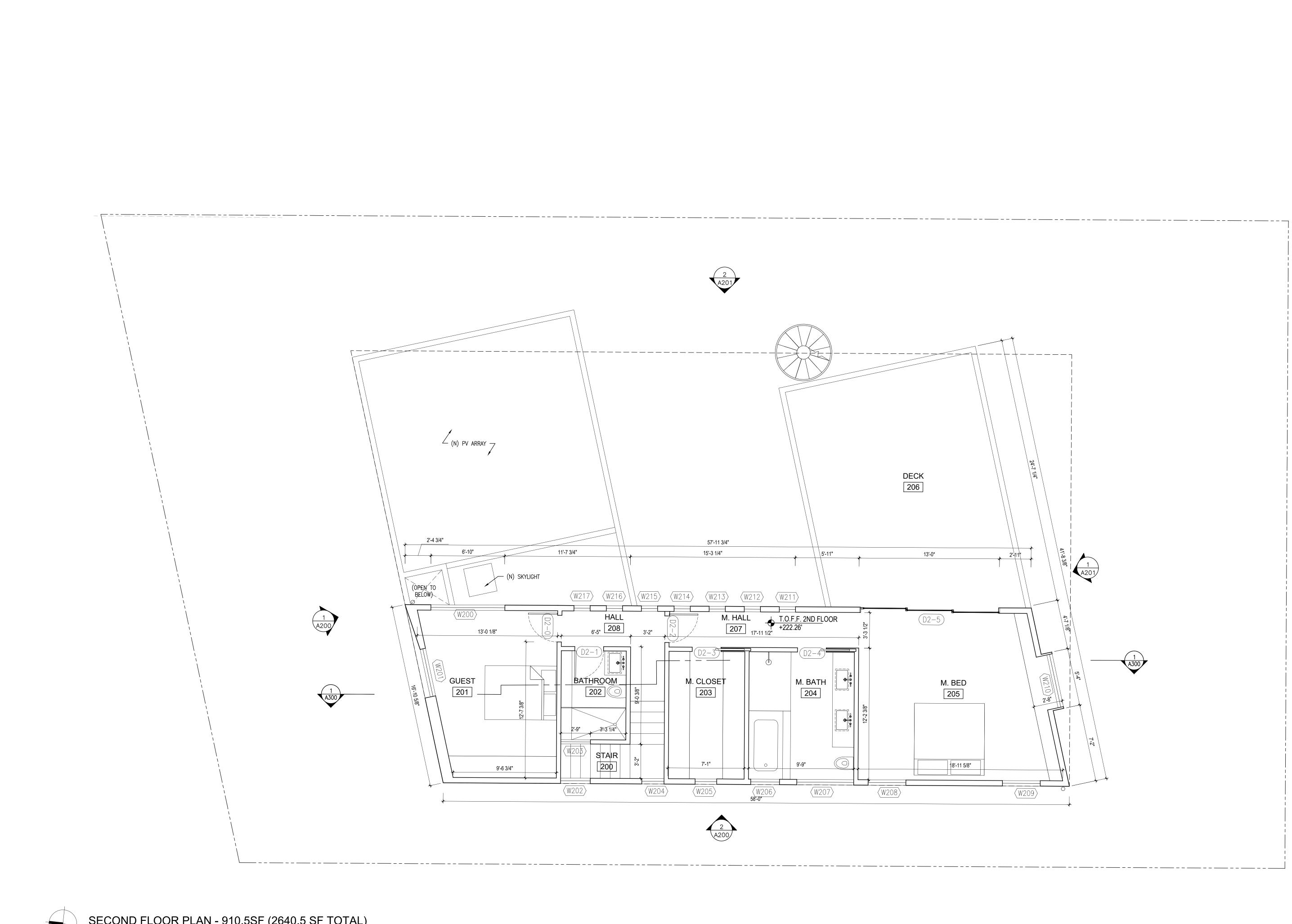





SAW

Scale:

1/4" = 1'-0"







434 SUMMIT DRIVE EMERALD HILLS, CA 94062

PLANNING PERMIT SET

PLANS - PROPOSED -SECOND FLOOR PLAN

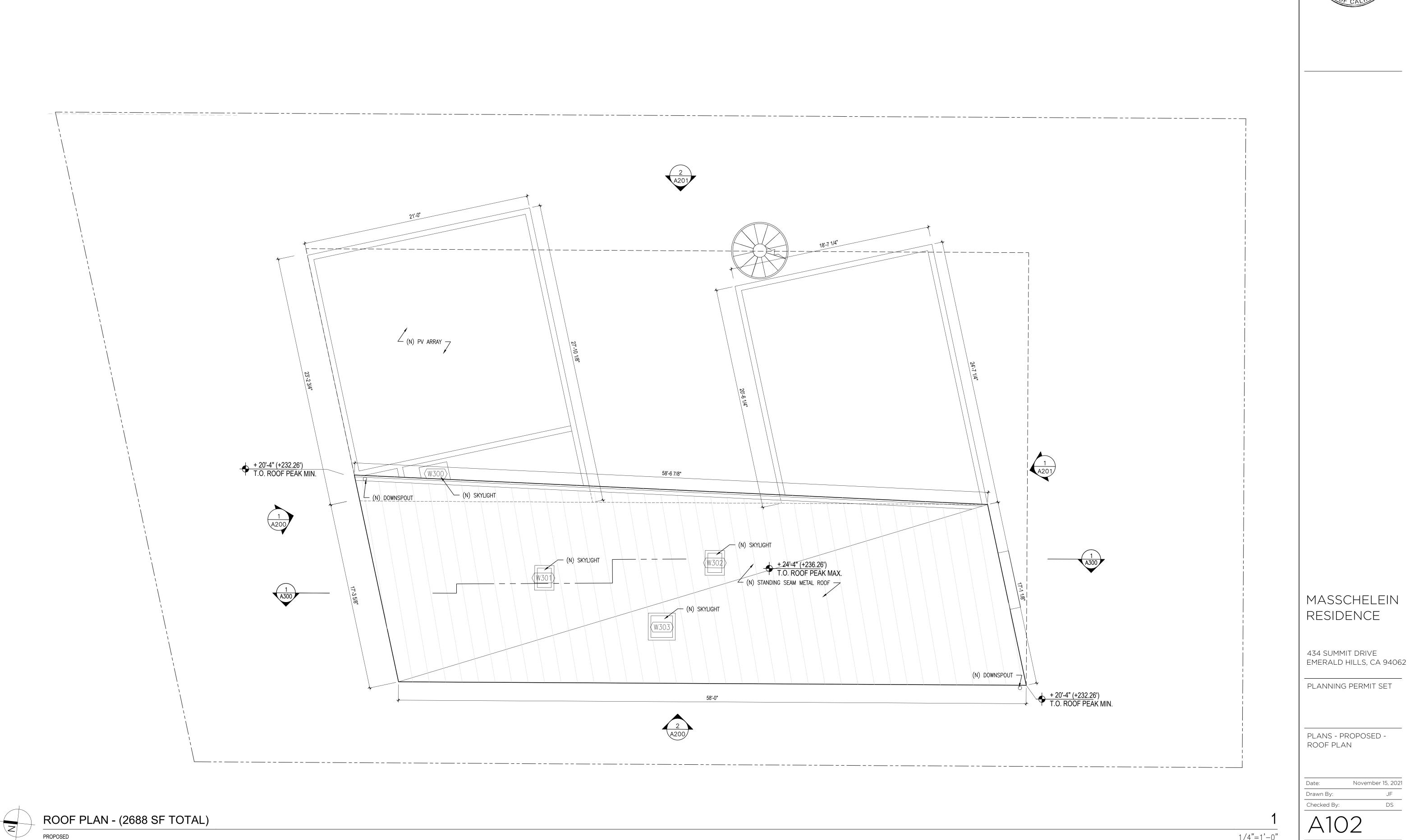
Date: Drawn By: Checked By:

November 15, 2021 JF DS

A101 Scale:

1/4"=1'-0"

1/4" = 1'-0"





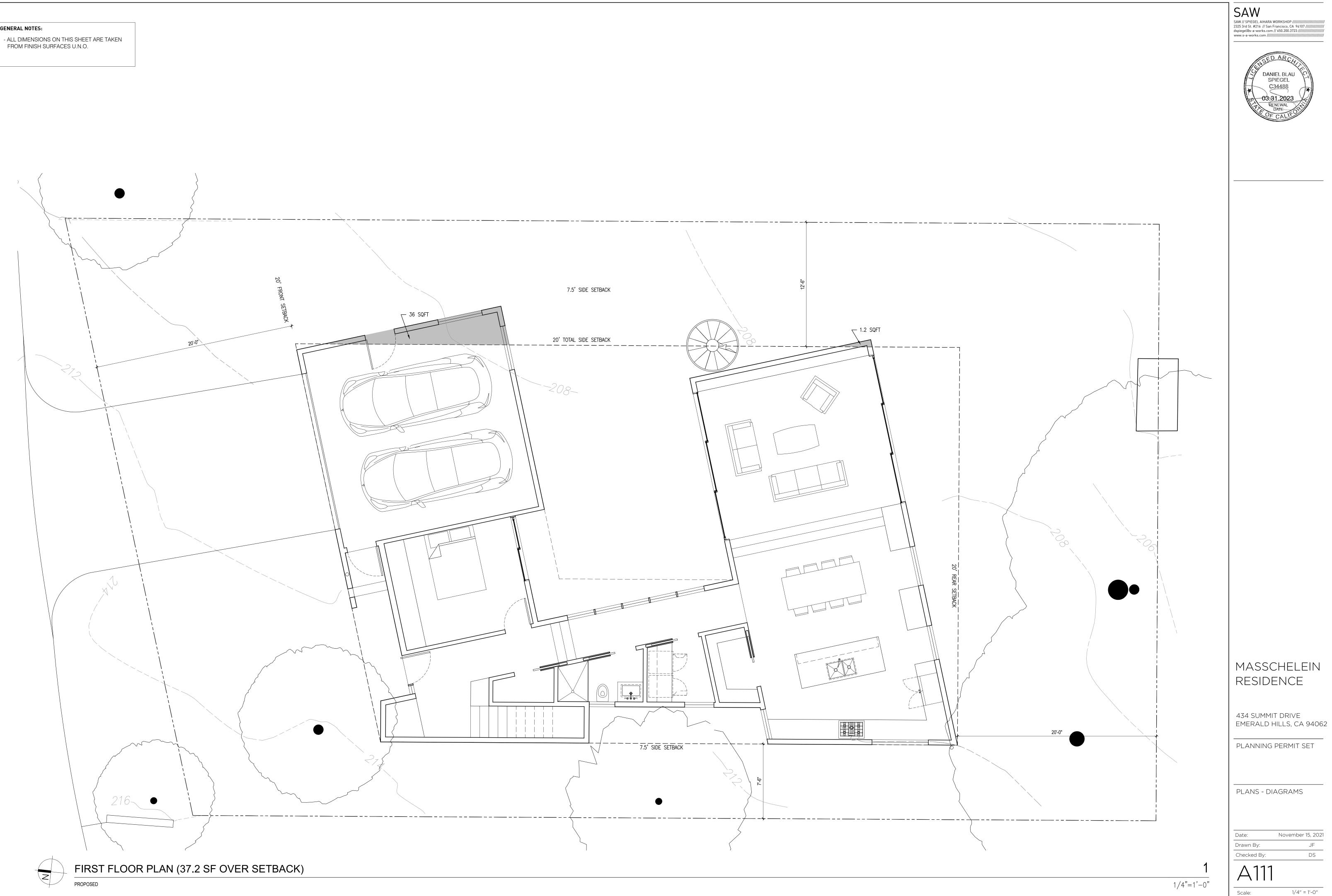
Scale:

SAW

DANIEL BLAU SPIEGEL 3448

1/4" = 1'-0"

GENERAL NOTES:



+ 24'-4" (+236.26') T.O. ROOF PEAK MAX.	
 + 10'-4" (+222.26') T.O.F.F SECOND FLOOR + 9'-4" B.O. FIRST FLOOR CEILING + 8'-0" T.O. FIRST FLOOR WINDOWS & DOORS 	
 	NATURAL GRADE (DASHED)
 0'-0" (+211.93') T.O. FIRST FLOOR ENTRY - 1'-3 1/2" (+211.8') T.O.F.F GARAGE - 2'-7" (+209.3675') T.O.F.F FIRST FLOOR 	
PROPOSED	

- + 24'-4" (+236.26') T.O. ROOF PEAK MAX.
- + 20'-4" (+232.26') T.O. ROOF PEAK MIN. + 19'-4" B.O. CEILING (MIN.)

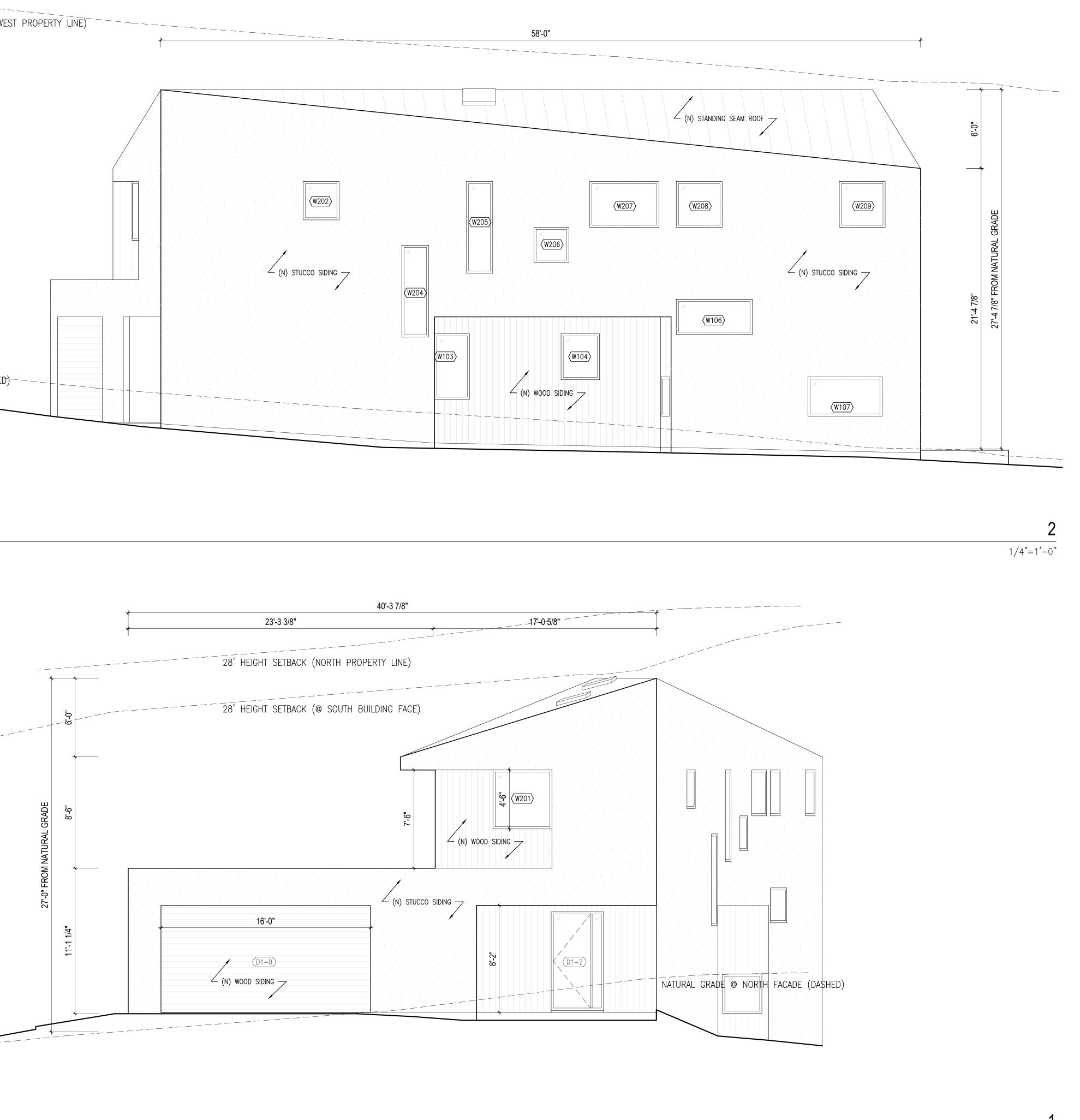
+ 10'-4" (+222.26') T.O.F.F SECOND FLOOR

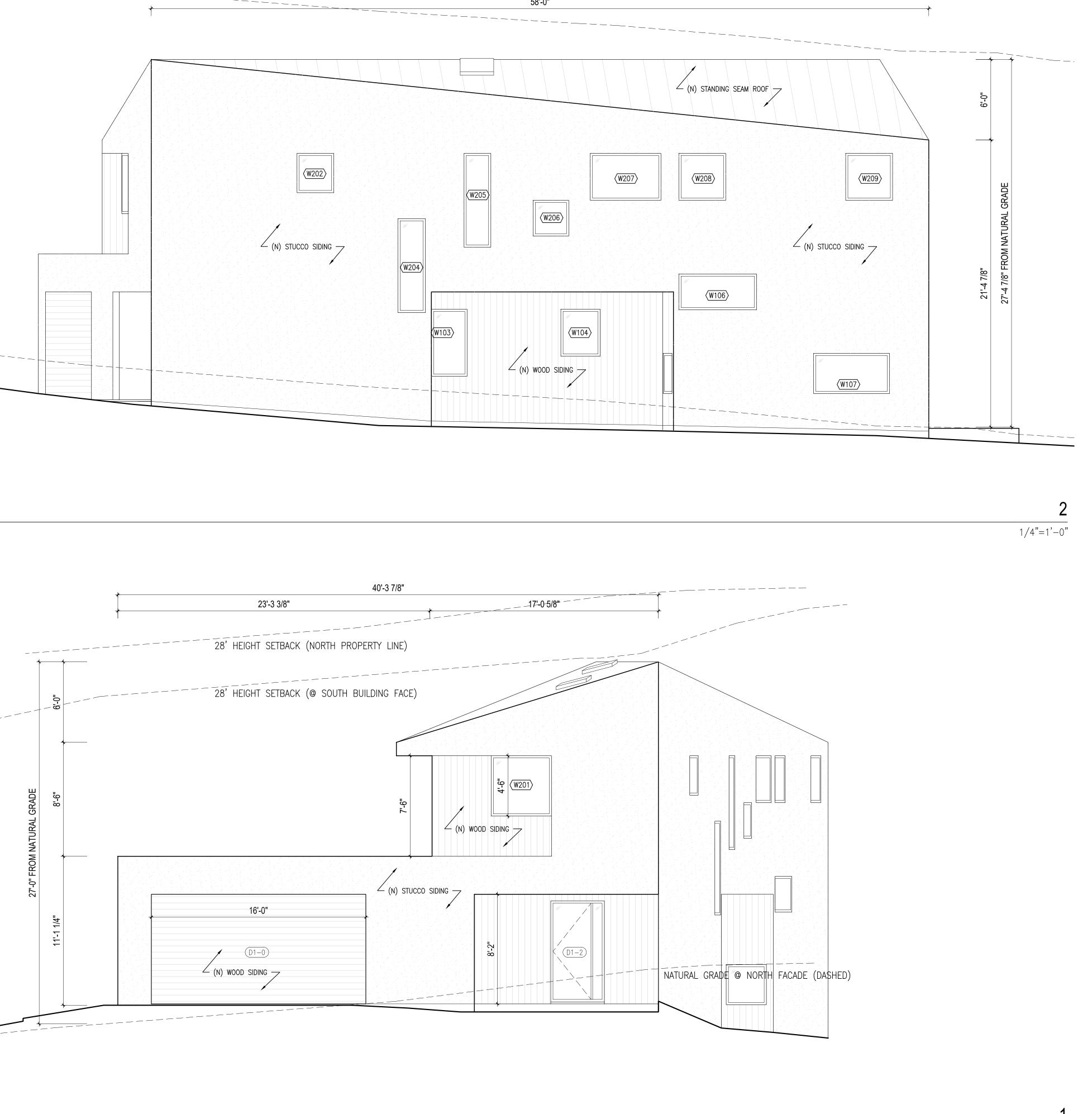
+ 9'-4" B.O. FIRST FLOOR CEILING + 8'-0" T.O. FIRST FLOOR WINDOWS & DOORS


	0'-0" (+211.93')	
Ψ	T.O. FIRST FLOOR ENTRY	
	- 1'-3 1/2" (+211.8')	
Ψ	T.O.F.F GARAGE	
	- 2'-7" (+209.3675')	
Ψ	T.O.F.F FIRST FLOOR	
	- 4'-6 1/4" (+207.43')	
Ŧ	T.O.F.F FIRST FLOOR LIVING	

• - 5'-1 3/4" (+206.78') T.O.F.F EXTERIOR DECK

NORTH ELEVATION PROPOSED







SAW

MASSCHELEIN RESIDENCE

434 SUMMIT DRIVE EMERALD HILLS, CA 94062

PLANNING PERMIT SET

ELEVATIONS - PROPOSED

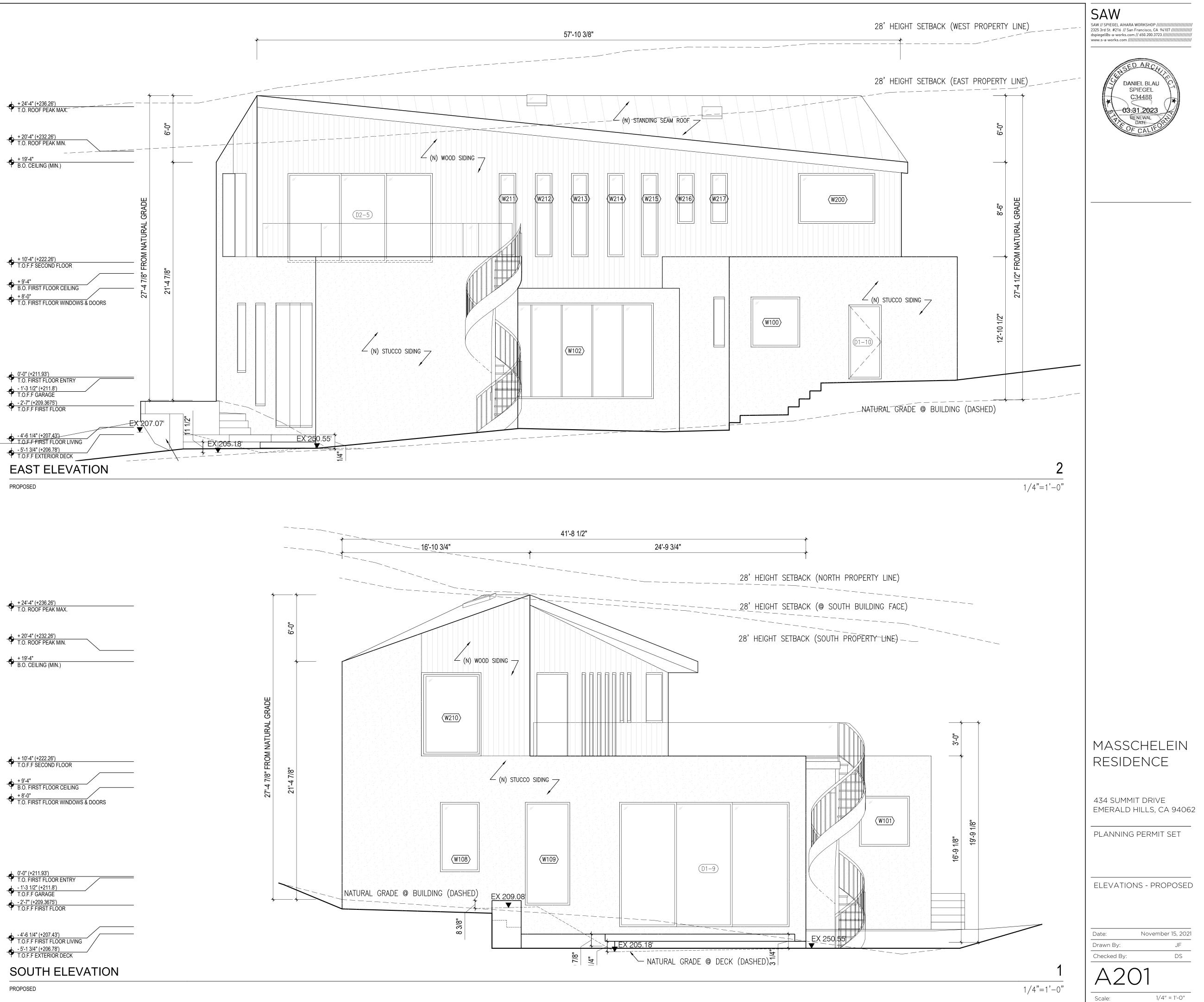
Date: Drawn By: Checked By:

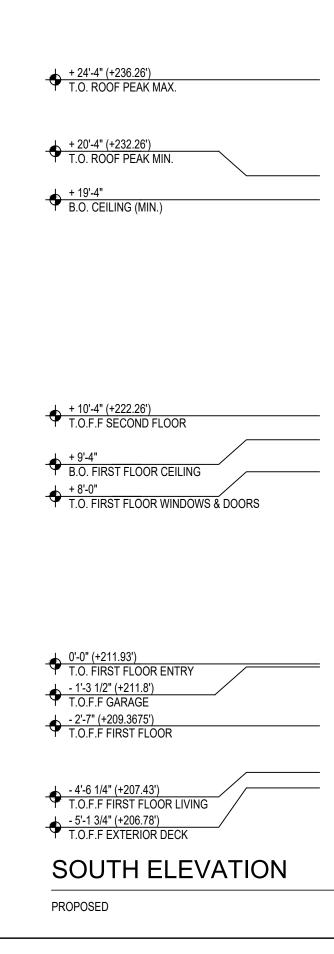
November 15, 2021 JF DS

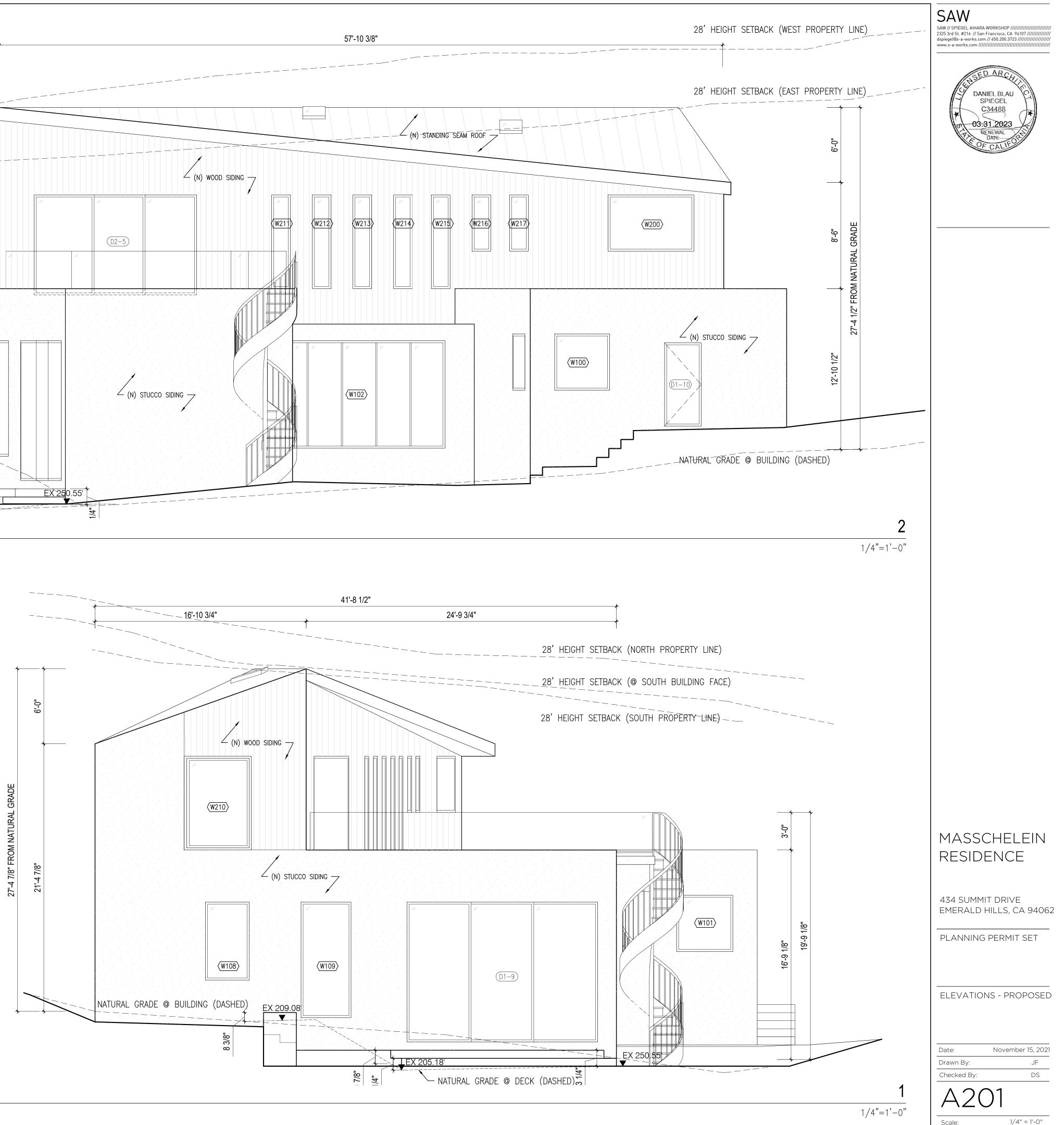


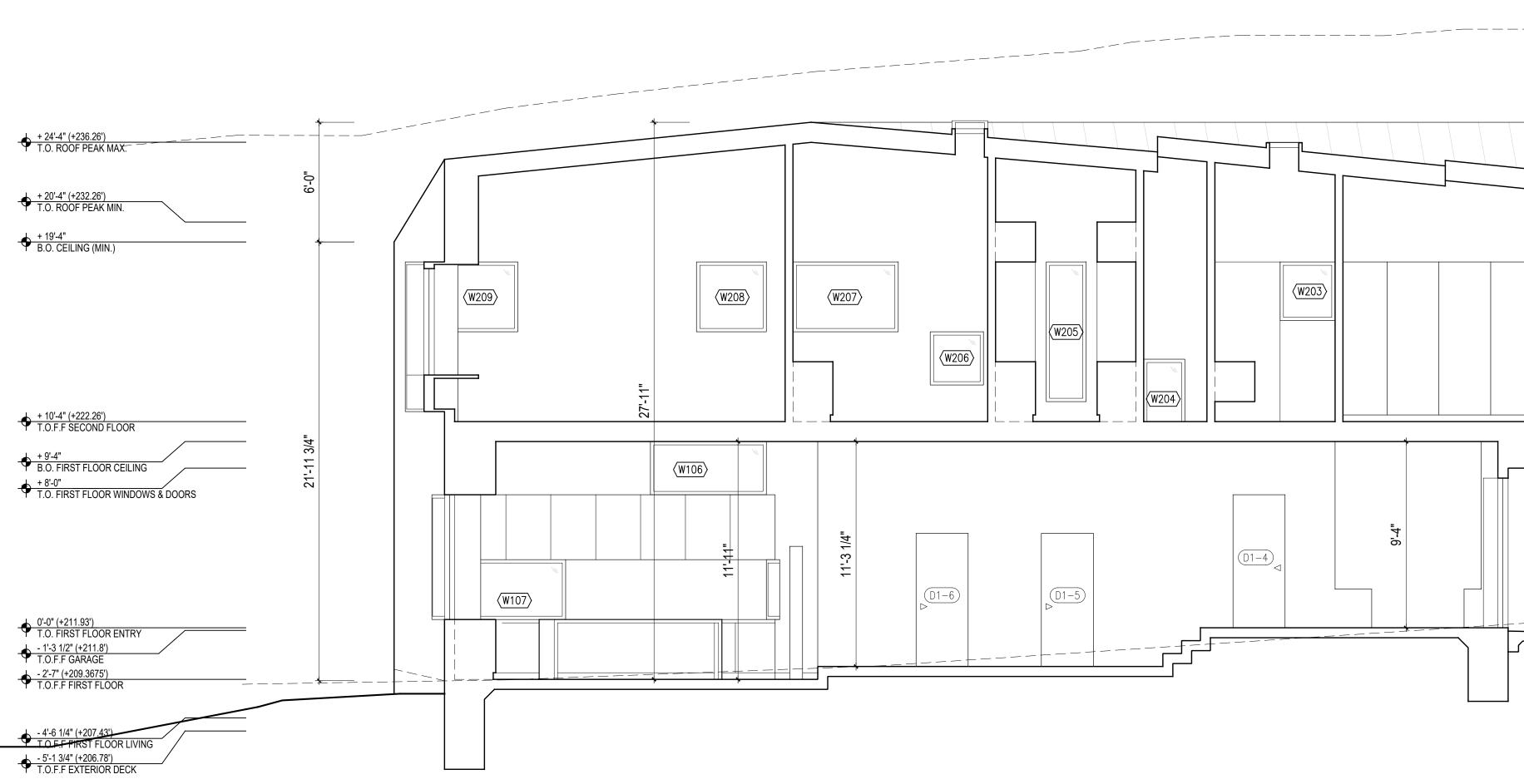
1/4"=1'-0"

1/4" = 1'-0"









LONG SECTION PROPOSED

		SAW // SPIEGEL AIHARA WORKSHOP ////////////////////////////////////
		www.s-a-works.com ////////////////////////////////////
	28' HEIGHT SETBACK (WEST-PROPERTY LINE)	
-0-		MASSCHELEIN RESIDENCE
	NATURAL GRADE (DASHED)	434 SUMMIT DRIVE EMERALD HILLS, CA 94062 PLANNING PERMIT SET
		SECTIONS - PROPOSED
	1	Date: November 2, 2021 Drawn By: JF Checked By: DS A300

1/4"=1'-0"

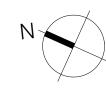
1/4" = 1'-0"

Scale:

MATERIALS LEGEND

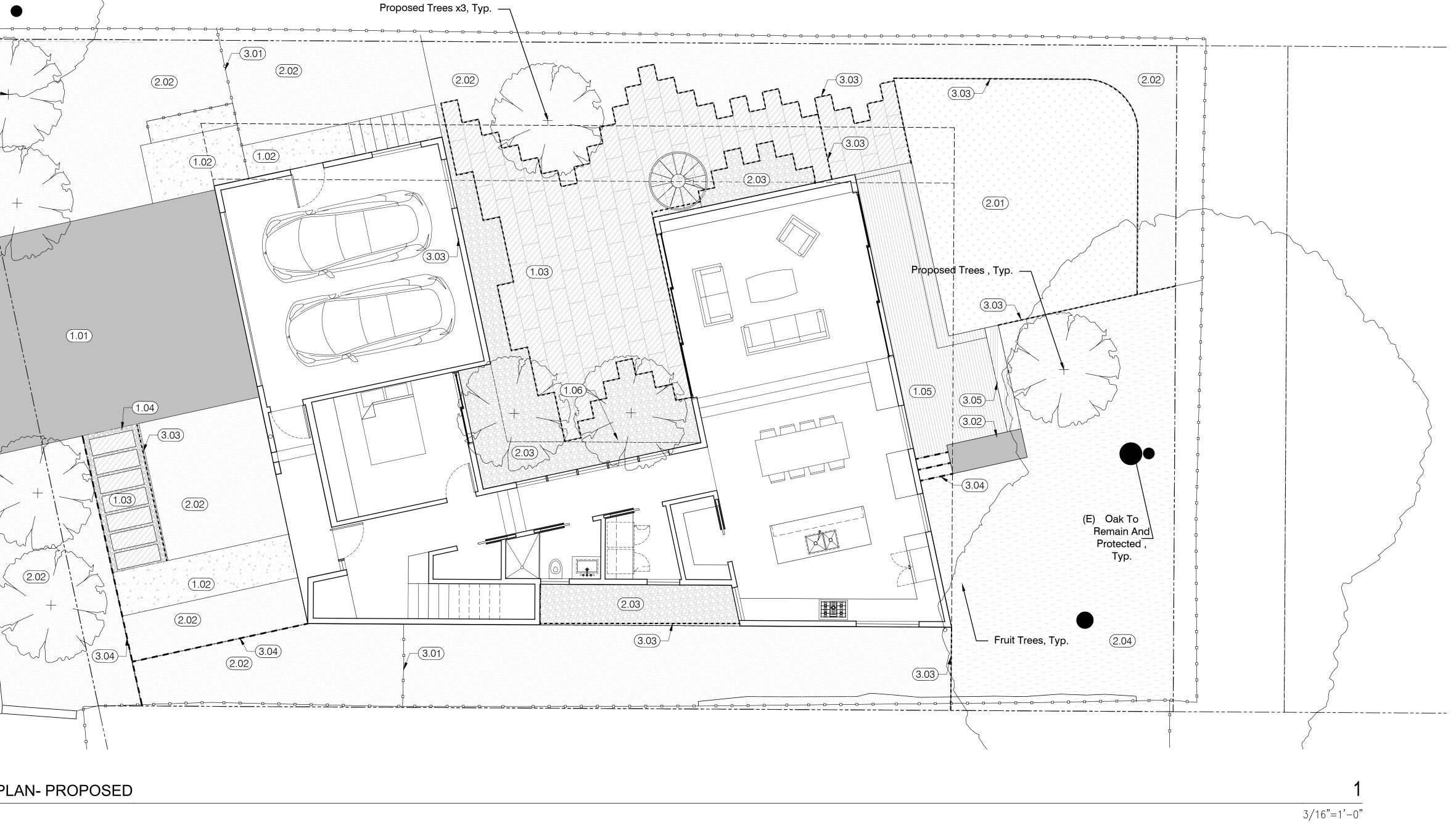
1.00	PAVEMENTS			2.00 F	ERVIO	US SURFACE		
NO.	SYMB. ITEM	DESCRIPTION	AREA /SF	2.01		LAWN	Delta Bluegrass No Mow Sod For Front lawn; Low Water Lawn For Rear Lawn	415
IMPER	/IOUS PAVEMENT			2.02		PLANTING BED	See L400 For Water Budget Calculation	1691
1.01	CONCRETE DRIVEWA	New Driveway	468	2.03		GRAVEL MULCH	1" Decorative Gravel Over Planting Soil	296
	CAST IN PLACE	CIP Concrete with Integral Color, TBD. Sand Finish or Acid		2.04		MULCH	3" Mulch Over Existing Grade	680
(1.02)	CAST IN PLACE CIP Concrete with Integral Color, TBD. Sand Finish of Acid Finish		179	TOTAL PERVIOUS AREAS				
(1.03)	PRECAST CONCRET		547	3.00	WALLS	S, STRUCTURES, MISC		
1.00	PAVER	Color TBD. Light Sandblast Finish	547	NO.	SYMB.	ITEM	DESCRIPTION	AREA
(1.04)	GRAVEL PAVEMENT	1" Decorative Gravel Over 3" Compacted Base Rock.	23	3.01	0 0	WOOD FENCE	6' Tall New Entry Wood Fence, color& finish TBD	-
1.04				3.02		BBQ COUNTER WITH GAS GRILL	30" Wide X36" Tall BBQ Counter with Outdoor Gas Grill	-
1.05	WOOD DECK	Moso Bamboo X-treme® Decking	167	3.03		LANDSCAPE EDGE	3/16" x 4" Duraedge or Similar, Black Powdercoat Finish, Typ.	-
1.06	NEW BLDG	New building roof line, see arch dwg for details.	1921	3.04		COR-TEN STEEL WALL	 ³/₁₆ Duraedge or Similar Cor-ten Steel Plate, Height varies, 36" max height, Spot Weld at Corners, Typ. 	-
TOTAL	IMPERVIOUS SURFACES		3305	3.05		SEATWALL	18" Tall X12" Wide Reinforced CIP Concrete Seatwall	

-(3.01) (2.02) (2.02) Proposed Trees x4, Typ. y - y - y (1.02) (1.02) 0 Ш \subset Z 3 Ч Е 1.01 R -R -(1.04) -Ź -(3.03) (2.02) (2.02) (1.02) (2.02) (2.02) (3.04) (3.04)-




LANDSCAPE PLAN- PROPOSED

PROPOSED



NOTES:

- 1. SEE A001 FOR PROPOSED UTILITY LOCATIONS
- 2. SEE L101 FOR IMPERVIOUS AREA AND REHABILITATE LANDSCAPE AREA DIAGRAM.
- 3. SEE CIVIL DWG C-2 FOR GRADING AND DRAINAGE PLAN.
- 4. 3" OF MULCH APPLIED ON ALL EXPOSED PLANTING
- SURFACES. 5. SEE C-0 FOR CUT&FILL CALCULATIONS.
- 6. I HAVE COMPLIED WITH THE CRITERIA OF THE WATER EFFICIENCY LANDSCAPE ORDINANCE AND APPLIED THEM ACCORDINGLY FOR THE EFFICIENT USE OF WATER IN THE LANDSCAPE AND IRRIGATION DESIGN PLAN.



SAW

MASSCHELEIN RESIDENCE

434 SUMMIT DRIVE EMERALD HILLS, CA 94062

PLANNING PERMIT SET

LANDSCAPE PLAN -PROPOSED

November 2, 2021 Date: Drawn By: SL Checked By: MA L100

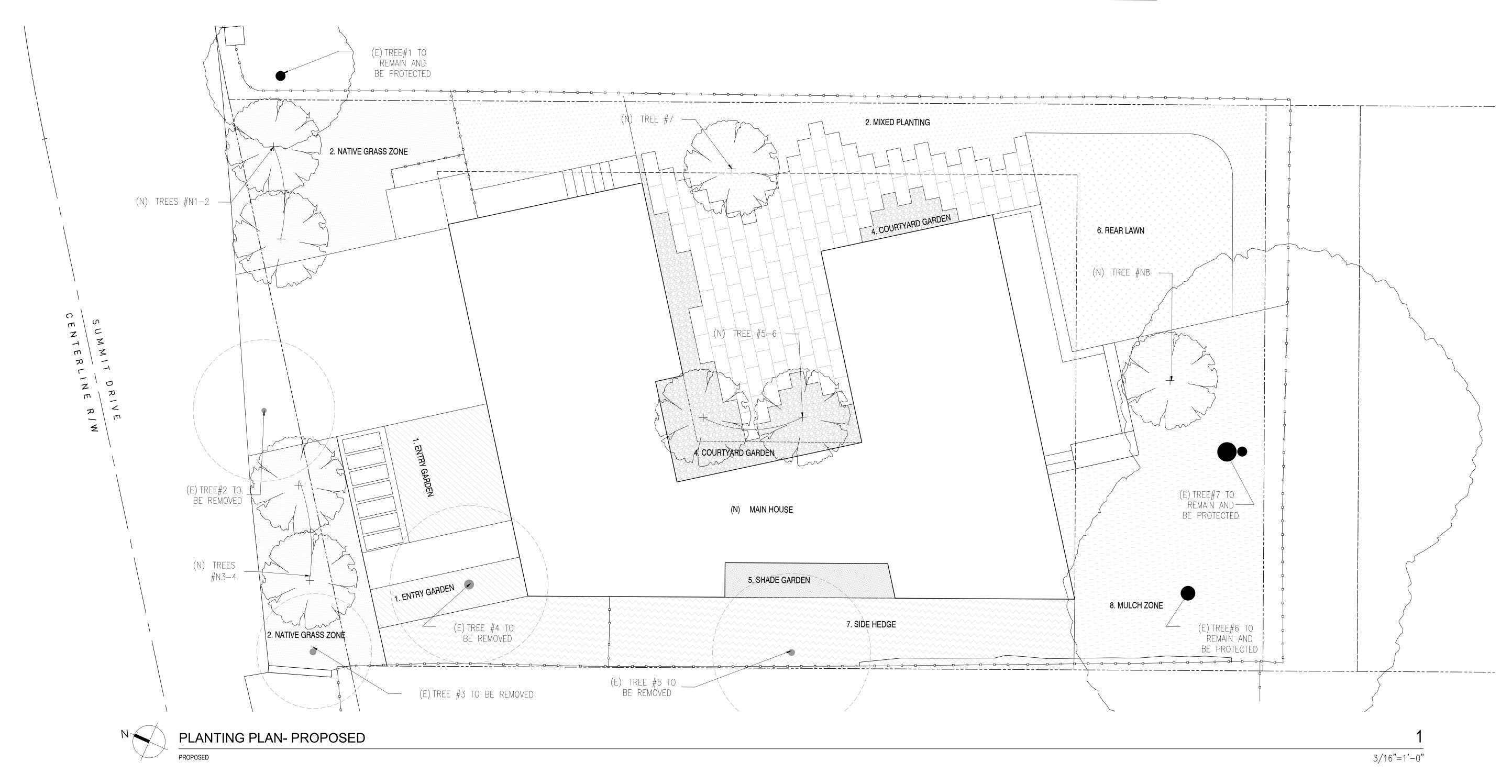
Scale:

3/16" = 1'-0"

TREE INVENTORY

PROPOSED/REPLACEMENT TREES

SYMBOL	NO.	СОММС	ON NAME	S	CIENTIFIC NAME		PLANTING SIZE	MAT	URE SIZE		
N1-4			Olive Tree		Olea Europae	ea			all and 15'-20' wide		
< × Y	N5-7	Ма	k japanese aple	Acer p	almatum 'San	igo Kaku'			all and 15'-20' wide		
and s	N8 Chinese Dogwood Cornus Kousa						36" box		all and 10-15 wide		
EXISTING TR	EES										
NO.	СОММ	ON NAME	SCIENTIFI	C NAME	SIZE	Significant	NOTE		NOTE R		ARBORIST REPORT TREE NO.
1	Coast	Redwood	Sequoia ser	npervirens	15.9" DHB	Y	Existing tree to remain a be protected		1		
2	Scar	let Oak	Quercus C	Coccinea	8.0" DHB	Y	Existing tree to be removed		2		
3	Coast	Redwood	Sequoia sen	npervirens	11.0" DHB	Y	Existing tree to be removed		3		
4	Coast	Redwood	Sequoia sen	npervirens	17.0" DHB	Y	Existing tree to be removed		4		
5	Coast	Live Oak	Quercus a	agrifolia	10.0" DHB	Y	Existing tree to be removed		5		
6	Coast	Live Oak	Quercus a	agrifolia	21.0" DHB	Y	Existing tree to remain and be protected		6		
7	Coast	Live Oak	Quercus a	agrifolia	28.4" DHB	Y	Existing tree to ren be protecte	8			



PROPOSED PLANTING ZONES

KEY	AREA	DESCRIPTION	AREA /SF	WATER REQUIREMENT	NOTES
	1. ENTRY GARDEN	Mixed Native Grasses and Shrubs	208	LOW	3' Thick Lyngso Premium Arbor Mulch
	2. NATIVE GRASSES	Native Grasses	504	LOW	3' Thick Lyngso Premium Arbor Mulch
	3. MIXED PLANTING	Mixed Shrubs and Tall Privacy Hedge	564	MEDIUM	3' Thick Lyngso Premium Arbor Mulch
	4. COURTYARD GARDEN	Mixed Shrubs and Grasses	231	MEDIUM	3' Thick Lyngso Premium Arbor Mulch
	5. SHADE GARDEN	Ferns	65	MEDIUM	3' Thick Lyngso Premium Arbor Mulch in Metal Planter
	6. REAR LAWN	Low Water Lawn	524	HIGH	Low Water Lawn
	7. SIDE HEDGE	Bamboo Privacy Screening	523	LOW	3' Thick Lyngso Premium Arbor Mulch in Metal Planter
	8. MULCH	Existing planting to remain	759	N/A	3' Thick Lyngso Premium Arbor Mulch

NOTES:

1. Total Landscape Area is 2395 SF = (New landscape:665 SF + rehabilitated landscape:1730 SF). See L101 For diagram of new and rehabilitated landscape areass.

2. A minimum 3-inch layer of mulch shall be applied on all exposed soil surfaces of planting areas except turf areas, creeping or rooting groundcovers, or direct seeding applications where mulch is contraindicated.

- 3. Turf shall not exceed 25% of the landscape area in residential areas.
- 4. No turf permitted in non-residential areas.
- 5. Turf not permitted on slopes greater than 25%.
- 6. "Turf is prohibited in parkways less than 10 feet wide.





MASSCHELEIN RESIDENCE

434 SUMMIT DRIVE EMERALD HILLS, CA 94062

PLANNING PERMIT SET

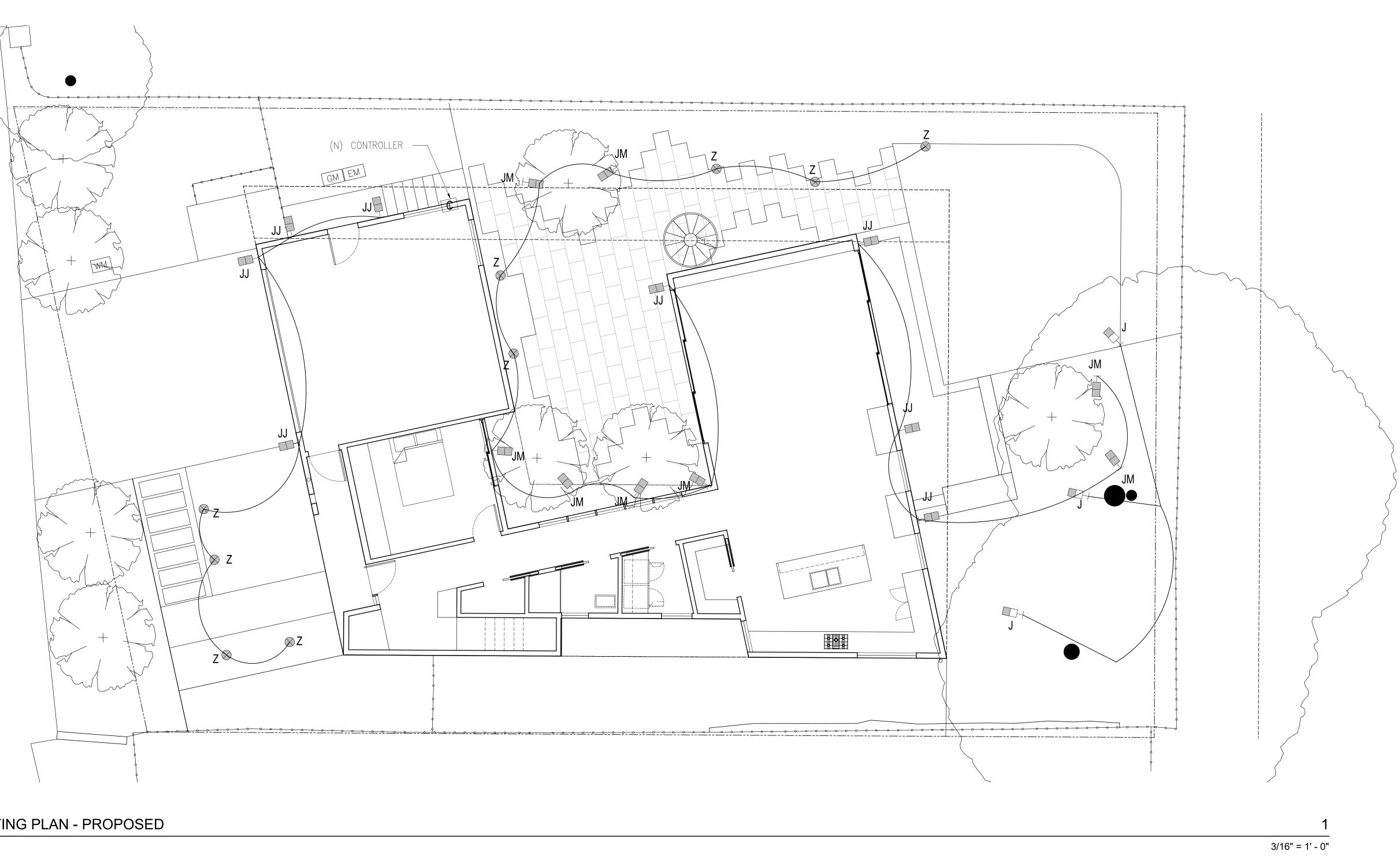
PLANTING PLAN -PROPOSED

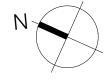
November 2, 2021 Date: Drawn By: Checked By: L400

SL MA

Scale:

3/16" = 1'-0"





LIGHTING PLAN - PROPOSED

PROPOSED

PROPOSED LIGHTING SCHEDULE

SYM	KEY	DESCRIPTION	MANUFACTURER	MODEL	SPEC	LAMP	WATT / VOLT	QTY	NOTES
∐_J	J	TREE DOWN LIGHT	FX LUminaire	DE LED Down Light	LIGHT: DE - ZD - 6LED - FB(Black)	LED	10-15 VOLT	3	Tree Mount Hardware necessary - use long stainless steel screws or a Tree Strap Mount, contractor's option.
JJ	JJ	DOWN LIGHT	FX LUminaire	JB LED Down Light	LIGHT: JB - ZD - FB (Black)	LED	10-15 VOLT	8	
JM	JM	UP LIGHT -MINI	FX LUminaire	QZ LED Up Light	LIGHT: QZ - ZD - 1LED - FB (Black)	LED	10-15 VOLT	8	
⊗ Z	Z	PATH LIGHT	WAC Lighting	Balance Path Light	LIGHT: 6061-27BZ (Bronze)	LED	10-15 VOLT	9	

SYMB OL	KEY	DESCRIPTION	MANUFACTURER	MODEL	SPEC	LAMP	WATT / VOLT	QTY	
С	С	CONTROLLER	FX LUminaire	Luxor	LUX - 300 - SS (Stainless steel)			1	FX LUminaire controller





434 SUMMIT DRIVE EMERALD HILLS, CA 94062

PLANNING PERMIT SET

PROPOSED LIGHTING PLAN

Date: Novenil@2:2021021 Drawn By: SL Checked By: MA $|\bigcirc$ 3/16" = 1' - 0"

Scale:

ATTACHMENT E



COUNTY OF SAN MATEO - PLANNING AND BUILDING DEPARTMENT

COLOR/MATERIAL BOARDS BUILDING





Smooth Stucco Finish, Light Grey

1X6 Western Red Cedar Siding, Natural Stain

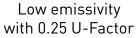


Standing Seam Metal Roof, Grey, Low Reflectivity RAILING

WINDOW




Aluminum - Bronze Annodized





Glass Railing

SITE COLOR (LANDSCAPE)



Asphalt Driveway



Stepstone Paver Porcelain w/Slag (1413) Light Sandblast



Composite Decking: Moso X-treme Bamboo Decking, WUI Certified



Gravel

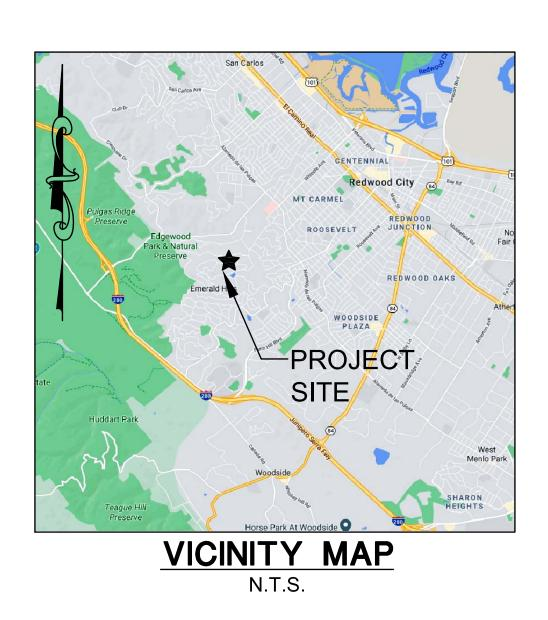


Corten steel retaining wall

ATTACHMENT F



COUNTY OF SAN MATEO - PLANNING AND BUILDING DEPARTMENT



ABBRE

AB AC AD ATD BFF CB CL CS CIP CONC DD DDCV DG DIP DS DWY (E) ELEC ΕM FC FDC FF FG FL FΜ FS FP FW GB GM GR GV ΗW INV ID (N) ΡIV POC RIM S SAP SBD SBDCO SD SDCO SGR SICB SLP SPP SS SSCO SSP ΤW TYP VD

W WM

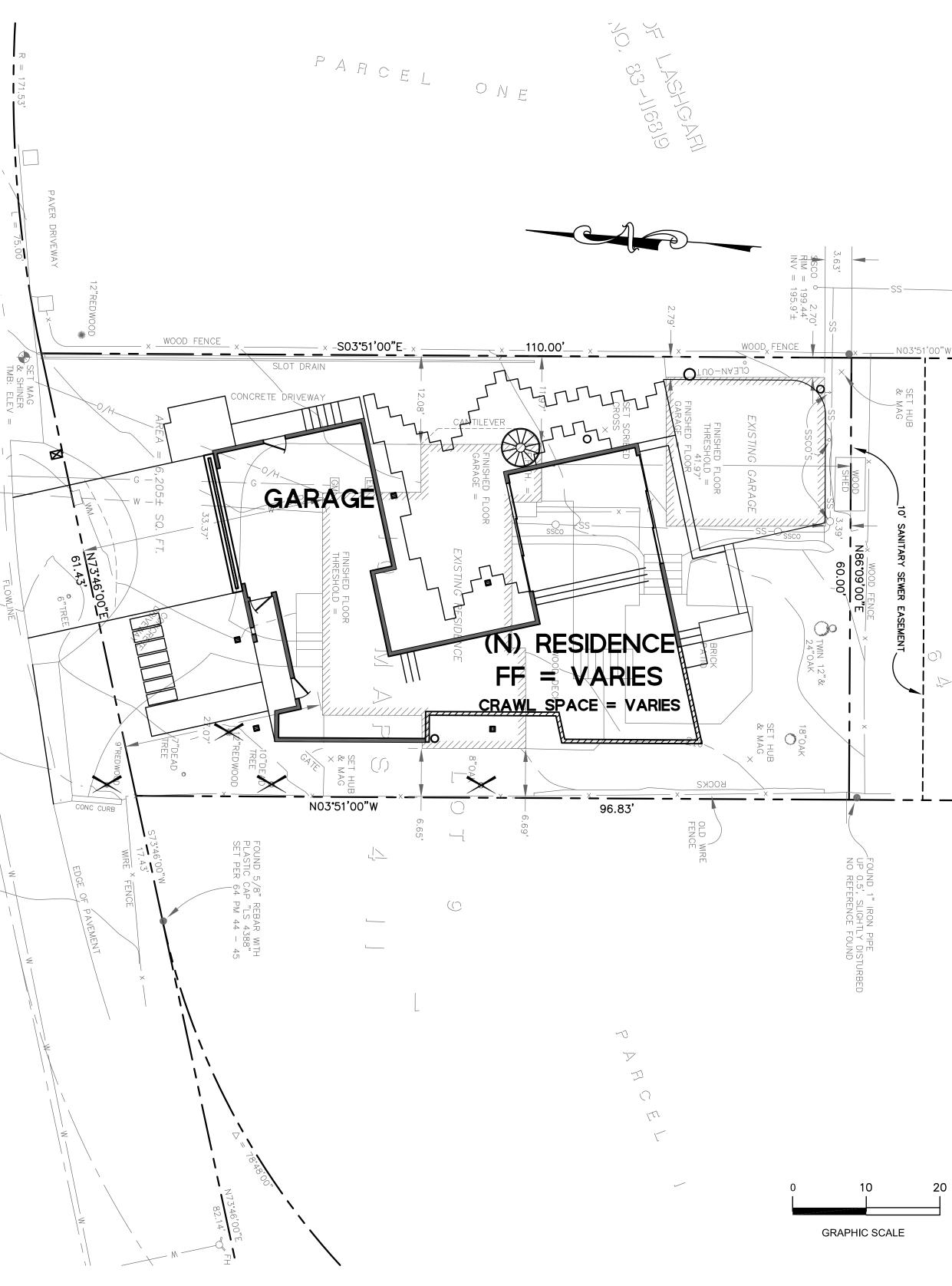
<u>EVIATIONS</u>
AGGREGATE BASE ASPHALT CONCRETE AREA DRAIN ATRIUM DRAIN BACK FLOW PREVENTION DEVICE BOTTOM OF WALL ELEVATION CATCH BASIN CENTER LINE CRAWL SPACE ELEVATION CAST IRON PIPE CONCRETE DECK DRAIN DOUBLE DETECTOR CHECK VALVE DECOMPOSED GRANITE DUCTILE IRON PIPE ROOF DOWN SPOUT DRIVEWAY EXISTING ELECTRICAL ELECTRICAL METER EDGE OF PAVEMENT FACE OF CURB ELEVATION FIRE DEPARTMENT CONNECTION FINISHED FLOOR ELEVATION FINISHED FLOOR ELEVATION FINISHED FLOOR ELEVATION FINISHED GROUND ELEVATION FINISHED BURFACE ELEVATION FINISHED BURFACE ELEVATION FINISHED BURFACE ELEVATION FINISHED BURFACE ELEVATION FINISHED BURFACE ELEVATION FINISHED PAVEMENT ELEVATION FIRE WATER LINE GRATE ELEVATION GATE VALVE HIGH POINT HEATED WATER LINE PIPE INVERT ELEVATION JOINT TRENCH JOINT POLE LANDSCAPE DRAIN LINEAR FEET LOW POINT NEW POST INDICATOR VALVE POINT OF CONNECTION RIM ELEVATION SLOPE SEE ARCHITECTURAL PLANS STORM SUB DRAIN CLEANOUT STORM SUB DRAIN CLEANOUT STORM DRAIN CLEANOUT STORM DRAIN CLEANOUT STORM DRAIN CLEANOUT STORM DRAIN SEE LANDSCAPE PLANS SANITARY SEWER SANITARY SEWER SANI
DOMESTIC WATER LINE WATER METER

EARTHWORK QUANTITIES

CUT	205 C.Y.
FILL	130 C.Y.
TOTAL TO BE MOVED	335 C.Y.
BALANCE	75 C.Y. CUT (OFF-HAUL)
FOR PLANNING PURPO SHALL CALCULATE THE QUANTITIES, AND USE	

S C 3 3 -Л < Ш ð T

MASSCHELEIN RESIDENCE 434 SUMMIT DRIVE EMERALD HILLS (SMCO), CA 94062





SHEET INDEX

AREA DRAIN

CATCH BASIN

FIRE HYDRANT

BENCHMARK

DOWNSPOUT

CONTOURS

SETBACK

SPLASH BLOCK

PROPERTY LINE

GRASS SWALE

(E) TREE TO BE REMOVED

MANHOLE

SIGN

3

6

4

0

 \Rightarrow

____·

 \succ

>


FIRE DEPARTMENT CONNECTION

RETAINING WALL/ BUILDING STEMWALL

SHEET NO.	DESCRIPTION
C-0	TITLE SHEET
C-1	NOTES SHEET
C-2	GRADING AND UTILITY PLAN
C-3	EROSION AND SEDIMENT CONTROL PLAN
C-3.1	BEST MANAGEMENT PRACTICES (BMPs)
C-3.2	TREE PROTECTION PLAN
C-4	DETAIL SHEET
C-4.1	DETAIL SHEET

<u>HYDROLOGY</u>

(E) IMPERVIOUS	(N) IMPERVIOUS	REQUIRED	STORAGE VOL.
AREA	AREA	STORAGE VOL.	PROVIDED
3,565 SF	2,931 SF	216 CF	233 CF







CAUTION

- 1. THE LOCATIONS, SIZES AND/OR DEPTHS OF EXISTING UNDERGROUND UTILITIES AS SHOWN ON THIS PLAN WERE OBTAINED FROM SOURCES OF VARYING RELIABILITY. THE CONTRACTOR IS CAUTIONED THAT ONLY ACTUAL EXCAVATION WILL REVEAL THE TYPES, EXTENT, SIZES, LOCATIONS AND DEPTHS OF SUCH UNDERGROUND UTILITIES. (A REASONABLE EFFORT HAS BEEN MADE TO LOCATE AND DELINEATE ALL KNOWN UNDERGROUND UTILITIES). CONTRACTOR SHALL VERIFY LOCATION AND DEPTH PRIOR TO ANY EXCAVATION OR IMPROVEMENT.
- 2. CONTRACTOR SHALL CONTACT UNDERGROUND SERVICE ALERT FOR LOCATION OF UNDERGROUND UTILITIES AT LEAST 48 HOURS PRIOR TO COMMENCEMENT OF CONSTRUCTION- PHONE (800) 642-2444. CONTRACTOR SHALL VERIFY ALL EXISTING UTILITIES AND SHALL CLEARLY MARK (AND THEN PRESERVE THESE MARKERS) FOR THE DURATION OF CONSTRUCTION OF ALL TELEPHONE, DATA, STREET LIGHT, SIGNAL LIGHT AND POWER FACILITIES THAT ARE IN OR NEAR THE AREA OF CONSTRUCTION PRIOR TO BEGINNING ANY WORK ON THIS SITE.
- 3. THESE DRAWINGS DO NOT ADDRESS CONTRACTOR MEANS AND METHODS OF CONSTRUCTION OR PROCESSES THAT MAY BE ASSOCIATED WITH ANY TOXIC SOILS IF FOUND ON SITE. THE CONTRACTOR IS RESPONSIBLE FOR COMPLYING WITH ALL CITY AND COUNTY STANDARDS AND APPROPRIATE REGULATIONS IF TOXIC SOILS ARE ENCOUNTERED OR SUSPECTED OF BEING CONTAMINATED.

GENERAL SITE NOTES

- 1. CONTRACTOR SHALL VISIT THE SITE PRIOR TO BIDDING ON THIS WORK AND CONSIDER THE EXISTING CONDITIONS AND SITE CONSTRAINTS IN THE BID. CONTRACTOR SHALL BE IN THE POSSESSION OF AND FAMILIAR WITH ALL APPLICABLE GOVERNING AGENCIES STANDARD DETAILS AND SPECIFICATIONS PRIOR TO SUBMITTING OF A BID.
- 2. THE CONTRACTOR SHALL MAINTAIN ALL SAFETY DEVICES, AND SHALL BE RESPONSIBLE FOR CONFORMANCE TO ALL LOCAL, STATE AND FEDERAL SAFETY AND HEALTH STANDARDS LAWS AND REGULATIONS.
- 3. ALL WORK ON-SITE AND IN THE PUBLIC RIGHT-OF-WAY SHALL CONFORM TO ALL APPLICABLE GOVERNING AGENCIES STANDARD DETAILS & SPECIFICATIONS.
- 4. CONTRACTOR AGREES THAT HE SHALL ASSUME SOLE AND COMPLETE RESPONSIBILITY FOR JOB SITE CONDITIONS DURING THE COURSE OF CONSTRUCTION OF THIS PROJECT INCLUDING SAFETY OF ALL PERSONS AND PROPERTY THAT THIS REQUIREMENT SHALL APPLY CONTINUOUSLY AND NOT BE LIMITED TO NORMAL WORKING HOURS AND THAT THE CONTRACTOR SHALL DEFEND INDEMNIFY AND HOLD THE OWNER, THE CONSULTING ENGINEER AND THE CITY HARMLESS FROM ANY AND ALL LIABILITY, REAL OR ALLEGED, IN CONNECTION WITH THE PERFORMANCE OF WORK ON THIS PROJECT, EXCEPTING FOR LIABILITY ARISING FROM THE SOLE NEGLIGENCE OF THE OWNER OR THE CONSULTING ENGINEER.
- 5. THE CONTRACTOR SHALL BE RESPONSIBLE FOR SECURING THE JOB SITE AND SHALL TAKE NECESSARY PRECAUTIONS TO PREVENT UNAUTHORIZED PERSONS ON THE JOB SITE BY PROVIDING A CONSTRUCTION FENCE AROUND THE ENTIRE AREA OF DEMOLITION AND CONSTRUCTION, INCLUDING ALL STAGING AND STORAGE AREAS. CONSTRUCTION FENCE SHALL BE A MINIMUM OF A 6' HIGH GALVANIZED CHAIN LINK WITH GREEN WINDSCREEN FABRIC ON THE OUTSIDE OF THE FENCE.
- 7. EXISTING PEDESTRIAN WALKWAYS, BIKE PATHS AND ACCESSIBLE PATHWAYS SHALL BE MAINTAINED, WHERE FEASIBLE, DURING CONSTRUCTION.
- 8. IF A CONFLICT ARISES BETWEEN THE SPECIFICATIONS AND THE PLAN NOTES, THE MORE STRINGENT REQUIREMENT SHALL GOVERN.
- 9. ALL WORK SHALL BE PERFORMED IN ACCORDANCE WITH THE GEOTECHNICAL REPORT IF ONE EXISTS.

EXISTING CONDITIONS

- 1. EXISTING TOPOGRAPHIC SURVEYS PERFORMED BY B & H SURVEYING ON MARCH, 2017 (JOB #5904-10). GRADES ENCOUNTERED ON-SITE MAY VARY FROM THOSE SHOWN. CONTRACTOR SHALL REVIEW THE PLANS AND CONDUCT FIELD INVESTIGATIONS AS REQUIRED TO VERIFY EXISTING CONDITIONS AT THE PROJECT SITE.
- 2. CLIENT AGREES TO HOLD ENGINEER HARMLESS FROM ANY AND ALL OCCURRENCES RESULTING FROM THE INACCURACIES OF THE CLIENT SUPPLIED TOPOGRAPHIC AND/OR BOUNDARY SURVEY (PREPARED BY OTHERS).

SURVEYOR'S NOTES

BASIS OF ELEVATIONS

ELEVATIONS ARE BASED UPON AN ASSUMED DATUM. SET MAG NAIL AND SHINER ALONG SUMMIT DRIVE, AS SHOWN. ELEVATION = 210.21'

RECORD DRAWINGS

1. THE CONTRACTOR SHALL KEEP UP-TO-DATE AND ACCURATE A COMPLETE RECORD SET OF PRINTS OF THE CONTRACT DRAWINGS SHOWING EVERY CHANGE FROM THE ORIGINAL DRAWINGS MADE DURING THE COURSE OF CONSTRUCTION INCLUDING EXACT FINAL LOCATION, ELEVATION, SIZES, MATERIALS, AND DESCRIPTION OF ALL WORK. RECORDS SHALL BE "REDLINED" ON A SET OF CONSTRUCTION PLAN DRAWINGS. A COMPLETE SET OF CORRECTED AND COMPLETED RECORD DRAWING PRINTS SHALL BE SUBMITTED TO THE OWNER PRIOR TO FINAL ACCEPTANCE.

SITE MAINTENANCE

1. UPON PROJECT COMPLETION THE OWNER SHALL BE SOLELY RESPONSIBLE TO ROUTINELY INSPECT AND MAINTAIN ALL ON-SITE STORM DRAIN FACILITIES. STORM DRAIN FACILITIES INCLUDE; ROOF GUTTERS AND DOWNSPOUTS, SURFACE DRAINS SEDIMENTATION BASIN, TRENCH DISSIPATER AND DISCHARGE POINTS (LEVEL SPREADER). STORM DRAIN SYSTEM SHALL BE CLEANED AND/OR FLUSHED ON A BIANNUAL BASIS OR AS FOUND NECESSARY.

DEMOLITION NOTES ·

- PRIOR TO BEGINNING DEMOLITION WORK ACTIVITIES, CONTRACTOR SHALL INSTALL EROSION CONTROL MEASURES OUTLINED IN THE EROSION CONTROL PLAN & DETAILS.
- 2. THE CONTRACTOR SHALL MAINTAIN ALL SAFETY DEVICES, AND SHALL BE RESPONSIBLE FOR CONFORMANCE TO ALL LOCAL, STATE AND FEDERAL SAFETY AND HEALTH STANDARDS LAWS AND REGULATIONS.
- 3. CONTRACTOR IS TO COMPLY WITH ALL LOCAL, STATE AND FEDERAL REQUIREMENTS, INCLUDING BUT NOT LIMITED TO, THE SAFETY AND HEALTH STANDARDS LAWS AND REGULATIONS AND REMOVAL AND DISPOSAL OF HAZARDOUS MATERIAL(S).
- CONTRACTOR'S BID IS TO INCLUDE ALL VISIBLE SURFACE AND ALL SUBSURFACE FEATURES IDENTIFIED TO BE REMOVED OR ABANDONED IN THESE DOCUMENTS.
- 5. THE CONTRACTOR SHALL BE RESPONSIBLE FOR A SITE INSPECTION TO FULLY ACKNOWLEDGE THE EXTENT OF THE DEMOLITION WORK.
- 6. THE CONTRACTOR SHALL BE RESPONSIBLE FOR OBTAINING ANY AND ALL PERMITS NECESSARY FOR ENCROACHMENT, GRADING, DEMOLITION, AND DISPOSAL OF SAID MATERIALS AS REQUIRED BY PRIVATE, LOCAL AND STATE JURISDICTIONS. THE CONTRACTOR SHALL PAY ALL FEES ASSOCIATED WITH THE DEMOLITION WORK.
- THE CONTRACTOR SHALL MAINTAIN ALL SAFETY DEVICES, AND SHALL BE RESPONSIBLE FOR CONFORMANCE TO ALL LOCAL, STATE AND FEDERAL SAFETY AND HEALTH STANDARDS LAWS AND REGULATIONS.
- 8. BACKFILL ALL DEPRESSIONS AND TRENCHES FROM DEMOLITION. REMOVAL OF LANDSCAPING SHALL INCLUDE ROOTS AND ORGANIC MATERIALS.
- 9. REMOVAL OF LANDSCAPING SHALL INCLUDE ROOTS AND ORGANIC MATERIALS TO THE SATISFACTION OF THE GEOTECHNICAL ENGINEER.
- 10. THE CONTRACTOR SHALL PROTECT FROM DAMAGE ALL EXISTING IMPROVEMENTS FACILITIES AND STRUCTURES WHICH ARE TO REMAIN. ANY ITEMS DAMAGED BY THE CONTRACTOR OR HIS AGENTS OR ANY ITEMS REMOVED FOR HIS USE SHALL BE REPLACED IN EQUAL OR BETTER CONDITION AS APPROVED BY THE OWNER.
- 11. COORDINATE ALL UTILITY SHUT-DOWN/DISCONNECT LOCATIONS WITH APPROPRIATE DRAWINGS (ELECTRICAL, MECHANICAL, ARCHITECTURAL, ETC.). CONTRACTOR IS TO SHUT OFF ALL UTILITIES AS NECESSARY PRIOR TO DEMOLITION. CONTRACTOR IS TO COORDINATE SERVICE INTERRUPTIONS WITH THE OWNER. DO NOT INTERRUPT SERVICES TO ADJACENT OFF-SITE OWNERS. ANY EXISTING UNDERGROUND UTILITY LINES TO BE ABANDONED, SHOULD BE REMOVED FROM WITHIN THE PROPOSED BUILDING ENVELOPE AND THEIR ENDS CAPPED OUTSIDE OF THE BUILDING ENVELOPE.
- 12. THIS PLAN IS NOT INTENDED TO BE A COMPLETE CATALOGUE OF ALL EXISTING STRUCTURES AND UTILITIES. THIS PLAN INTENDS TO DISCLOSE GENERAL INFORMATION KNOWN BY THE ENGINEER AND TO SHOW THE LIMITS OF THE AREA WHERE WORK WILL BE PERFORMED. THIS PLAN SHOWS THE EXISTING FEATURES TAKEN FROM A FIELD SURVEY, FIELD INVESTIGATIONS AND AVAILABLE INFORMATION. THIS PLAN MAY OR MAY NOT ACCURATELY REFLECT THE TYPE OR EXTENT OF THE ITEMS TO BE ENCOUNTERED AS THEY ACTUALLY EXIST. WHERE EXISTING FEATURES ARE NOT SHOWN, IT IS NOT IMPLIED THAT THEY ARE NOT TO BE DEMOLISHED OR REMOVED. THE CONTRACTOR SHALL PERFORM A THOROUGH FIELD INVESTIGATION AND REVIEW OF THE SITE WITHIN THE LIMIT OF WORK SHOWN IN THIS PLAN SET TO DETERMINE THE TYPE, QUANTITY AND EXTENT OF ANY AND ALL ITEMS. THE CONTRACTOR SHALL BE SOLELY RESPONSIBLE FOR DETERMINING THE EXTENT OF EXISTING STRUCTURES AND UTILITIES AND QUANTITY OF WORK INVOLVED IN REMOVING THESE ITEMS FROM THE SITE.

TREE/PLANT PROTECTION NOTES

- PRIOR TO BEGINNING CONSTRUCTION ON SITE, CONTRACTOR SHALL IDENTIFY AND PROTECT EXISTING TREES AND PLANTS DESIGNATED AS TO REMAIN.
- 2. PROTECT EXISTING TREES TO REMAIN FROM SPILLED CHEMICALS, FUEL OIL, MOTOR OIL, GASOLINE AND ALL OTHER CHEMICALLY INJURIOUS MATERIAL; AS WELL AS FROM PUDDLING OR CONTINUOUSLY RUNNING WATER. SHOULD A SPILL OCCUR. STOP WORK IN THAT AREA AND CONTACT THE CITY'S ENGINEER/INSPECTOR IMMEDIATELY. CONTRACTOR SHALL BE RESPONSIBLE TO MITIGATE DAMAGE FROM SPILLED MATERIAL AS WELL AS MATERIAL CLEAN UP.
- 3. CONTRACTOR SHALL BE RESPONSIBLE FOR ONGOING MAINTENANCE OF ALL TREES DESIGNATED TO REMAIN AND FOR MAINTENANCE OF RELOCATED TREES STOCKPILED DURING CONSTRUCTION. CONTRACTOR WILL BE REQUIRED TO REPLACE TREES THAT DIE DUE TO LACK OF MAINTENANCE.

HORIZONTAL CONTROL NOTES

1. ALL DIMENSIONS ON THE PLANS ARE IN FEET OR DECIMALS THEREOF UNLESS SPECIFICALLY CALLED OUT AS FEET AND INCHES.

PAVEMENT SECTION

- 1. SEE STRUCTURAL DRAWINGS FOR BUILDING SLAB SECTIONS AND PAD PREPARATIONS.
- 2. SEE GEOTECHNICAL REPORT FOR ALL FLATWORK, VEHICULAR PAVEMENT SECTIONS, BASE AND COMPACTION REQUIREMENTS.
- 3. THE FINAL OR SURFACE LAYER OF ASPHALT CONCRETE SHALL NOT BE PLACED UNTIL ALL ON-SITE IMPROVEMENTS HAVE BEEN COMPLETED, INCLUDING ALL GRADING, AND ALL UNACCEPTABLE CONCRETE WORK HAS BEEN REMOVED AND REPLACED, UNLESS OTHERWISE APPROVED BY THE CITY/COUNTY ENGINEER AND/OR DEVELOPER'S CIVIL ENGINEER.
- 4. ALL PAVING SHALL BE IN CONFORMANCE WITH SECTION 26 "AGGREGATE BASE" AND SECTION 39 "ASPHALT CONCRETE" PER LATEST EDITION OF CALTRANS STANDARD SPECIFICATIONS.

GRADING NOTES

1. PROVIDE POSITIVE SURFACE DRAINAGE AWAY FROM ALL STRUCTURES BY SLOPING THE FINISHED GROUND SURFACE AT LEAST 5%, UNLESS OTHERWISE NOTED ON THE PLANS. SLOPE LANDINGS 2% (1/4" PER FOOT) AWAY FROM, STRUCTURES UNLESS OTHERWISE NOTED ON PLANS. ANY AREAS ON THE SITE NOT CONFORMING TO THESE BASIC RULES DUE TO EXISTING CONDITIONS OR DISCREPANCIES IN THE DOCUMENTS ARE TO BE REPORTED TO THE CIVIL ENGINEER PRIOR TO PROCEEDING WITH PLACEMENT OF BASE ROCK OR FORMWORK FOR CURBS AND/OR FLATWORK.

- 2. CONTRACTOR SHALL DETERMINE EARTHWORK QUANTITIES BASED ON THE TOPOGRAPHIC SURVEY, THE GEOTECHNICAL INVESTIGATION AND THE PROPOSED SURFACE THICKNESS AND BASE THE BID ACCORDINGLY. IT IS THE CONTRACTORS RESPONSIBILITY TO CONFIRM IF A SEPARATE DEMOLITION CONTRACT HAS BEEN ISSUED TO TAKE THE SITE FROM THE WAY IT IS AT THE TIME OF THE BID TO THE CONDITIONS DESCRIBED IN THESE DOCUMENTS. BRING ANY DIFFERENCES BETWEEN THE STATE IN WHICH THE SITE IS DELIVERED TO THE CONTRACTOR AND THESE DOCUMENTS TO THE ATTENTION OF THE CIVIL ENGINEER.
- 3. ALL FILL SHALL BE COMPACTED PER THE GEOTECHNICAL REPORT AND THE CONTRACTOR SHALL COORDINATE AND COMPLY WITH THE GEOTECHNICAL ENGINEER TO TAKE THE APPROPRIATE TESTS TO VERIFY COMPACTION VALUES.
- 4. IMPORT SOILS SHOULD MEET THE REQUIREMENTS OF THE SOILS REPORT AND SPECIFICATIONS.
- 5. DO NOT ADJUST GRADES ON THIS PLAN WITHOUT PRIOR WRITTEN APPROVAL OF THE CIVIL ENGINEER.
- 6. SITE STRIPPINGS THAT CONTAIN ONLY ORGANIC MATERIAL (NO DEBRIS TRASH, BROKEN CONC. OR ROCKS GREATER THAN 1" IN DIAMETER) MAY BE USED IN LANDSCAPE AREAS, EXCEPT FOR AREAS IDENTIFIED AS IMPORT TOP SOIL BY THE LANDSCAPE DRAWINGS. EXCESS STRIPPINGS SHALL BE REMOVED FROM SITE.
- 7. ROUGH GRADING TO BE WITHIN 0.1' AND FINISH GRADES ARE TO BE WITHIN 0.05', HOWEVER CONTRACTOR SHALL NOT CONSTRUCT ANY IMPROVEMENTS THAT WILL CAUSE WATER TO POND OR NOT MEET REQUIREMENTS IN GRADING NOTE #1.
- 8. THE CONTRACTOR SHALL EXERCISE EXTREME CARE TO CONFORM TO THE LINES, GRADES, SECTIONS, AND DIMENSIONS AS SET FORTH ON THESE PLANS. ALL GRADED AREAS SHALL CONFORM TO THE VERTICAL ELEVATIONS SHOWN WITH A TOLERANCE OF ONE-TENTH OF A FOOT. WHERE GRADED AREAS DO NOT CONFORM TO THESE TOLERANCES, THE CONTRACTORS SHALL BE REQUIRED TO DO CORRECTIVE GRADING, AT NO EXTRA COST TO THE CLIENT.
- 9. IT SHALL BE THE CONTRACTOR'S RESPONSIBILITY TO CONFIRM THE GROUND ELEVATIONS AND OVERALL TOPOGRAPHY OF THE SITE PRIOR TO THE START OF CONSTRUCTION AS TO THE ACCURACY BETWEEN THE WORK SET FORTH ON THESE PLANS AND THE WORK IN THE FIELD. ANY DISCREPANCIES SHALL BE IMMEDIATELY BROUGHT TO THE ATTENTION OF THE CONSTRUCTION MANAGER AND CIVIL ENGINEER IN WRITING PRIOR TO START OF CONSTRUCTION WHICH MAY REQUIRE CHANGES IN DESIGN AND/OR AFFECT THE EARTHWORK QUANTITIES.
- 10. THE CONTRACTOR SHALL ADJUST TO FINAL GRADE ALL EXISTING MANHOLES, CURB INLETS, CATCH BASINS, VALVES, MONUMENT COVERS, AND OTHER CASTINGS WITHIN THE WORK AREA TO FINAL GRADE IN PAVEMENT AND LANDSCAPE AREAS UNLESS NOTED OTHERWISE.

STORM DRAIN NOTES

- 1. USE DETECTABLE METALIZED WARNING TAPE APPROXIMATELY 6" BELOW THE SURFACE. TAPE SHALL BE A BRIGHT COLOR AND IMPRINTED WITH "CAUTION-BURIED STORM DRAIN LINE BELOW".
- 2. PRIVATE STORM DRAIN LINE 4-INCH THROUGH 12-INCH IN NON-TRAFFIC AREAS SHALL BE INSTALLED WITH A MINIMUM OF EIGHTEEN (18) INCHES OF COVER AND SHALL BE POLYVINYL CHLORIDE (PVC) SDR 35. ALL DIRECTION CHANGES SHALL BE MADE WITH WYE CONNECTIONS, 22.5° ELBOWS, 45° ELBOWS OR LONG SWEEP ELBOWS, 90° ELBOWS AND TEE'S ARE PROHIBITED.
- 3. PRIVATE STORM DRAIN LINE 4-INCH THROUGH 12-INCH WITHIN VEHICULAR TRAFFIC AREAS SHALL BE INSTALLED WITH A MINIMUM OF EIGHTEEN (18) INCHES OF COVER AND SHALL BE POLYVINYL CHLORIDE (PVC) SDR 35 PIPE. ALL DIRECTION CHANGES SHALL BE MADE WITH WYE CONNECTIONS, OBTUSE ELBOWS OR LONG SWEEP ELBOWS, 90° ELBOWS AND TEE'S ARE PROHIBITED.
- 4. PAINT THE TOP OF THE CURBS ADJACENT TO EACH CATCH BASIN INSTALLED UNDER THIS WORK OR ADJACENT TO THIS SITE WITH THE WORDS "NO DUMPING". WORDING TO BE BLUE 4" HIGH LETTERS ON A PAINTED WHITE BACKGROUND.
- 5. ALL AREA DRAINS AND CATCH BASINS GRATES WITHIN PEDESTRIAN ACCESSIBLE AREAS SHALL MEET ADA REQUIREMENTS.
- 6. DRAINS SHOWN ON CIVIL PLANS ARE NOT INTENDED TO BE THE FINAL NUMBER AND LOCATION OF ALL DRAINS. PLACEMENT AND NUMBER OF LANDSCAPING DRAINS ARE HIGHLY DEPENDENT ON GROUND COVER TYPE AND PLANT MATERIAL. CONTRACTOR SHALL ADD ADDITIONAL AREA DRAINS AS NEEDED AND AS DIRECTED BY THE LANDSCAPE ARCHITECT/OWNER.
- 7. WHERE FEASIBLE ALL DOWNSPOUTS SHALL DISCHARGE TO A SPLASHBLOCK OR IMPERVIOUS SURFACE AND FLOW TO LANDSCAPED FEATURES BEFORE ENTERING THE DRAINAGE SYSTEM. USE OF AREA DRAINS (RATHER THAN DIRECT CONNECTION TO DRAINAGE SYSTEM) TO COLLECT ROOF/SURFACE WATER IS STRONGLY ENCOURAGED IN CONFORMANCE WITH COUNTYWIDE C.3 REQUIREMENTS. OTHERWISE, DOWNSPOUTS SHALL BE CONNECTED TO THE STORM DRAIN SYSTEM WITH 4" PVC SDR 35 PIPE WHERE SHOWN ON PLANS. SEE ARCHITECTURE PLANS FOR EXACT LOCATION OF THE DOWN SPOUTS.
- 8. CONTRACTOR SHALL INSTALL RAIN GUTTER GUARDS OR WIRE MESH ON ALL ROOF GUTTERS TO REDUCE THE AMOUNT TO LEAVES AND DEBRIS FROM ENTERING THE STORM DRAIN SYSTEM.
- 9. CONTRACTOR TO COORDINATE ANY VENT WELL DRAINS AND RAT SLAB DRAINS WITH PERIMETER SUB-DRAIN SYSTEM. SEE ARCHITECTURAL PLANS FOR VENT WELL LOCATIONS. SEE STRUCTURAL PLANS FOR FOUNDATION AND RAT SLAB.
- 10. INSTALL SEPARATE SUB-DRAIN SYSTEM BEHIND RETAINING WALLS PER GEOTECHNICAL REPORT AND CONNECT TO STORM DRAIN SYSTEM AS SHOWN.

GENERAL UTILITY SYSTEM NOTES .

- 1. UNDERGROUND UTILITIES OR STRUCTURES ARE SHOWN IN THEIR APPROXIMATE LOCATIONS AND EXTENT BASED UPON FIELD OBSERVATION ONLY. NO GUARANTEE IS MADE TO THE ACCURACY OR COMPLETENESS OF THE INFORMATION SHOWN. THE CONTRACTOR SHALL VERIFY THE TYPE, SIZE, LOCATION AND DEPTH OF ALL THE UTILITIES AND CROSSINGS TO ENSURE THEY ARE CORRECT AS SHOWN. THE CONTRACTOR SHALL EXERCISE CAUTION WHEN EXCAVATING AND SHALL PROTECT ALL EXISTING UTILITIES FROM DAMAGE DUE TO CONSTRUCTION OPERATIONS.
- 2. CONTRACTOR SHALL PREPARE AN ACCURATE COMPOSITE UTILITY PLAN THAT TAKES INTO ACCOUNT THE ACTUAL LOCATIONS OF EXISTING UTILITIES AS DETERMINED DURING THE DEMOLITION WORK, AND ALL PROPOSED UTILITIES SHOWN ON THE CIVIL, ELECTRICAL, JOINT TRENCH AND FIRE SPRINKLER DRAWINGS.
- 3. THE CONTRACTOR SHALL BE RESPONSIBLE FOR CONTACTING APPROPRIATE UTILITIES AND REQUESTING VERIFICATION OF SERVICE POINTS, FIELD VERIFICATION OF LOCATION, SIZE, DEPTH, ETC. FOR ALL THEIR FACILITIES AND TO COORDINATE WORK SCHEDULES.
- 4. CONTRACTOR SHALL REPLACE ALL COVERS AND GRATE LIDS FOR MANHOLES, VAULTS, CATCH BASINS, ETC., WITH VEHICULAR-RATED STRUCTURES IN ALL TRAFFIC ACCESSIBLE AREAS.
- 5. TRENCHES SHALL NOT BE LEFT OPEN OVERNIGHT IN EXISTING PUBLIC STREET AREAS. CONTRACTOR SHALL BACKFILL TRENCHES, OR PLACE STEEL PLATING WITH ADEQUATE CUTBACK TO PREVENT SHIFTING OF STEEL PLATE AND/OR HOT-MIX ASPHALT REQUIRED TO PROTECT OPEN TRENCHES AT THE END OF THE WORKING DAY.
- 6. ALL TRENCHES SHALL BE BACK FILLED PER THE SPECIFICATIONS WITH APPROPRIATE TESTS BY THE GEOTECHNICAL ENGINEER TO VERIFY COMPACTION VALUES.
- 7. CLEAN OUTS, CATCH BASINS, MANHOLES, AREA DRAINS AND UTILITY VAULTS ARE TO BE ACCURATELY LOCATED BY THEIR RELATIONSHIP TO THE BUILDING, FLATWORK, ROOF DRAINS, AND/OR CURB LAYOUT, NOT BY THE LENGTH OF PIPE SPECIFIED IN THE DRAWINGS (WHICH IS APPROXIMATE). CONTRACTOR SHALL STAKE LOCATIONS OF ABOVE GROUND UTILITY EQUIPMENT (BACKFLOW PREVENTOR, TRANSFORMER, UTILITY METERS, ETC.) AND MEET WITH OWNER TO **REVIEW LOCATION PRIOR TO INSTALLATION.**
- 8. ALL UTILITY SYSTEMS (SANITARY SEWER, STORM DRAIN, WATER SYSTEM, ETC.) ARE DELINEATED IN A SCHEMATIC MANNER ON THESE PLANS. CONTRACTOR IS TO PROVIDE ALL FITTINGS, ACCESSORIES AND WORK NECESSARY TO COMPLETE THE UTILITY SYSTEM SO THAT IT IS FULLY FUNCTIONING FOR THE PURPOSE INTENDED.
- 9. CONTRACTOR SHALL VERIFY ALL EXISTING INVERT ELEVATIONS FOR STORM DRAIN AND SANITARY SEWER CONSTRUCTION PRIOR TO COMMENCEMENT OF ANY WORK. ALL WORK FOR STORM AND SANITARY SEWER INSTALLATION SHALL BEGIN AT THE DOWNSTREAM CONNECTION POINT TO ALLOW FOR ANY NECESSARY ADJUSTMENTS TO BE MADE PRIOR TO THE INSTALLATION OF THE ENTIRE LINE. IF THE CONTRACTOR FAILS TO BEGIN AT THE DOWNSTREAM CONNECTION POINT AND WORKS UP STREAM, HE SHALL PROCEED AT HIS OWN RISK AND BE RESPONSIBLE FOR ANY ADJUSTMENTS NECESSARY. CONTRACTOR SHALL VERIFY LOCATION OF SANITARY SEWER LATERAL WITH OWNER PRIOR TO CONSTRUCTION.
- 10. CONTRACTOR SHALL UNCOVER AND EXPOSE ALL EXISTING UTILITIES WHERE THEY ARE TO BE CROSSED ABOVE OR BELOW BY THE NEW FACILITY BEING CONSTRUCTED IN ORDER TO VERIFY THE GRADE AND TO ASSURE THAT THERE IS SUFFICIENT HORIZONTAL AND VERTICAL CLEARANCE. BRING ANY DISCREPANCIES TO THE ATTENTION OF THE CIVIL ENGINEER PRIOR TO INSTALLATION.
- 11. VERTICAL SEPARATION REQUIREMENTS:

A MINIMUM OF SIX (6) INCHES VERTICAL CLEARANCE SHALL BE PROVIDED BETWEEN CROSSING UTILITY PIPES, EXCEPT THAT THE MINIMUM VERTICAL CLEARANCE BETWEEN WATER AND SANITARY SEWER PIPELINES SHALL BE 12 INCHES AND ALL NEW WATER PIPES SHALL BE TYPICALLY INSTALLED TO CROSS ABOVE/OVER EXISTING SANITARY SEWER PIPELINES.

WHERE NEW WATER PIPELINES ARE REQUIRED TO CROSS UNDER EXISTING AND/OR NEW SANITARY SEWER PIPELINES, THE MINIMUM VERTICAL SEPARATION SHALL BE 12 INCHES. WATER LINE PIPE ENDS SHALL BE INSTALLED NO CLOSER THAN 10' MINIMUM HORIZONTAL DISTANCE FROM CENTERLINE OF UTILITY CROSSINGS, WHERE FEASIBLE.

HORIZONTAL SEPARATION REQUIREMENTS:

A MINIMUM HORIZONTAL SEPARATION BETWEEN NEW PIPELINES AND ANY EXISTING UTILITIES SHALL BE 5' FEET, EXCEPT THAT THE MINIMUM HORIZONTAL SEPARATION FOR WATER AND SANITARY SEWER PIPELINES SHALL BE 10' MINIMUM, UNLESS OTHERWISE NOTED. WHERE WATER LINES HAVE TO CROSS SANITARY SEWER LINES, DO SO AT A 90° ANGLE AND WATER LINES SHALL BE A MINIMUM OF 12" ABOVE TOP OF SANITARY SEWER LINES.

A MINIMUM HORIZONTAL SEPARATION BETWEEN NEW PIPELINES AND JOINT TRENCH SHALL BE 5 FEET.

FIRE PROTECTION NOTES


- 1. CONTRACTOR SHALL INSTALL THE DESIGN BUILD FIRE SERVICE LINE, BACKFLOW PREVENTOR, SPRINKLERS AND EQUIPMENT IN ACCORDANCE WITH THE FIRE PROTECTION CONSULTANT'S PLANS, SPECIFICATIONS, LATEST EDITION OF THE UNIFORM/CALIFORNIA FIRE CODE AND CITY/TOWN STANDARDS.
- 2. THE UNDERGROUND FIRE PROTECTION SYSTEM INSTALLER SHALL PREPARE SHOP DRAWINGS SHOWING ALL INFORMATION REQUIRED BY THE LOCAL FIRE MARSHAL, INCLUDING ANGLES, THRUST BLOCKS, VALVES, FIRE HYDRANTS, PIV's, FDC's, BACKFLOW ASSEMBLIES, FLEXIBLE CONNECTIONS, VAULTS, ETC.
- 3. SHOP DRAWINGS SHALL BE SUBMITTED TO THE LOCAL FIRE MARSHAL, THE RATING AGENCY AND THE PROJECT MANAGER, ALLOWING TIME FOR REVIEW AND ACCEPTANCE, PRIOR TO START OF WORK.
- 4. THE UNDERGROUND FIRE PROTECTION SYSTEM INSTALLER SHALL OBTAIN ALL APPROVALS AND PERMITS PRIOR TO ORDERING MATERIALS, FABRICATING SYSTEMS OR ANY INSTALLATION.
- 5. GENERAL CONTRACTOR IS RESPONSIBLE FOR VERIFICATION OF ALL DIMENSIONS AND EQUIPMENT LOCATIONS. RISER LOCATIONS ARE SHOWN ON ARCHITECTURAL AND PLUMBING DRAWINGS AND ARE TO BE COORDINATED WITH ACTUAL FIELD CONDITIONS.

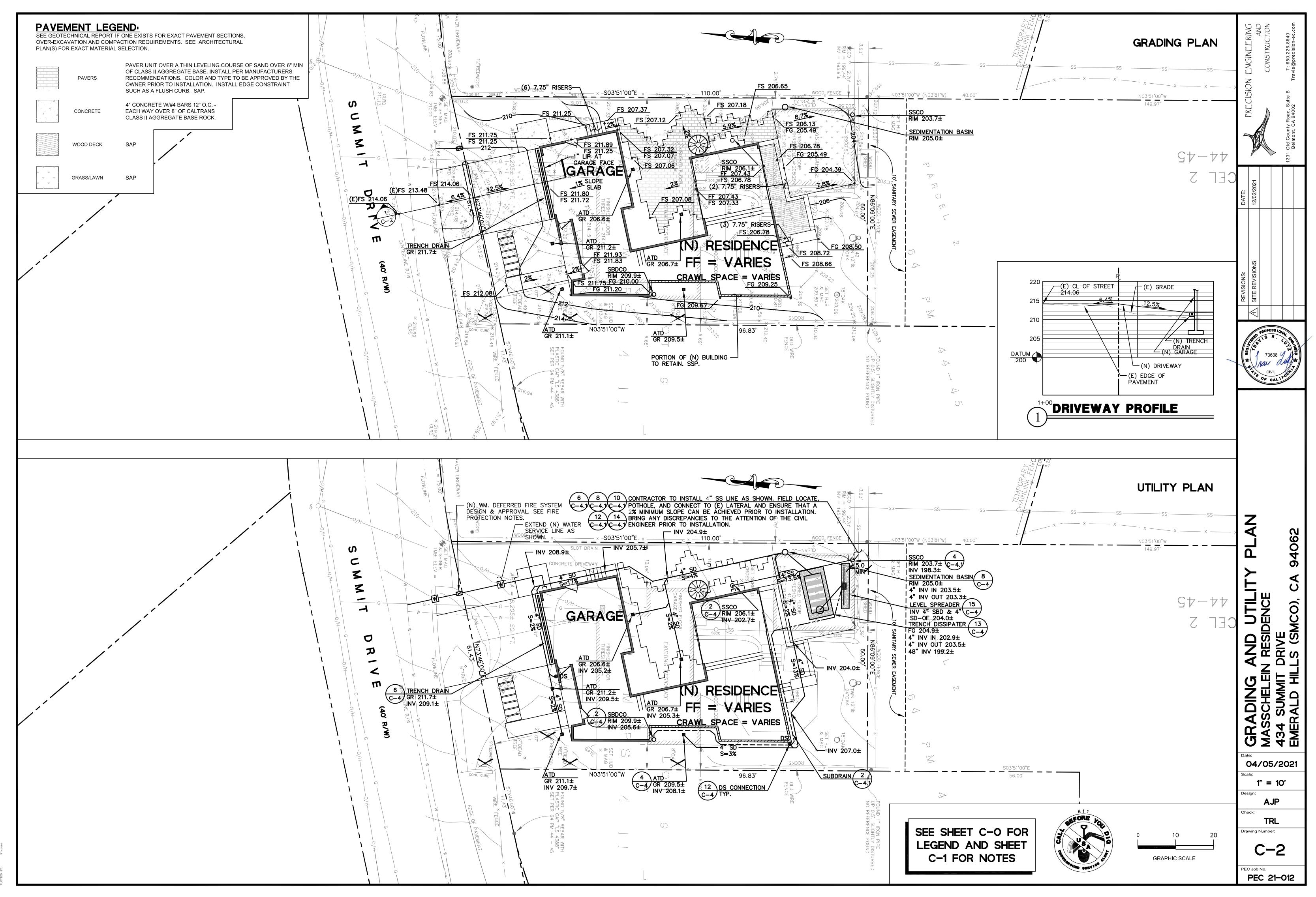
SANITARY SEWER NOTES

- 1. USE DETECTABLE METALIZED WARNING TAPE APPROXIMATELY 6" BELOW THE SURFACE. TAPE SHALL BE A BRIGHT COLOR AND IMPRINTED WITH "CAUTION-BURIED SANITARY SEWER LINE BELOW".
- 2. ALL SEWER WORK SHALL BE IN CONFORMANCE WITH THE COUNTY OR APPROPRIATE SANITARY SEWER DISTRICT.
- 3. PRIVATE SANITARY SEWER MAIN AND SERVICE LINE 4-INCH THROUGH 8-INCH WITH A MINIMUM OF THIRTY-SIX (36) INCHES OF COVER SHALL BE POLYVINYL CHLORIDE (PVC) SDR 26 GREEN SEWER PIPE AND SHALL CONFORM TO THE REQUIREMENTS OF ASTM DESIGNATION D 3034-73 WITH GLUED JOINTS. ALL DIRECTION CHANGES SHALL BE MADE WITH WYE CONNECTIONS, 22.5° ELBOWS OR 45° ELBOWS, 90° ELBOWS AND TEE'S ARE PROHIBITED.
- 4. ALL LATERALS SHALL HAVE A CLEANOUT AT FACE OF BUILDING, AT THE PROPERTY LINE AND AS SHOWN ON PLANS PER THE COUNTY STANDARD OR APPROPRIATE SANITARY SEWER DISTRICT.
- 5. A VIDEO INSPECTION OF THE SEWER MAIN (MANHOLE TO MANHOLE) WHERE THE EXISTING AND NEW LATERALS CONNECT TO THE SEWER DISTRICT MAIN SHALL BE PERFORMED BY THE APPLICANT OR CONTRACTOR AND SUBMITTED TO THE SEWER DISTRICT FOR REVIEW AFTER LATERAL CONNECTION HAS BEEN MADE AND/OR THE MAIN REPAIRED. THE VIDEO INSPECTION SHALL BE PERFORMED IN ACCORDANCE WITH THE REQUIREMENTS DESCRIBED IN THE SPECIAL PROVISIONS FOR CLOSED CIRCUIT TELEVISION INSPECTION OF SANITARY SEWER MAINS (A COPY CAN BE OBTAINED FROM OUR WEBSITE AT HTTP://PUBLICWORKS.SMCGOV.ORG/SEWER-SERVICES). THE SEWER DISTRICT WILL REVIEW THE VIDEO INSPECTION TO DETERMINE WHETHER THE WORK PERFORMED IS ACCEPTABLE. ALL UNACCEPTABLE WORK SHALL BE CORRECTED TO THE SEWER DISTRICT'S SATISFACTION AT THE APPLICANT'S EXPENSE.
- 6. THE PROPERTY LINE CLEANOUT MUST BE PLACED IN A LOCATION THAT PROVIDES EASY ACCESS FOR MAINTENANCE EQUIPMENT AND IS OUTSIDE OF ANY ENCLOSURES. A MINIMUM OF 6' IS REQUIRED BETWEEN PROPERTY LINE CLEANOUT AND STRUCTURE.
- 7. SANITARY SEWER CONNECTION AND TESTING MUST BE MADE IN THE PRESENCE OF A SEWER DISTRICT REPRESENTATIVE.
- 8. THE SEWER DISTRICT OFFICE SHALL BE CONTACTED (650-363-4100) TO SCHEDULE INSPECTIONS. INSPECTIONS MUST BE SCHEDULED A MINIMUM OF ONE WORKING DAY PRIOR TO THE INSPECTION. NO INSPECTIONS SHALL OCCUR ON FRIDAYS, WEEKENDS OR HOLIDAYS UNLESS SPECIAL ARRANGEMENTS ARE MADE WITH THE SEWER DISTRICT
- 9. CARE MUST BE TAKEN TO PROTECT THE EXISTING SEWER DISTRICT FACILITIES WHEN A NEW SEWER LATERAL AND CONNECTION IS INSTALLED. ANY DAMAGES TO THE SEWER DISTRICT FACILITIES DURING THE INSTALLATION OF THE NEW LATERAL SHALL BE REPAIRED BY THE APPLICANT PER THE SEWER DISTRICT STANDARD DETAILS AND AT THE APPLICANT'S EXPENSE. THE SEWER DISTRICT MUST BE NOTIFIED OF ANY DAMAGES TO THE SANITARY SEWER FACILITIES AND ANY REPAIRS MUST BE INSPECTED BY A SEWER DISTRICT REPRESENTATIVE.
- 10. IF THE EXISTING LATERAL FROM THE PROPERTY LINE CLEANOUT TO THE SEWER DISTRICT MAIN WILL BE ABANDONED AND A NEW LATERAL CONNECTION WILL BE MADE AT A DIFFERENT LOCATION. THE EXISTING LATERAL CONNECTION SHALL BE REMOVED AND THE SEWER DISTRICT MAIN REPAIRED BY THE PROJECT APPLICANT. A MINIMUM OF 12" IN LENGTH OF THE ABANDONED LATERAL IMMEDIATELY UPSTREAM FROM THE PREVIOUS CONNECTION POINT SHALL BE PLUGGED WITH CEMENT SLURRY. A SEWER INSPECTION PERMIT IS REQUIRED FOR THE REMOVAL OF THE EXISTING LATERAL CONNECTION AND SEWER MAIN REPAIR. IF THE DISTANCE BETWEEN THE NEW AND OLD CONNECTION IS 5 FEET OR LESS THE ENTIRE SECTION OF THE SEWER MAIN BETWEEN THESE CONNECTION POINTS SHALL BE REMOVED AND REPLACED IN ACCORDANCE WITH THE SEER DISTRICT STANDARDS
- 11. IF THE LOWEST FINISHED FLOOR ELEVATION OF THE PROPOSED MAIN RESIDENCE WILL BE LESS THAN (1) FOOT HIGHER THAN THE RIM ELEVATION OF THE NEAREST UPSTREAM SANITARY SEWER MANHOLE, A BACKFLOW PREVENTION OR OVERFLOW DEVICE MUST BE INSTALLED IMMEDIATELY UPSTREAM OF THE REQUIRED CLEANOUT NEAR THE PROPERTY LINE TO PREVENT BACKFLOW OF SEWAGE INTO THE BUILDING/PROPERTY.

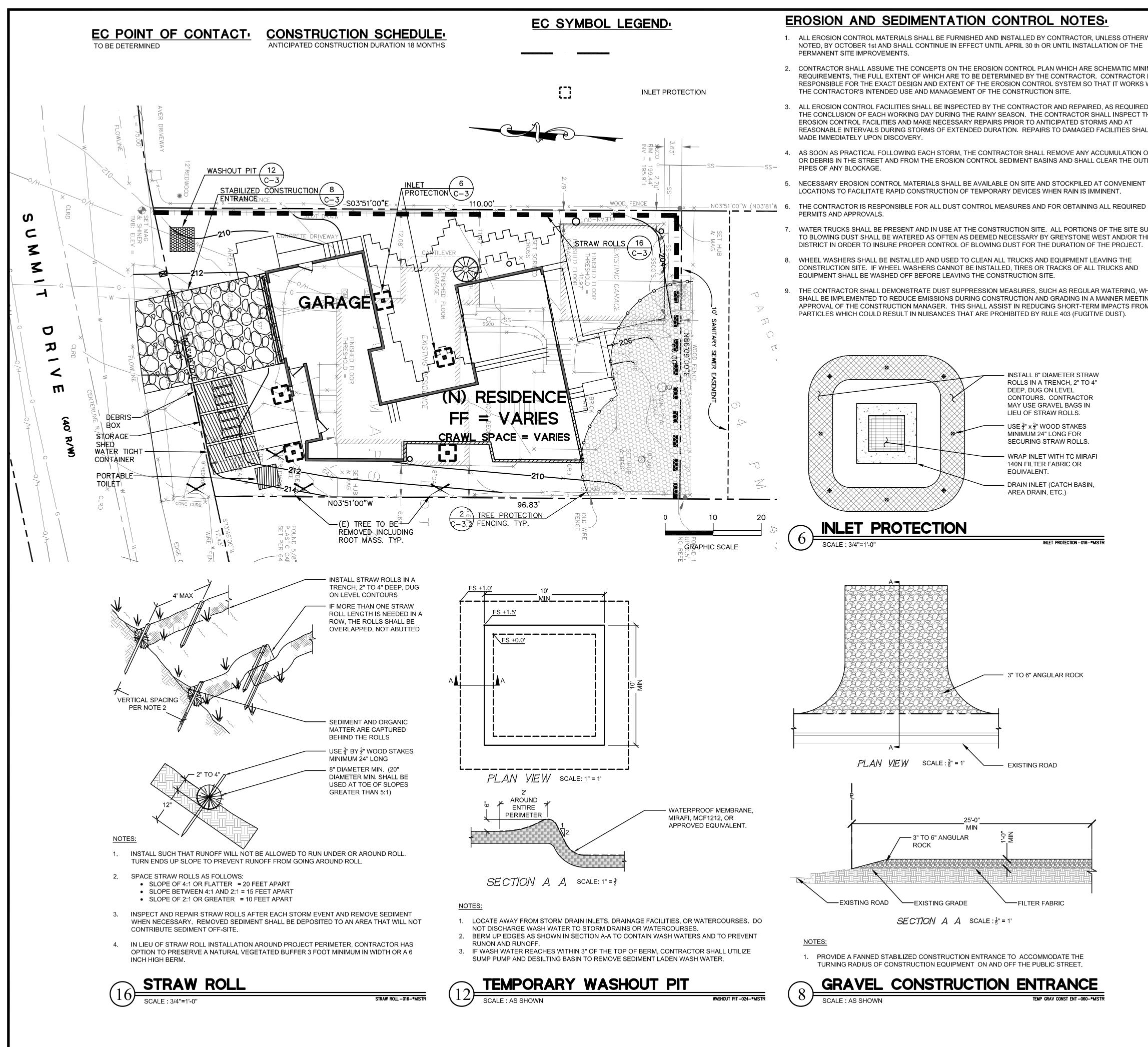
WATER SYSTEM NOTES

- 1. USE DETECTABLE METALIZED WARNING TAPE APPROXIMATELY 6" BELOW THE SURFACE. TAPE SHALL BE A BRIGHT COLOR AND IMPRINTED WITH "CAUTION-BURIED WATER LINE BELOW".
- 2. ALL WATER SERVICE CONNECTIONS, INCLUDING BUT NOT LIMITED TO WATER VALVES TEMPORARY AND PERMANENT AIR RELEASE VALVES AND BLOW OFF VALVES. SHALL BE INSTALLED IN ACCORDANCE WITH THE CITY/COUNTY OR APPLICABLE WATER DISTRICT STANDARDS.
- 3. CONTRACTOR SHALL SIZE AND INSTALL ALL NEW DESIGN BUILD DOMESTIC IRRIGATION AND FIRE WATER LINE(S) IN ACCORDANCE WITH THE LATEST EDITION OF THE UNIFORM/CALIFORNIA PLUMBING AND FIRE CODES. (ALL FIXTURE UNIT COUNTS SHALL BE REVIEWED AND APPROVED BY THE CITY'S BUILDING AND/OR WATER DEPARTMENT PRIOR TO CONSTRUCTION.)
- 4. ALL WATER LINES SHALL BE INSTALLED WITH 36" MINIMUM COVER.
- 5. PUBLIC AND PRIVATE WATER MAIN AND WATER SERVICE LINE4" THROUGH 12-INCH SHALL BE POLYVINYL CHLORIDE (PVC) AND SHALL MEET AWWA C900. RATED FOR 200 PSI CLASS PIPE WITH EPOXY COATED DUCTILE IRON FITTINGS AND FUSION EPOXY COATED GATE VALVES. ALL JOINTS SHALL BE FACTORY MANUFACTURED WITH BELL AND SPIGOT ENDS AND RUBBER GASKETS.
- 6. ALL WATER LINES 2" OR SMALLER SHALL BE TYPE K COPPER WITH SILVER BRAZED JOINTS. CONTRACTOR TO VERIFY PRESSURES FROM EXISTING LINES ARE ADEQUATE TO SERVICE BUILDINGS AS SPECIFIED BY THE PLUMBING PLANS.
- 7. CONNECTIONS TO THE EXISTING WATER MAIN SHALL BE APPROVED BY THE APPLICABLE WATER DISTRICT STANDARDS. THE CONTRACTOR SHALL PAY THE ACTUAL COSTS OF CONSTRUCTION. THE CONTRACTOR SHALL PERFORM ALL EXCAVATION, PREPARE THE SITE, FURNISH ALL MATERIALS, INSTALL TAPPING TEE, VALVE AND ALL THRUST BLOCKS, BACKFILL, RESTORE THE SURFACE, AND CLEAN UP. THE APPLICABLE WATER DISTRICT STANDARDS WILL PROVIDE THE CONTRACTOR WITH A LIST OF APPROVED CONTRACTORS FOR MAKING WET TAPS.
- 8. ALL WATER VALVES SHALL BE CLUSTERED, UNLESS OTHERWISE DIRECTED BY THE CITY/COUNTY OR APPLICABLE WATER DISTRICT.
- 9. THE CONTRACTOR SHALL BE RESPONSIBLE FOR COLLECTING AND DELIVERING WATER SAMPLES FOR ANALYSIS TO A CITY/COUNTY/APPLICABLE WATER DISTRICT APPROVED LAB.
- 10. ALL ON AND OFF-SITE LANDSCAPE IRRIGATION SYSTEMS SHALL BE IN ACCORDANCE WITH THE LANDSCAPE ARCHITECTURAL PLANS AND SPECIFICATIONS AND SHALL BE CONNECTED TO THE EXISTING AND/OR NEW WATER SYSTEM AND METERED ACCORDINGLY.
- 11. INSTALL CITY/COUNTY/APPLICABLE WATER DISTRICT APPROVED PRESSURE REGULATOR AND REDUCED BACKFLOW PREVENTOR ON WATER LINE AT ENTRANCE TO BUILDING. REFERENCE PLUMBING PLANS FOR MORE DETAIL.



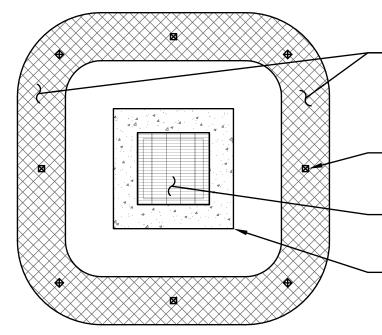


DRAWING NAME: G:\Shared drives\PEC Project Files\2021\PEC 21-012 - 434 Summit Drive, Emerald Hills (SMCO)\Dwg\PEC 21-012 SHEETS PLOT TIME: 12-06-21





- 1. ALL EROSION CONTROL MATERIALS SHALL BE FURNISHED AND INSTALLED BY CONTRACTOR, UNLESS OTHERW NOTED, BY OCTOBER 1st AND SHALL CONTINUE IN EFFECT UNTIL APRIL 30 th OR UNTIL INSTALLATION OF THE
- 2. CONTRACTOR SHALL ASSUME THE CONCEPTS ON THE EROSION CONTROL PLAN WHICH ARE SCHEMATIC MININ REQUIREMENTS, THE FULL EXTENT OF WHICH ARE TO BE DETERMINED BY THE CONTRACTOR. CONTRACTOR I RESPONSIBLE FOR THE EXACT DESIGN AND EXTENT OF THE EROSION CONTROL SYSTEM SO THAT IT WORKS V
- 3. ALL EROSION CONTROL FACILITIES SHALL BE INSPECTED BY THE CONTRACTOR AND REPAIRED, AS REQUIRED THE CONCLUSION OF EACH WORKING DAY DURING THE RAINY SEASON. THE CONTRACTOR SHALL INSPECT TH EROSION CONTROL FACILITIES AND MAKE NECESSARY REPAIRS PRIOR TO ANTICIPATED STORMS AND AT REASONABLE INTERVALS DURING STORMS OF EXTENDED DURATION. REPAIRS TO DAMAGED FACILITIES SHAL
- 4. AS SOON AS PRACTICAL FOLLOWING EACH STORM, THE CONTRACTOR SHALL REMOVE ANY ACCUMULATION OF OR DEBRIS IN THE STREET AND FROM THE EROSION CONTROL SEDIMENT BASINS AND SHALL CLEAR THE OUTL
- NECESSARY EROSION CONTROL MATERIALS SHALL BE AVAILABLE ON SITE AND STOCKPILED AT CONVENIENT LOCATIONS TO FACILITATE RAPID CONSTRUCTION OF TEMPORARY DEVICES WHEN RAIN IS IMMINENT.
- WATER TRUCKS SHALL BE PRESENT AND IN USE AT THE CONSTRUCTION SITE. ALL PORTIONS OF THE SITE SU TO BLOWING DUST SHALL BE WATERED AS OFTEN AS DEEMED NECESSARY BY GREYSTONE WEST AND/OR THI DISTRICT IN ORDER TO INSURE PROPER CONTROL OF BLOWING DUST FOR THE DURATION OF THE PROJECT.
- 8. WHEEL WASHERS SHALL BE INSTALLED AND USED TO CLEAN ALL TRUCKS AND EQUIPMENT LEAVING THE CONSTRUCTION SITE, IF WHEEL WASHERS CANNOT BE INSTALLED, TIRES OR TRACKS OF ALL TRUCKS AND
- 9. THE CONTRACTOR SHALL DEMONSTRATE DUST SUPPRESSION MEASURES, SUCH AS REGULAR WATERING, WH SHALL BE IMPLEMENTED TO REDUCE EMISSIONS DURING CONSTRUCTION AND GRADING IN A MANNER MEETIN APPROVAL OF THE CONSTRUCTION MANAGER. THIS SHALL ASSIST IN REDUCING SHORT-TERM IMPACTS FROM PARTICLES WHICH COULD RESULT IN NUISANCES THAT ARE PROHIBITED BY RULE 403 (FUGITIVE DUST).



ROLLS IN A TRENCH, 2" TO 4" CONTOURS. CONTRACTOR MAY USE GRAVEL BAGS IN

- SECURING STRAW ROLLS.
- WRAP INLET WITH TC MIRAFI
- DRAIN INLET (CATCH BASIN,

GRAVEL CONSTRUCTION ENTRANCE TEMP GRAV CONST ENT -060-*MSTR

	ROSION AND SEDIMENTATION CONTROL NOTES CONT	ND ND
10.	GRADING OR ANY OTHER OPERATIONS THAT CREATES DUST SHALL BE STOPPED IMMEDIATELY IF DUST AFFECTS ADJACENT PROPERTIES. THE CONTRACTOR SHALL PROVIDE SUFFICIENT DUST CONTROL FOR THE ENTIRE PROJECT SITE AT ALL TIMES. THE SITE SHALL BE WATERED AS NECESSARY TO PREVENT DUST NUISANCE. IN THE EVENT THAT THE CONTRACTOR NEGLECTS TO USE ADEQUATE MEASURES TO CONTROL DUST, THE HOME OWNER RESERVES THE RIGHT TO TAKE WHATEVER MEASURES ARE NECESSARY TO CONTROL DUST AND CHARGE THE COST TO THE CONTRACTOR.	N ENGINEERING AND CONSTRUCTION T: 650.226.8640 Travis@precision-ec.com
11.	ERODED SEDIMENTS AND OTHER POLLUTANTS MUST BE RETAINED ON SITE AND MAY NOT BE TRANSPORTED FROM THE SITE VIA VEHICLE TRAFFIC, SHEET FLOW, SWALES, AREA DRAINS, NATURAL DRAINAGE COURSES, OR WIND. THE CONSTRUCTION ENTRANCE ROADWAYS MUST BE STABILIZED SO AS TO INHIBIT SEDIMENTS FROM BEING DEPOSITED INTO THE PUBLIC RIGHT-OF-WAY. ACCIDENTAL DEPOSITIONS MUST BE SWEPT UP IMMEDIATELY AND MAY NOT BE WASHED DOWN BY RAIN OR OTHER MEANS.	PRECISION EI
12.	STOCKPILES OF EARTH AND OTHER CONSTRUCTION RELATED MATERIALS MUST BE PROTECTED FROM BEING TRANSPORTED FROM THE SITE BY THE FORCES OF WIND OR WATER. COVER STOCKPILED MATERIAL WITH VISQUEEN OR A TARPAULIN UNTIL THE MATERIAL IS REMOVED FROM THE SITE. ANY REMAINING BARE SOIL THAT EXISTS AFTER THE STOCKPILE HAS BEEN REMOVED SHALL BE COVERED UNTIL A NATURAL GROUND COVER IS ESTABLISHED OR IT MAY BE SEEDED OR PLANTED TO PROVIDE GROUND COVER PRIOR TO THE FALL RAINY SEASON.	PK) Old County Road, Belmont, CA 9400
13.	ANY SLOPES WITH DISTURBED SOILS OR DENUDED OF VEGETATION MUST BE STABILIZED SO AS TO INHIBIT EROSION BY WIND AND WATER.	1331 0
14.	ALL TRUCKS HAULING SOIL, SAND, AND OTHER LOOSE MATERIALS SHALL BE COVERED WITH TARPAULINS OR OTHER EFFECTIVE COVERS.	5
15.	FUELS, OILS, SOLVENTS, AND OTHER TOXIC MATERIALS MUST BE STORED IN ACCORDANCE WITH THEIR LISTING AND ARE NOT TO CONTAMINATE THE SOIL AND SURFACE WATERS. ALL APPROVED STORAGE CONTAINERS ARE TO BE PROTECTED FROM THE WEATHER. SPILLS MUST BE CLEANED UP IMMEDIATELY AND DISPOSED OF IN A PROPER MANNER. SPILLS MAY NOT BE WASHED INTO THE DRAINAGE SYSTEM.	DATE: 12/02/2021
16.	EXCESS OR WASTE CONCRETE MAY NOT BE WASHED INTO THE PUBLIC RIGHT-OF-WAY OR ANY OTHER DRAINAGE SYSTEM. PROVISIONS SHALL BE MADE TO RETAIN CONCRETE WASTES ON SITE UNTIL THEY CAN BE DISPOSED OF AS SOLID WASTE. NEVER CLEAN MACHINERY, EQUIPMENT OR TOOLS INTO A STREET, GUTTER OR STORM DRAIN.	
17.	TRASH AND CONSTRUCTION RELATED SOLID WASTES MUST BE DEPOSITED INTO A COVERED RECEPTACLE TO PREVENT CONTAMINATION AND DISPERSAL BY WIND.	<u>0</u>
18.	CLEAN UP ALL SPILLS USING DRY METHODS.	sions: Revisions
	CALL 911 IN CASE OF A HAZARDOUS SPILL.	
∠0.	BMP'S AS OUTLINED IN, BUT NOT LIMITED TO, CALIFORNIA STORM WATER QUALITY TASK FORCE, SACRAMENTO, CALIFORNIA, JANUARY 2003, OR THE LATEST REVISED EDITION, MAY APPLY DURING THE CONSTRUCTION OF THE PROJECT. ALL CONSTRUCTION IMPROVEMENTS SHALL ADHERE TO NPDES (NATIONAL POLLUTION DISCHARGE ELIMINATION SYSTEM) BEST MANAGEMENT PRACTICES TO PREVENT DELETERIOUS MATERIALS OR POLLUTANTS FROM ENTERING THE CITY OR COUNTY STORM DRAIN SYSTEMS. ADDITIONAL MEASURES MAY BE REQUIRED IF DEEMED APPROPRIATE BY CITY INSPECTORS.	
21.	PROTECT ADJACENT PROPERTIES AND UNDISTURBED AREAS FROM CONSTRUCTION IMPACTS USING VEGETATIVE BUFFER STRIPS, SEDIMENT BARRIERS OR FILTERS, DIKES, MULCHING OR OTHER MEASURES AS APPROPRIATE.	PROFESSIONAL SR. CLARK
22.	CONTRACTOR SHALL MAINTAIN ADJACENT STREETS IN A NEAT, CLEAN, DUST FREE AND SANITARY CONDITION AT ALL TIMES AND TO THE SATISFACTION OF THE TOWN AND HOME OWNER. THE ADJACENT STREET SHALL BE KEPT CLEAN OF DEBRIS, WITH DUST AND OTHER NUISANCE BEING CONTROLLED AT ALL TIMES. CONTRACTOR SHALL BE RESPONSIBLE FOR ANY CLEAN UP ON ADJACENT STREETS AFFECTED BY THEIR CONSTRUCTION, METHOD OF STREET CLEANING SHALL BE BY DRY SWEEPING OF ALL PAVED AREAS. NO STOCKPILING OF BUILDING MATERIALS WITHIN THE RIGHT-OF-WAY IS PERMITTED.	TT CIVIL
23.	UPON SATISFACTORY COMPLETION OF THE WORK, THE ENTIRE WORK SITE SHALL BE CLEANED BY THE CONTRACTOR AND LEFT WITH A SMOOTH AND NEATLY GRADED SURFACE FREE OF CONSTRUCTION WASTE, RUBBISH, AND DEBRIS OF ANY NATURE.	z
24.	THE CONTRACTOR SHALL ADHERE TO NPDES (NATIONAL POLLUTION DISCHARGE ELIMINATION SYSTEM) BEST MANAGEMENT PRACTICES (BMP) FOR SEDIMENTATION PREVENTION AND EROSION CONTROL TO PREVENT DELETERIOUS MATERIALS OR POLLUTANTS FROM ENTERING THE TOWN OF COUNTY STORM DRAIN SYSTEMS.	
25.	SEDIMENTS AND OTHER MATERIALS SHALL NOT BE TRACKED FROM THE SITE BY VEHICLE TRAFFIC. THE CONTRACTOR SHALL INSTALL A STABILIZED CONSTRUCTION ENTRANCE PRIOR TO THE INCEPTION OF ANY WORK ONSITE AND MAINTAIN IT FOR THE DURATION OF THE CONSTRUCTION PROCESS SO AS TO INHIBIT SEDIMENTS FROM BEING DEPOSITED INTO THE PUBLIC RIGHT-OF-WAY UNTIL THE COMPLETION OF ALL LANDSCAPING.	
26.	THE CONTRACTOR SHALL PROTECT DOWN SLOPE DRAINAGE COURSES, STREAMS AND STORM DRAINS WITH ROCK FILLED SAND BAGS, TEMPORARY SWALES, SILT FENCES, AND EARTH PERMS IN CONJUNCTION WITH PROPERLY INSTALLED INLET FILTERS.	L S S S S S S S S S S S S S S S S S S S
	SILT FENCE(S) AND FIBER ROLL(S) SHALL BE INSTALLED PRIOR TO SEPTEMBER 15 AND SHALL REMAIN IN PLACE UNTIL THE LANDSCAPING GROUND COVER IS INSTALLED. CONTRACTOR SHALL CONTINUOUSLY MONITOR THESE MEASURES, FOLLOWING AND DURING ALL RAIN EVENTS, TO ENSURE THEIR PROPER FUNCTION.	
	PERFORM CLEARING AND EARTH-MOVING ACTIVITIES ONLY DURING DRY WEATHER. MEASURES TO ENSURE ADEQUATE EROSION AND SEDIMENT CONTROL SHALL BE INSTALLED PRIOR TO EARTH-MOVING ACTIVITIES AND CONSTRUCTION.	
29.	MEASURES TO ENSURE ADEQUATE EROSION AND SEDIMENT CONTROL ARE REQUIRED YEAR-ROUND. STABILIZE ALL DENUDED AREAS AND MAINTAIN EROSION CONTROL MEASURES CONTINUOUSLY BETWEEN OCTOBER 1 AND APRIL 30.	
	STORE, HANDLE, AND DISPOSE OF CONSTRUCTION MATERIALS AND WASTES PROPERLY, SO AS TO PREVENT THEIR CONTACT WITH STORMWATER.	
31.	CONTROL AND PREVENT THE DISCHARGE OF ALL POTENTIAL POLLUTANTS, INCLUDING PAVEMENT CUTTING WASTES, PAINTS, CONCRETE, PETROLEUM PRODUCTS, CHEMICALS, WASH WATER OR SEDIMENTS, AND NON-STORMWATER DISCHARGES TO STORM DRAINS AND WATERCOURSES.	
32.	USE SEDIMENT CONTROLS OR FILTRATION TO REMOVE SEDIMENT WHEN DEWATERING SITE AND OBTAIN REGIONAL WATER QUALITY CONTROL BOARD (RWQCB) PERMIT(S) AS NECESSARY.	
33.	AVOID CLEANING, FUELING, OR MAINTAINING VEHICLES ON-SITE, EXCEPT IN A DESIGNATED AREA WHERE WASH WATER IS CONTAINED AND TREATED.	
	LIMIT AND TIME APPLICATIONS OF PESTICIDES AND FERTILIZERS TO PREVENT POLLUTED RUNOFF.	 Z E E U - O -
	LIMIT CONSTRUCTION ACCESS ROUTES TO STABILIZED, DESIGNATED ACCESS POINTS. AVOID TRACKING DIRT OR OTHER MATERIALS OFF-SITE; CLEAN OFF-SITE PAVED AREAS AND SIDEWALKS USING DRY SWEEPING METHODS.	
37.	TRAIN AND PROVIDE INSTRUCTION TO ALL EMPLOYEES AND SUBCONTRACTORS REGARDING THE WATERSHED PROTECTION MAINTENANCE STANDARDS AND CONSTRUCTION BEST MANAGEMENT PRACTICES.	 ਲ਼ਸ਼ਫ਼
38.	PLACEMENT OF EROSION MATERIALS AT THESE LOCATIONS IS REQUIRED ON WEEKENDS AND DURING RAIN EVENTS: (LIST LOCATIONS).	
39.	THE AREAS DELINEATED ON THE PLANS FOR PARKING, GRUBBING, STORAGE ETC., SHALL NOT BE ENLARGED OR "RUN OVER."	HAS HAS HAS HAS HAS HAS HAS HAS HAS HAS
40.	CONSTRUCTION SITES ARE REQUIRED TO HAVE EROSION CONTROL MATERIALS ON-SITE DURING THE "OFF-SEASON."	Date: 04/05/202
41.	DUST CONTROL IS REQUIRED YEAR-ROUND.	Scale:
	EROSION CONTROL MATERIALS SHALL BE STORED ON-SITE.	AS SHOWN
43.	USE OF PLASTIC SHEETING BETWEEN OCTOBER 1ST AND APRIL 30TH IS NOT ACCEPTABLE, UNLESS FOR USE ON STOCKPILES WHERE THE STOCKPILE IS ALSO PROTECTED WITH FIBER ROLLS CONTAINING THE BASE OF THE STOCKPILE.	AJP Check:
	SEE SHEET C-O FOR LEGEND AND SHEET	TRL Drawing Number:

PEC Job No.

PEC 21-012




Construction Best Management Practices (BMPs)

Construction projects are required to implement the stormwater best management practices (BMP) on this page, as they apply to your project, all year long.

Prevention Program Clean Water. Healthy Community.

Water Pollution

Materials & Waste Management



Non-Hazardous Materials

- Berm and cover stockpiles of sand, dirt or other construction material with tarps when rain is forecast or if not actively being used within 14 days.
- Use (but don't overuse) reclaimed water for dust control.

Hazardous Materials

- □ Label all hazardous materials and hazardous wastes (such as pesticides, paints, thinners, solvents, fuel, oil, and antifreeze) in accordance with city, county, state and federal regulations.
- □ Store hazardous materials and wastes in water tight containers, store in appropriate secondary containment, and cover them at the end of every work day or during wet weather or when rain is forecast.
- □ Follow manufacturer's application instructions for hazardous materials and be careful not to use more than necessary. Do not apply chemicals outdoors when rain is forecast within 24 hours.
- □ Arrange for appropriate disposal of all hazardous wastes.

Waste Management

- Cover waste disposal containers securely with tarps at the end of every work day and during wet weather.
- □ Check waste disposal containers frequently for leaks and to make sure they are not overfilled. Never hose down a dumpster on the construction site.
- □ Clean or replace portable toilets, and inspect them frequently for leaks and spills.
- Dispose of all wastes and debris properly. Recycle materials and wastes that can be recycled (such as asphalt, concrete, aggregate base materials, wood, gyp board, pipe, etc.)
- Dispose of liquid residues from paints, thinners, solvents, glues, and cleaning fluids as hazardous waste.

Construction Entrances and Perimeter

- □ Establish and maintain effective perimeter controls and stabilize all construction entrances and exits to sufficiently control erosion and sediment discharges from site and tracking off site.
- □ Sweep or vacuum any street tracking immediately and secure sediment source to prevent further tracking. Never hose down streets to clean up tracking.

Equipment Management & Spill Control



Maintenance and Parking


- Designate an area, fitted with appropriate BMPs, for vehicle and equipment parking and storage. • Perform major maintenance, repair jobs, and vehicle
- and equipment washing off site.
- □ If refueling or vehicle maintenance must be done onsite, work in a bermed area away from storm drains and over a drip pan or drop cloths big enough to collect fluids. Recycle or dispose of fluids as hazardous waste. □ If vehicle or equipment cleaning must be done onsite, clean with water only in a bermed area that will not allow rinse water to run into gutters, streets, storm
- drains, or surface waters.
- Do not clean vehicle or equipment onsite using soaps, solvents, degreasers, or steam cleaning equipment.

Spill Prevention and Control

- □ Keep spill cleanup materials (e.g., rags, absorbents and cat litter) available at the construction site at all times. □ Inspect vehicles and equipment frequently for and repair leaks promptly. Use drip pans to catch leaks
- until repairs are made.
- Clean up spills or leaks immediately and dispose of cleanup materials properly.
- Do not hose down surfaces where fluids have spilled. Use dry cleanup methods (absorbent materials, cat litter, and/or rags).
- Sweep up spilled dry materials immediately. Do not try to wash them away with water, or bury them. Clean up spills on dirt areas by digging up and
- properly disposing of contaminated soil.
- Report significant spills immediately. You are required by law to report all significant releases of hazardous materials, including oil. To report a spill: 1) Dial 911 or your local emergency response number, 2) Call the Governor's Office of Emergency Services Warning Center, (800) 852-7550 (24 hours).

Storm drain polluters may be liable for fines of up to \$10,000 per day!

Earthmoving



- □ Schedule grading and excavation work during dry weather.
- □ Stabilize all denuded areas, install and maintain temporary erosion controls (such as erosion control fabric or bonded fiber matrix) until vegetation is established.
- □ Remove existing vegetation only when absolutely necessary, and seed or plant vegetation for erosion control on slopes or where construction is not immediately planned
- □ Prevent sediment from migrating offsite and protect storm drain inlets, gutters, ditches, and drainage courses by installing and maintaining appropriate BMPs, such as fiber rolls, silt fences, sediment basins, gravel bags, berms, etc.
- □ Keep excavated soil on site and transfer it to dump trucks on site, not in the streets.

Contaminated Soils

- □ If any of the following conditions are observed. test for contamination and contact the Regional Water Quality Control Board:
- Unusual soil conditions, discoloration, or odor.
- Abandoned underground tanks.
- Abandoned wells
- Buried barrels, debris, or trash

Paving/Asphalt Work

• Avoid paving and seal coating in wet

weather or when rain is forecast, to

from contacting stormwater runoff.

• Cover storm drain inlets and manholes

□ Collect and recycle or appropriately

Do not use water to wash down fresh

asphalt concrete pavement.

out of the storm drain system.

sooner!).

it up immediately.

□ Shovel, abosorb, or vacuum saw-cut

seal, fog seal, etc.

when applying seal coat, tack coat, slurry

dispose of excess abrasive gravel or sand.

Do NOT sweep or wash it into gutters.

Sawcutting & Asphalt/Concrete Removal

saw cutting. Use filter fabric, catch basin

inlet filters, or gravel bags to keep slurry

slurry and dispose of all waste as soon

as you are finished in one location or at

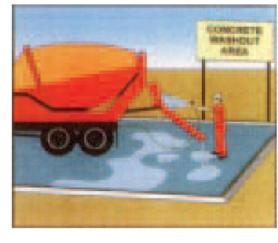
the end of each work day (whichever is

□ If sawcut slurry enters a catch basin, clean

□ Protect nearby storm drain inlets when

prevent materials that have not cured

Concrete, Grout & Mortar Application



- garbage.

Landscaping



tarps all year-round. under cover.

□ Store concrete, grout, and mortar away from storm drains or waterways, and on pallets under cover to protect them from rain, runoff, and wind.

□ Wash out concrete equipment/trucks offsite or in a designated washout area, where the water will flow into a temporary waste pit, and in a manner that will prevent leaching into the underlying soil or onto surrounding areas. Let concrete harden and dispose of as

□ When washing exposed aggregate, prevent washwater from entering storm drains. Block any inlets and vacuum gutters, hose washwater onto dirt areas, or drain onto a bermed surface to be pumped and disposed of properly.


□ Protect stockpiled landscaping materials from wind and rain by storing them under

□ Stack bagged material on pallets and

Discontinue application of any erodible landscape material within 2 days before a forecast rain event or during wet weather.

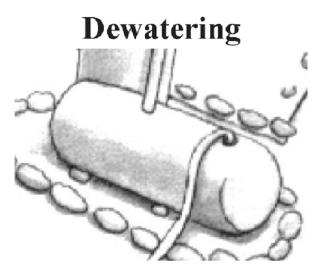


Painting & Paint Removal

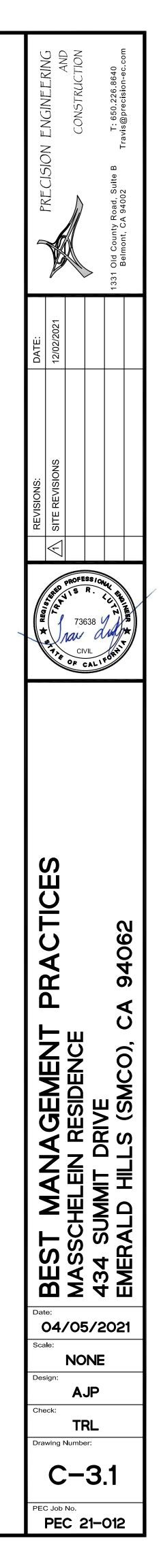


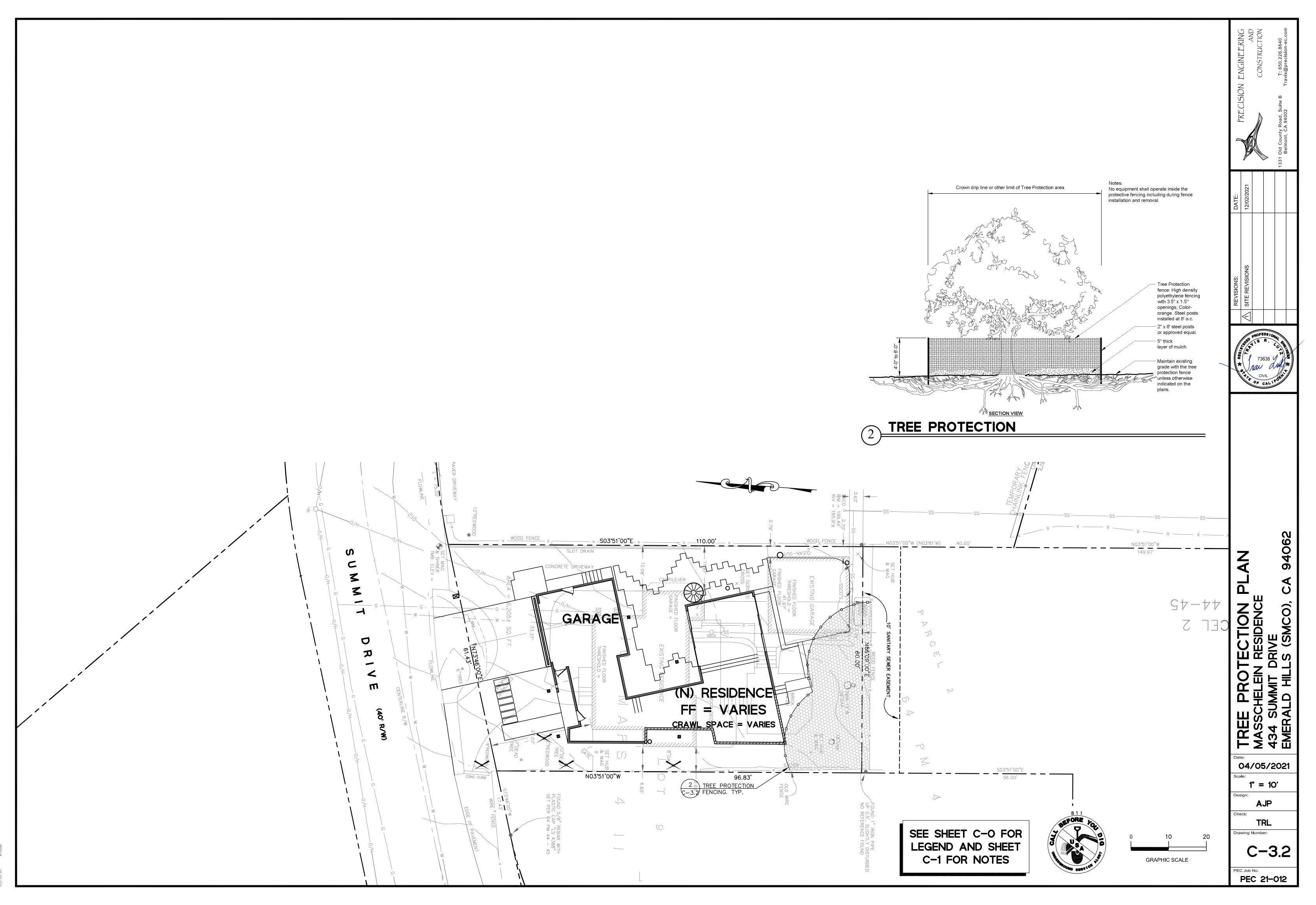
Painting Cleanup and Removal

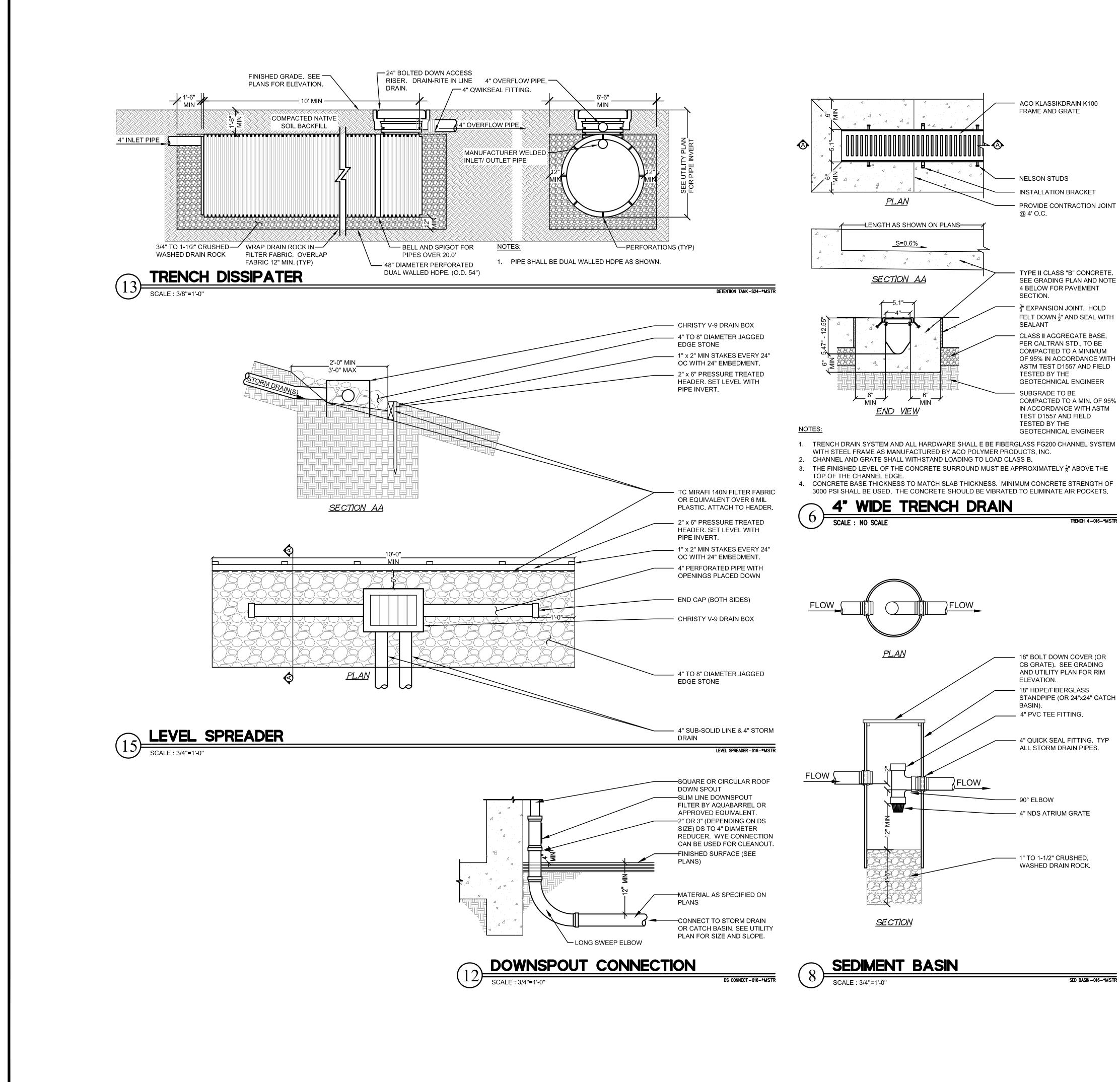
- □ Never clean brushes or rinse paint containers into a street, gutter, storm drain, or stream.
- □ For water-based paints, paint out brushes to the extent possible, and rinse into a drain that goes to the sanitary sewer. Never pour paint down a storm drain.
- □ For oil-based paints, paint out brushes to the extent possible and clean with thinner or solvent in a proper container. Filter and reuse thinners and solvents. Dispose of excess liquids as hazardous waste.
- □ Paint chips and dust from non-hazardous dry stripping and sand blasting may be swept up or collected in plastic drop cloths and disposed of as trash.
- Chemical paint stripping residue and chips and dust from marine paints or paints containing lead, mercury, or tributyltin must be disposed of as hazardous waste. Lead based paint removal requires a statecertified contractor.

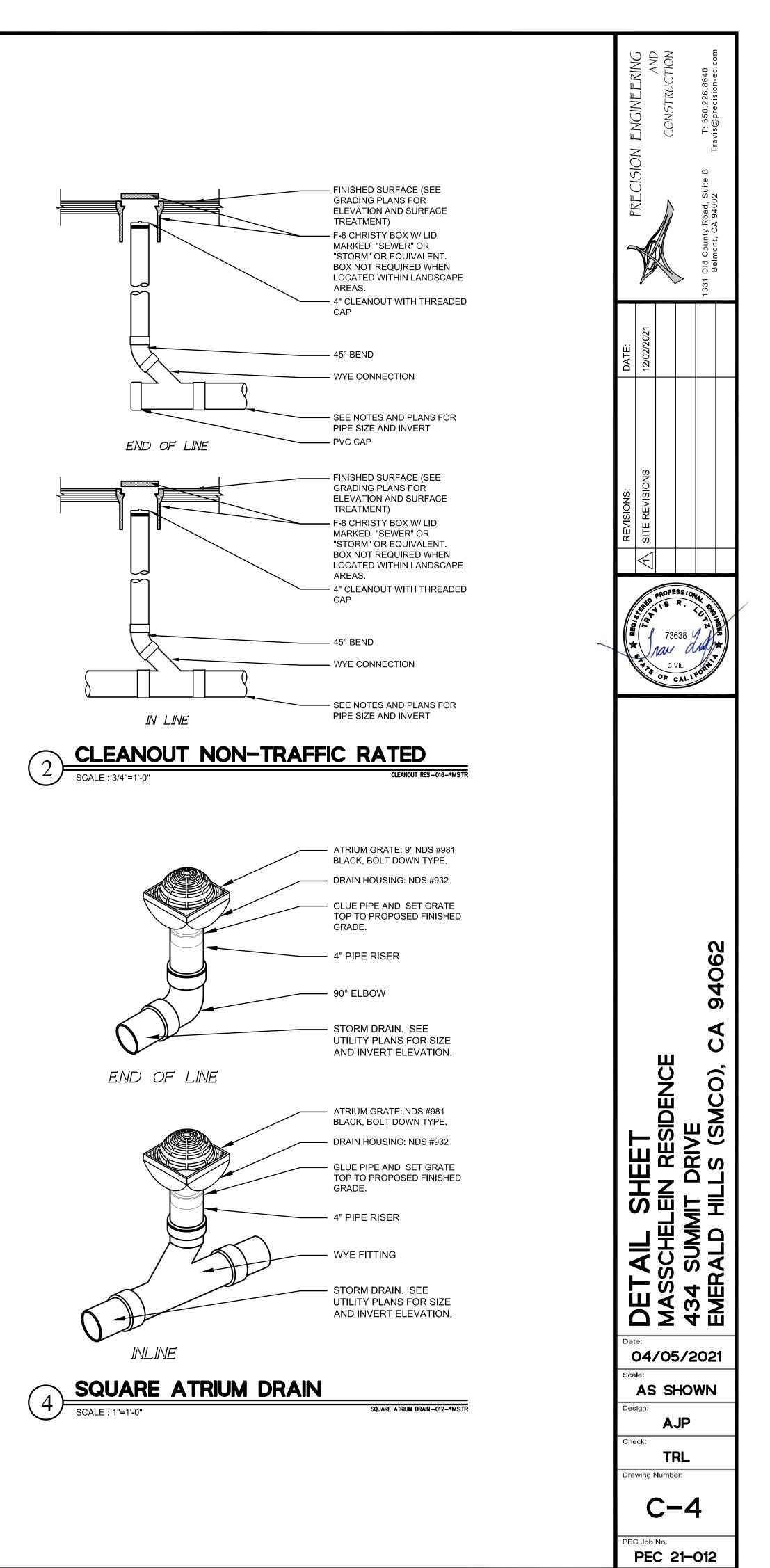


- □ Discharges of groundwater or captured runoff from dewatering operations must be properly managed and disposed. When possible send dewatering discharge to landscaped area or sanitary sewer. If discharging to the sanitary sewer call your local wastewater treatment plant.
- Divert run-on water from offsite away from all disturbed areas.
- □ When dewatering, notify and obtain approval from the local municipality before discharging water to a street gutter or storm drain. Filtration or diversion through a basin, tank, or sediment trap may be required.
- □ In areas of known or suspected contamination, call your local agency to determine whether the ground water must be tested. Pumped groundwater may need to be collected and hauled off-site for treatment and proper disposal





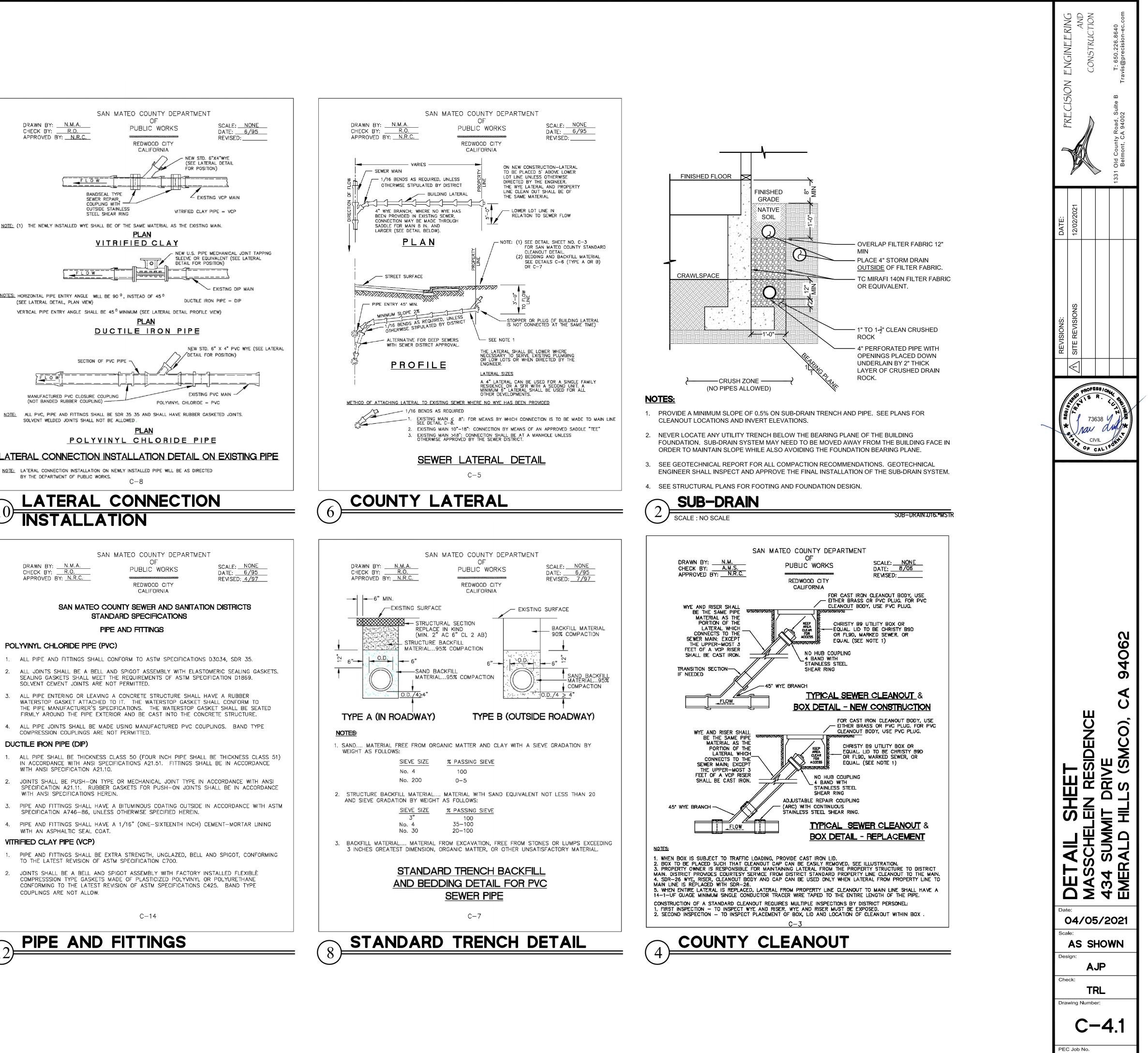




	SAN MATEO COUNTY DEPARTMENT OF DRAWN BY: <u>N.M.A.</u> DUBLIC WORKS SCALE: <u>NONE</u>	Di
	CHECK BY: R.O. PUBLIC WORKS SCALE: NONE APPROVED BY: N.R.C. REVISED: REVISED:	C
	CALIFORNIA SAN MATEO COUNTY SEWER AND SANITATION DISTRICTS	
	STANDARD SPECIFICATIONS	
	GENERAL NOTES	
1.	ALL REFERENCES TO "DISTRICT" IN THESE GENERAL NOTES SHALL MEAN THE APPROPRIATE COUNTY SEWER OR SANITATION DISTRICT.	
2.	THE APPROVAL OF THESE PLANS BY THE DISTRICT SHALL BE INTERPRETED TO MEAN THAT THE SANITARY SEWER DESIGN SHOWN ON THESE PLANS MEETS THE DISTRICT'S STANDARDS. THE DISTRICT'S APPROVAL IN NO WAY GUARANTEES ANY OTHER ASPECT OF THIS PLAN OR ITS ACCURACY RELATIVE TO ACTUAL FIELD CONDITIONS.	<u>NOTE:</u> (1)
3.	THE CONTRACTOR SHALL CONTACT THE DISTRICT AT 363-4765 OR 363-4100 TWO (2) WOKING DAYS IN ADVANCE OF BEGINNING ANY SANITARY SEWER WORK. THE CONTRACTOR SHALL THEREAFTER KEEP THE INSPECTOR FOR THE DISTRICT INFORMED OF HIS SCHEDULE FOR SANITARY SEWER WORK.	
4.	ALL SANITARY SEWER WORK CONSTRUCTED WITHOUT INSPECTION BY THE DISTRICT SHALL BE REMOVED AND RECONSTRUCTED WITH INSPECTION.	NOTES: HOP
5.	THE CONTRACTOR SHALL CONTACT UNDERGROUND SERVICE ALERT FORTY-EIGHT (48) HOURS IN ADVANCE OF BEGINNING ANY WORK.	(SEE VER
6.	THE CONTRACTOR SHALL FIELD VERIFY THE LOCATION OF ALL UTILITIES BEFORE BEGINNING ANY EXCAVATING.	
7.	THE CONTRACTOR SHALL OBTAIN ANY AND ALL PERMITS REQUIRED BY THE COUNTY OR CITY BEFORE BEGINNING ANY SANITARY SEWER WORK.	
8.	UPON THE COMPLETION OF CONSTRUCTION A COMPLETE SET OF REPRODUCIBLE "AS-CONSTRUCTED" PLANS SHALL BE PROVIDED TO THE DISTRICT.	
9.	SANITARY SEWER SERVICE SHALL BE MAINTAINED AT ALL TIMES. THE CONTRACTOR SHALL USE WHATEVER MEANS ARE NECESSARY (E.G. PUMPS, ETC.) TO MAINTAIN THIS SERVICE DURING CONSTRUCTION.	
10.	PRIOR TO COMMENCING ANY SANITARY SEWER WORK IN OFF-SITE EASEMENTS THE CONTRACTOR SHALL PROVIDE THE DISTRICT WITH ADEQUATE EVIDENCE THAT ALL AFFECTED PROPERTY OWNERS (AND TENANTS WHERE APPLICABLE) WERE NOTIFIED WELL IN ADVANCE OF THE DATE WORK IN THESE EASEMENTS WAS TO BEGIN AND THAT THEY HAVE UPDATED THAT NOTICE IN A TIMELY MANNER WHEN THOSE DATES HAVE CHANGED.	NDTE:
	C-13	BY
	GENERAL NOTES	
14		
		-
		D
		Ă

- DUCTILE IRON PIPE (DIP)
- WITH ANSI SPECIFICATION A21.10.
- WITH AN ASPHALTIC SEAL COAT. VITRIFIED CLAY PIPE (VCP)
- COUPLINGS ARE NOT ALLOW.





PEC 21-012

ATTACHMENT G



COUNTY OF SAN MATEO - PLANNING AND BUILDING DEPARTMENT

ISA Certified Arborist # WE-5476A - ISA Qualified Tree Risk Assessor

ASCA Registered Consulting Arborist #516

2085 Hayes Street, Suite 10• San Francisco, CA 94117• Phone: 415/846-0190 • E-Mail: ellyn.shea@sbcglobal.net

Laryssa Stecyk Broadway Design Build 1721 Broadway Suite 201 Oakland CA 94612

RE: 434 Summit Drive, Emerald Hills, CA

February 3, 2021

Assignment

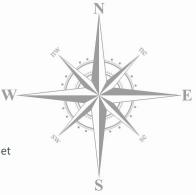
- Review San Mateo County tree ordinances pertaining to protected tree status, tree protection and removal as related to development.
- Site visit to 434 Emerald Hills to assess protected trees and gather the information required by San Mateo County ordinance.
- Review development plans for 434 Summit Drive dated January 26, 2021.
- Provide a written report that can serve as a tree protection plan and to support a removal permit application as part of a Planning submittal.

Background

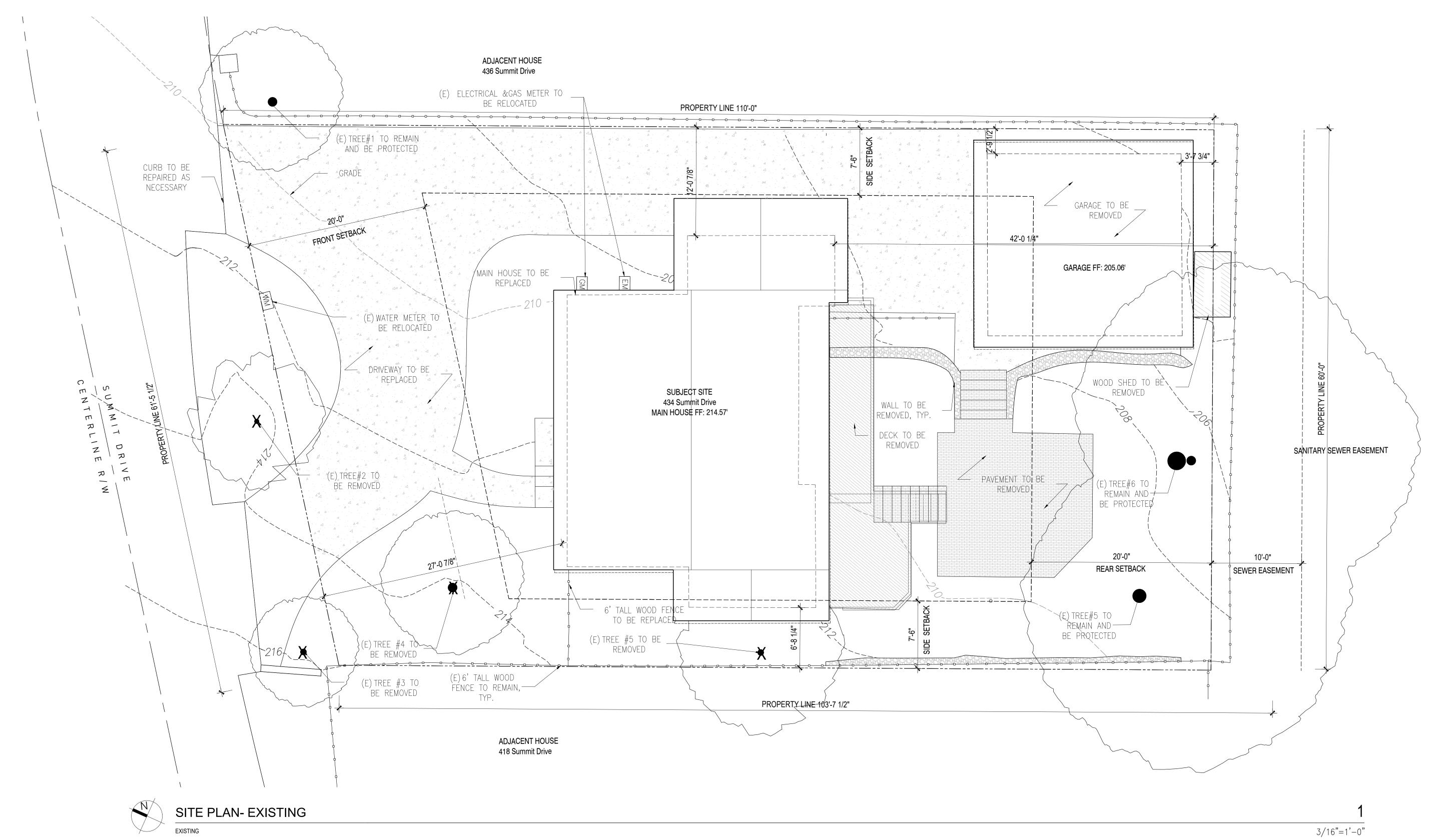
Broadway Design Build contacted me to provide an arborist report for proposed development at 434 Summit Drive as required by San Mateo County. I visited the site on January 11, 2021. Two site plans have been included in this report – Existing Conditions and Proposed.

Observations – Summary

- Seven trees were considered, six on the subject property and one on a neighboring property.
- All trees are protected according to the Significant Tree ordinance of San Mateo County, because the property is an RH/DR Zone District, and the trunk circumferences exceed 19 inches, measured at 4.5 feet from the ground.
- Four trees are to be removed either due to poor health or proximity to proposed development.
- Three trees are to be preserved.



Tree Number	Circumference at 54 inches (in inches)	Diameter at 54 inches (in inches)	Species	Height (feet)	Tree Type	Condition	Suitability for Preservation	Protected Status	Impacts	Retain and Protect	Remove Tree	Reason for removal
								_	Planting and landscaping			
1	10.0	15.0	Sequoia sempervirens, Coast Redwood	25	Conifer	Good	Good	Significant Tree	within dripline - possible root loss/damage	х		
	49.9	15.9	Quercus coccinea,	25		Good	G000		Within footprint of proposed	X		Too close to proposed
2	25.1	8.0	Scarlet Oak	25			Good	Tree	development		x	development
		0.0	Sequoia sempervirens,			(401114110)			Within footprint of proposed		~	Nearly dead, too close to
3	34.5	11.0	Coast Redwood	25	Conifer	Poor	Poor	Tree	development		х	proposed development
4	53.4	17.0	Sequoia sempervirens, Coast Redwood	40	Conifer	Poor	Poor	Significant Tree	Planting and pavement replacement within dripline - possible root loss/damage		x	Nearly dead
									Foundation excavation within			Too close to proposed
			Quercus agrifolia, Coast		Evergreen			-	6xDBH - possible loss of			consruction-poor structure
5	31.4	10.0	Live Oak	35	Hardwood	Fair	Poor	Tree	structural roots		х	with low live crown ratio
6	65.9		Quercus agrifolia, Coast Live Oak	40	Evergreen Hardwood	Fair	Good	Significant Tree	No construction within dripline. Protect from storing/staging only.	x		
7	89.2	28.4	Quercus agrifolia, Coast Live Oak		Evergreen Hardwood	Fair	Good	Significant Tree	Excavation for deck, seatwall at edge of dripline. Landscaping within dripline including low-water lawn	x		





1. SEE L400 FOR TREE INVENTORY 2. SEE A001 FOR PARCEL INFORMATION

SAW www.s-a-works.com //////// DANIEL BLAU SPIEGEL C34488

MASSCHELEIN RESIDENCE

434 SUMMIT DRIVE EMERALD HILLS, CA 94062

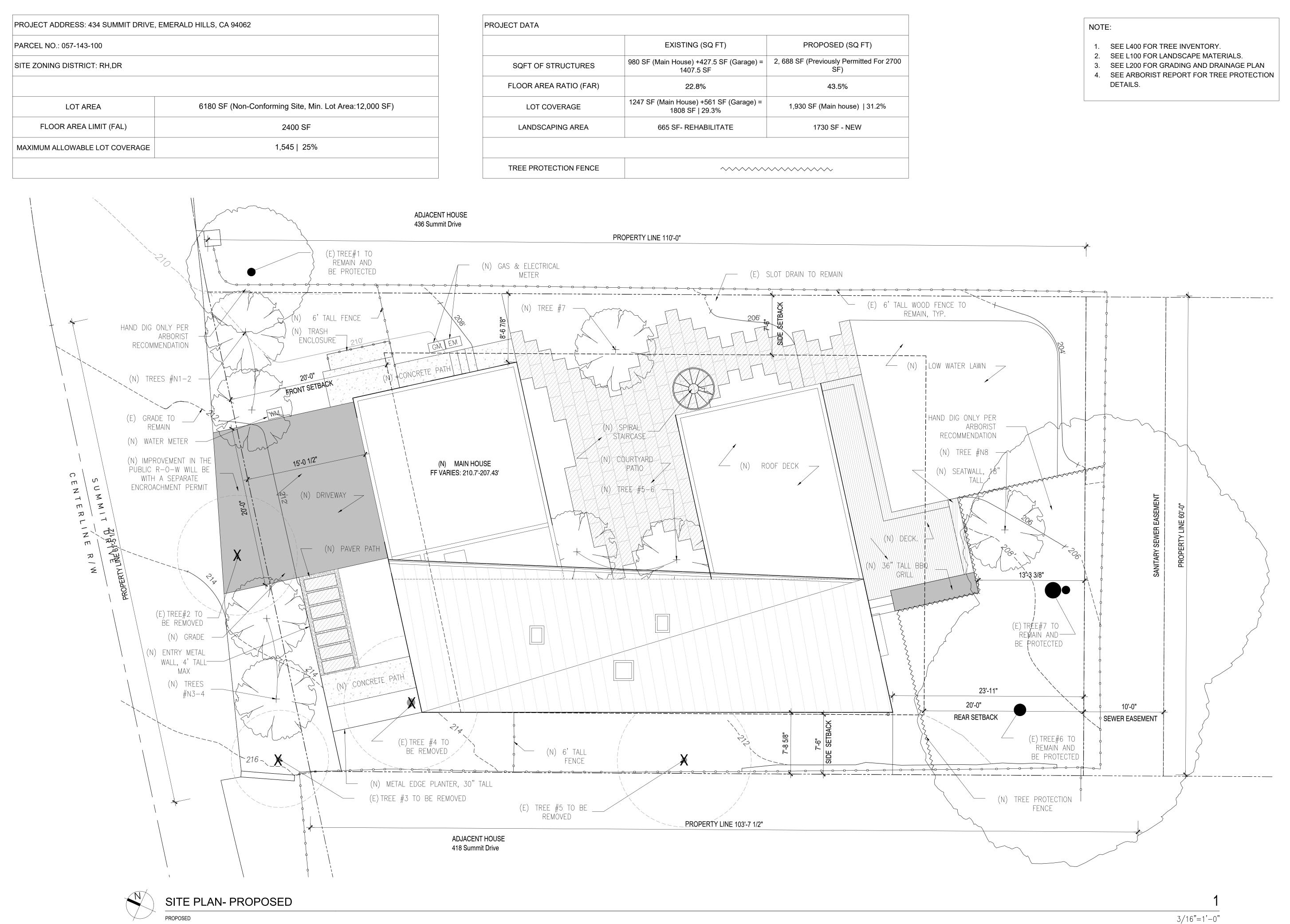
PLANNING PERMIT SET

SITE PLAN - EXISTING

Date: Drawn By: Checked By:

January 26, 2021 SL DS





PROJECT DATA					
	EXISTING (SQ FT)	PROPOSED (SQ FT)			
SQFT OF STRUCTURES	980 SF (Main House) +427.5 SF (Garage) = 1407.5 SF	2, 688 SF (Previously Permitted For 2700 SF)			
FLOOR AREA RATIO (FAR)	22.8%	43.5%			
LOT COVERAGE	1247 SF (Main House) +561 SF (Garage) = 1808 SF 29.3%	1,930 SF (Main house) 31.2%			
LANDSCAPING AREA	665 SF- REHABILITATE	1730 SF - NEW			
TREE PROTECTION FENCE	~~~~~~~~~~~~~~~~~~~~~~~~~~~~~~~~~~~~~~~				





SAW

MASSCHELEIN RESIDENCE

434 SUMMIT DRIVE EMERALD HILLS, CA 94062

PLANNING PERMIT SET

SITE PLAN - PROPOSED

Date: Drawn By: Checked By:

January 26, 2021 SL DS

A001 3/16" = 1'-0" Scale:

ISA Certified Arborist # WE-5476A - ISA Qualified Tree Risk Assessor

ASCA Registered Consulting Arborist #516

2085 Hayes Street, Suite 10• San Francisco, CA 94117• Phone: 415/846-0190 • E-Mail: ellyn.shea@sbcglobal.net

Tree Removal information:

Method of marking trees to be removed: Pending County approval, I recommend that the trees to be removed be marked with a bright-colored ribbon tied around the trunk.

Method of removal: Pending County approval, trees are to be removed prior to construction in compliance with local ordinance, OSHA regulations and current ANSI Z 133 safety standards.

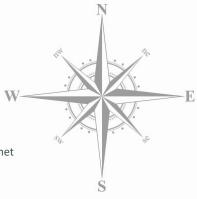
Replacement planting: Information regarding replacement planting is included with the landscaping plan.

Trees 2 and 3





Tree 2, on the left, is proposed for removal because it is in the footprint of the new driveway. Tree 3, on the right, is nearly dead and too close to proposed landscape improvements to be able to survive impacts of construction.



ISA Certified Arborist # WE-5476A - ISA Qualified Tree Risk Assessor

ASCA Registered Consulting Arborist #516

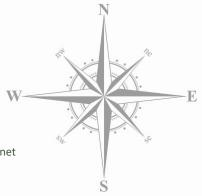
2085 Hayes Street, Suite 10• San Francisco, CA 94117• Phone: 415/846-0190 • E-Mail: ellyn.shea@sbcglobal.net

Trees 4 and 5



Tree 4, on the left is in very poor health and too close to proposed development to survive impacts of construction. Foundation excavation would take place within 3 times the trunk diameter, as shown on the plans, negatively impacting tree stability. The tree has poor suitability for preservation and should be removed.

Tree 5, on the right, has very low live crown ratio (LCR), meaning that the ratio of the live crown height to total tree height is under 50%, creating a top-heavy tree that is more likely to fail than a tree with a higher LCR. In addition, foundation excavation would take place within 3 times the trunk diameter and negatively impact tree stability. The tree has poor suitability for preservation and should be removed.



ISA Certified Arborist # WE-5476A - ISA Qualified Tree Risk Assessor

ASCA Registered Consulting Arborist #516

2085 Hayes Street, Suite 10• San Francisco, CA 94117• Phone: 415/846-0190 • E-Mail: ellyn.shea@sbcglobal.net

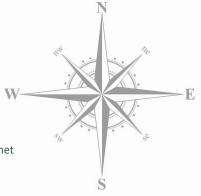
Tree protection plan – Tree 1

Tree 1 is adjacent to the existing driveway. This existing driveway is proposed to be removed and turned into a landscaped area. The potential impacts to the tree are root loss or damage, or damage to the lower branches. The property line fence protects the trunk from inadvertent damage. Protection recommendations are detailed below:

- Install tree protection fencing at the dripline prior to commencement of the project, for the duration of the project. The ordinance specifies 5-foot-tall orange plastic fencing supported by poles pounded into the ground. For this tree, while the driveway remains, I would recommend that the poles be supported by an appropriate concrete grade level base instead, if approved by the County. The fencing poles can be pounded into the ground once the driveway is removed.
- Note that although the ordinance calls for plastic fencing, chain link fencing is sturdier and more difficult to inadvertently breach.



- When work takes place within the dripline:
 - Lower branches may be tied out of the way to prevent inadvertent damage. Pruning lower branches should be done with permission from the adjacent property owner and performed by a qualified ISA Certified Arborist. Do not prune more than necessary to prevent branch damage.
 - Hand-dig only within the dripline. No self-propelled equipment or rototilling.
 - Contractors shall not clean any tools, forms or equipment within the dripline.
 - Do not store materials or equipment within the dripline. If temporary storing or staging must be done on exposed soil during the landscaping phase, install a root buffer to protect soil as follows: The buffer shall consist of secured geotextile material covering the area to be protected. Cover the geotextile material with 4 to 6 inches of clean wood chips (2-inch unpainted, untreated wood chips or approved equal). Securely install 3/4-inch plywood over the wood chips. The root buffer shall be installed and removed without wheeled equipment touching exposed soil. This may mean some or all of the work is done by hand. However, existing pavement serves as a root buffer, so preserve existing pavement as long as needed.
- Do not prune roots over 2 inches in diameter or large masses of roots without inspection by a certified arborist or registered forester prior to cutting. Any root cutting shall be undertaken by an arborist or forester and documented. Roots to be cut shall be severed cleanly with a sharp tool. A tree protection verification letter from the certified arborist shall be submitted to the Planning Department within 5 business days from site inspection following root cutting.



ISA Certified Arborist # WE-5476A - ISA Qualified Tree Risk Assessor

ASCA Registered Consulting Arborist #516

2085 Hayes Street, Suite 10• San Francisco, CA 94117• Phone: 415/846-0190 • E-Mail: ellyn.shea@sbcglobal.net

Tree Protection Plan: Trees 6 and 7

Garage demo and landscaping work is proposed to take place near the edge of the dripline for tree 6, including excavation for a seating wall, deck and low-water lawn, and a tree planting. Potential impacts primarily include root loss or damage. Tree 7 does not have work proposed within the dripline, but soil should be protected from compaction. Tree protection details are noted below:

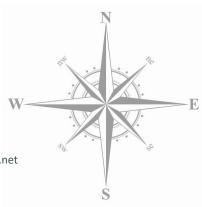
- Install tree protection fencing at the dripline prior to commencement of the project, for the duration of the project. The ordinance specifies 5-foot-tall orange plastic fencing supported by poles pounded into the ground.
- Note that although the ordinance calls for plastic fencing, chain link fencing is sturdier and more difficult to inadvertently breach.
- When work takes place within the dripline:
 - Hand-dig only within the dripline. No self-propelled equipment or rototilling.
 - Contractors shall not clean any tools, forms or equipment within the dripline.
 - Do not store materials or equipment within the dripline. If temporary storing or staging must be done on exposed soil during the landscaping phase, install a root buffer to protect soil as follows: The buffer shall consist of secured geotextile material covering the area to be protected. Cover the geotextile material with 4 to 6 inches of clean wood chips (2-inch unpainted, untreated wood chips or approved equal). Securely install 3/4-inch plywood over the wood chips. The root buffer shall be installed and removed without wheeled equipment touching exposed soil. This may mean some or all of the work is done by hand. Existing pavement also serves as a root buffer.
 - Wrap the trunk with straw wattles, orange fence and 2x4 boards in concentric layers to a height of eight feet.

• Do not prune roots over 2 inches in diameter or large masses of roots without inspection by a certified arborist or registered forester prior to cutting. Any root cutting shall be undertaken by

an arborist or forester and documented. Roots to be cut shall be severed cleanly with a sharp tool. A tree protection verification letter from the certified arborist shall be submitted to the Planning Department within 5 business days from site inspection following root cutting.





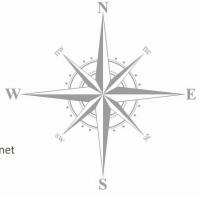


ISA Certified Arborist # WE-5476A - ISA Qualified Tree Risk Assessor

ASCA Registered Consulting Arborist #516

2085 Hayes Street, Suite 10• San Francisco, CA 94117• Phone: 415/846-0190 • E-Mail: ellyn.shea@sbcglobal.net

For all trees to be preserved, note that prior to the issuance of a Building Permit (Including Grading or Demolition Permits), the Planning and Building Department shall complete a pre-construction site inspection, as necessary, to verify that all required tree protection and erosion control measures are in place.



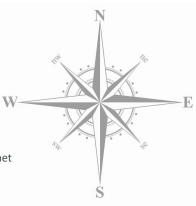
ISA Certified Arborist # WE-5476A - ISA Qualified Tree Risk Assessor

ASCA Registered Consulting Arborist #516

2085 Hayes Street, Suite 10• San Francisco, CA 94117• Phone: 415/846-0190 • E-Mail: ellyn.shea@sbcglobal.net

Assumptions and Limiting Conditions

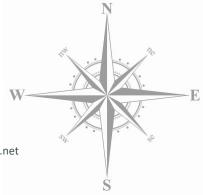
- 1. Any legal description provided to the consultant is assumed to be correct. Title and ownership of all property considered are assumed to be good and marketable. No responsibility is assumed for matters legal in character. Any and all property is appraised or evaluated as though free and clear, under responsible ownership and competent management.
- 2. It is assumed that any property is not in violation of any applicable codes, ordinances, statutes or other governmental regulations.
- Care has been taken to obtain all information from reliable sources. All data has been verified insofar as possible. The consultant can neither guarantee nor be responsible for the accuracy of information provided by others.
- 4. Various diagrams, sketches and photographs in this report are intended as visual aids and are not to scale, unless specifically stated as such on the drawing. These communication tools in no way substitute for nor should be construed as surveys, architectural or engineering drawings.
- 5. Loss or alteration of any part of this report invalidates the entire report.
- 6. Possession of this report or a copy thereof does not imply right of publication or use for any purpose by any other than the person to whom it is addressed, without the prior written or verbal consent of the consultant.
- 7. This report is confidential and to be distributed only to the individual or entity to whom it is addressed. Any or all of the contents of this report may be conveyed to another party only with the express prior written or verbal consent of the consultant. Such limitations apply to the original report, a copy, facsimile, scanned image or digital version thereof.
- 8. This report represents the opinion of the consultant. In no way is the consultant's fee contingent upon a stipulated result, the occurrence of a subsequent event, nor upon any finding to be reported.
- The consultant shall not be required to give testimony or to attend court by reason of this report unless subsequent contractual arrangements are made, including payment of an additional fee for such services as described in the fee schedule, an agreement or a contract.
- 10. Information contained in this report reflects observations made only to those items described and only reflects the condition of those items at the time of the site visit. Furthermore, the inspection is limited to visual examination of items and elements at the site, unless expressly stated otherwise. There is no expressed or implied warranty or guarantee that problems or deficiencies of the plants or property inspected may not arise in the future.



ISA Certified Arborist # WE-5476A - ISA Qualified Tree Risk Assessor

ASCA Registered Consulting Arborist #516

2085 Hayes Street, Suite 10• San Francisco, CA 94117• Phone: 415/846-0190 • E-Mail: ellyn.shea@sbcglobal.net



Disclosure Statement

Arborists are tree specialists who use their education, knowledge, training, and experience to examine trees, recommend measures to enhance the beauty and health of trees, and attempt to reduce the risk of living near trees. Clients may choose to accept or disregard the recommendations of the arborist, or to seek additional advice.

Arborists cannot detect every condition that could possibly lead to the structural failure of a tree. Trees are living organisms that fail in ways we do not fully understand. Conditions are often hidden within trees and below ground. Arborists cannot guarantee that a tree will be healthy or safe under all circumstances, or for a specified period of time. Likewise, remedial treatments, like any medicine, cannot be guaranteed.

Treatment, pruning, and removal of trees may involve considerations beyond the scope of the arborist's services such as property boundaries, property ownership, site lines, disputes between neighbors, and other issues. An arborist cannot take such considerations into account unless complete and accurate information is disclosed to the arborist. An arborist should then be expected to reasonably rely upon the completeness and accuracy of the information provided.

Trees can be managed, but they cannot be controlled. To live near trees is to accept some degree of risk. The only way to eliminate all risk associated with trees is to eliminate the trees.

dba Garden Guidance LLC

ISA Certified Arborist # WE-5476A - ISA Qualified Tree Risk Assessor

ASCA Registered Consulting Arborist #516

2085 Hayes Street, Suite 10• San Francisco, CA 94117• Phone: 415/846-0190 • E-Mail: ellyn.shea@sbcglobal.net

Certification of Performance

I, Ellyn Shea, Certify:

- That I have personally inspected the trees and/ or property evaluated in this report. I have stated my findings accurately, insofar as the limitations of my Assignment and within the extent and context identified by this report;
- That I have no current or prospective interest in the vegetation or any real estate that is the subject of this report, and have no personal interest or bias with respect to the parties involved;
- That the analysis, opinions and conclusions stated herein are my own and are based on current scientific procedures and facts and according to commonly accepted arboricultural practices;
- That no significant professional assistance was provided, except as indicated by the inclusion of another professional report within this report;
- That my compensation is not contingent upon the reporting of a predetermined conclusion that favors the cause of the client or any other party.
- I am a member in good standing, Certified Arborist (#WE-5476A), and a Qualified Tree Risk Assessor with the International Society of Arboriculture, and a Registered Consulting Arborist (#516) with the American Society of Consulting Arborists.

I have attained professional training in all areas of knowledge asserted through this report by completing relevant college courses, routinely attending pertinent professional conferences and by reading current research from professional journals, books and other media.

I have rendered professional services in a full-time capacity in the field of horticulture and arboriculture for more than 20 years.

Signature:

Date: 2/3/21

ATTACHMENT H



COUNTY OF SAN MATEO - PLANNING AND BUILDING DEPARTMENT

San Mateo County

Application for a Zoning Nonconformity Use Permit

Planning and Building Department

455 County Center, 2nd Floor, Redwood City, CA 94063 Mail Drop: PLN 122 • TEL (650) 363-4161 • FAX (650) 363-4849

Applicant's Name :

Primary Permit #:

Companion Page

1. Instructions

Please fill out the general Planning Permit Application Form and this form when applying for a Zoning Nonconformity Use Permit. You must also submit all items indicated on the checklist found on the reverse side of the Planning Permit Application Form, and, if applicable, a copy of a building permit or Assessor's records indicating that your nonconforming structure was built legally.

2. Project Information

This application is for:

- **Expansion** of a legal, nonconforming structure on a standard-sized parcel.
- **Expansion** of a legal, nonconforming structure on a substandard parcel.
- □ New nonconforming structure on a substandard parcel.
- □ New conforming structure on a substandard parcel per Zoning Regulations Section 6133.3(b).

Zoning:	_ Existing nonconformity:					
Parcel size:	Proposed nonconformity:					

3. Required Findings

To approve this application, the County must determine that this project complies with all applicable regulations including the following specifically required finding:

1. That the establishment, maintenance and/or conducting of the use will not, under the circumstances of the particular case, be detrimental to the public welfare or injurious to property or improvements in the neighborhood.

The County must make four additional findings for projects involving substandard parcels:

- 2. The proposed development is proportioned to the size of the parcel on which it is being built.
- 3. All opportunities to acquire additional contiguous land have been investigated.
- 4. The proposed development is as nearly in conformance with the zoning regulations currently in effect as is reasonably possible.
- 5. Use permit approval does not constitute a granting of special privileges.

Write a brief statement in which you present evidence to support the required findings.

This non-conforming property, which is half the size of the minimum conforming lot, has an existing main house that encroaches into the side yard setbacks by 58 SF and a separate garage structure that encroaches 350 SF into the rear and side yard setbacks, requiring a long concrete driveway. By removing the non-conforming garage and relocating the parking closer to the street within the new residence, a significant portion of the property can be given back to the natural landscape, while significantly improving compliance with the existing setbacks. The proposed structure would minimize the overall encroachment from 408 SF to 177 SF over the front and side yard setbacks. The total impervious surface coverage would be reduced from 3,565 SF to 2,803 SF, creating a more environmentally-sustainable project. The new residence would also reduce the lot coverage from 29.3% to 28% with a Floor Area of 2,688 SF. While this proposed square footage requires additional approval above the 2,400 SF limit, it remains smaller than a previously approved plan for the lot, which allowed a 2,769 SF structure for the previous homeowner.

434 Summit Narrative

Basis for variance

- The lot is half the size of a minimum conforming lot
- We purchased the property with approved plans from 2018 that were allowed FAR, square footage and setback variances
- The property line is set in from the street line
- Total setback impingement is going from the current area coverage of [X%] to a proposed area coverage of [Y%] area coverage

Reasons for encroachment on setback

- To create more greenspace in the backyard on a very small lot
- To impose less on neighbours (less intrusion into their backyard line of sight)
- To site the home upslope in order to best take advantage of views
- To allow for a contemporary and thoughtful building form
- To align building front facade to the edge of street for better frontage as the current property is set back from the street line
- To create a way to get up the upper deck from the ground floor (spiral staircase)

Additional considerations

- We are removing the tall garage structure that is outside of the setback encroaching on the neighbor and replacing it with greenscape thereby reducing setback encroachment as well as impervious surface
- We are opening the view for neighbors from the previously approved plans
- We are converting a significant amount of impervious surface to pervious surface in removing the concrete driveway and adding lawn and orchard space
- The massing of our proposed structure is unimposing from all angles in relationship to the street and neighbors
- Existing property to be demolished is currently in violation of rear and side setbacks and we will be reducing the total amount of setback encroachment
- Many other ELH projects have had multiple variances approved

ATTACHMENT



COUNTY OF SAN MATEO - PLANNING AND BUILDING DEPARTMENT

October 6, 2021

Dan Spiegel 2325 3rd Street, Suite No. 216 San Francisco, CA 94107

SUBJECT: Emerald Lake Hills Design Review and Grading Permit Recommendation 434 Summit Drive, Emerald Lake Hills APN 057-143-100; County File No. PLN 2021-00029

Dear Mr. Spiegel:

At the July 6, 2021 meeting, the Emerald Lake Hills Design Review Officer (DRO) considered your Design Review application for a new 2,688 sq. ft. single-family residence with a new 2-car garage on a non-conforming 6,205 sq. ft. parcel. Four significant trees are proposed for removal. The proposal requires a Grading Permit for 305 cubic yards of earthwork and a Non-Conforming Use Permit to allow a 15-foot front setback where 20 feet is required, a left side setback of 8 feet 7 inches where 12.5 feet is required, 2,688 sq. ft. of floor area where 2,400 sq. ft. is the maximum, a height of 28 feet 7 inches where 28 is the maximum and 31.2 percent lot coverage where 30 percent is the maximum.

At the hearing, the Design Review Officer (DRO) stated that the proposed house was modern in style and had elements consistent with the design standards which made it compatible with the eclectic mix of houses in Emerald Lake Hills. The project complies with applicable design standards, including Section 6565.15.A (Site Planning) with respect to removal of trees, minimization of changes of topography, and blockage of sunlight. The DRO stated that the facades are well-articulated and are in compliance with Section 6565.15.E (Facades) with well-patterned windows and doors, and the proposed materials are consistent with Section 6565.15.G (Colors and Materials). The design was recommended for approval.

Two emails were received prior to the hearing which stated that the proposed house was too large for the non-conforming subject lot and stated opposition to the requested exceptions. No members of the public spoke at the meeting. The DRO recommended to the applicant that an effort be made to reduce the number of exceptions being requested. The applicant stated that they believed that there were compelling reasons for each exception request and would move forward with the proposal without modification.

The DRO recommended approval of the proposal based on the design review findings and conditions as listed below.



FINDINGS

For the Environmental Review, Find:

1. This project is exempt from environmental review pursuant to the California Environmental Quality Act (CEQA), This project is exempt from environmental review pursuant to the California Environmental Quality Act (CEQA), Section 15303, Class 3, relating to construction of a small structure, including single-family residences in a residential zone.

For the Design Review, Find:

2. After consideration of project plans and public testimony, the DRO found that the proposed house design, as proposed and conditioned on July 6, 2021, is in compliance with the Design Review Standards due to the incorporation of the following: (a) the use of materials and colors is compatible with the natural setting and the immediate area (b) facades are well-articulated and proportional, and (c) the site planning including minimization of tree removal and topography changes are consistent with the standards.

CONDITIONS OF APPROVAL

Current Planning Section

- 1. The project shall be constructed in compliance with the plans once approved by the Planning Commission. Any changes or revisions to the approved plans shall be submitted for review by the Community Development Director to determine if they are in substantial compliance with the approved plans, prior to being incorporated into the building plans. Adjustments to the design of the project may be approved by the Design Review Officer if they are consistent with the intent of and are in substantial conformance with this approval. Adjustments to the design during the building permit stage may result in the assessment of additional plan resubmittal or revision fees. Alternatively, the Design Review Officer may refer consideration of the adjustments, if they are deemed to be major, to a new Emerald Lake Hills Design Review public hearing which requires payment of an additional fee of \$1,500.
- 2. Four significant trees (Trees 2-5) as shown on plans dated April 1, 2021 are approved for removal. Trees designated to remain shall be protected from damage during construction. Any additional tree removal is subject to the San Mateo County Tree Ordinance and will require a separate permit for removal.
- 3. The applicant shall plant four (15-gallon) replacement trees, two of which shall be oaks, prior to final approval of the building permit. The applicant shall provide photographs to the Design Review Officer to verify adherence to this condition prior to a final building permit sign-off by the Current Planning Section.

- 4. The approved exterior colors and materials shall be verified prior to final approval of the building permit. The applicant shall provide photographs to the Design Review Officer to verify adherence to this condition prior to final Planning approval of the building permit.
- 5. Prior to the Current Planning Section approval of the building permit application, the applicant shall also have the licensed land surveyor or engineer indicate on the construction plans: (1) the natural grade elevations at the significant corners (at least four) of the footprint of the proposed structure on the submitted site plan, and (2) the elevations of proposed finished grades. In addition, (1) the natural grade elevations at the significant corners of the proposed structure, (2) the finished floor elevations, (3) the topmost elevation of the roof, and (4) the garage slab elevation must be shown on the plan, elevations, and cross-section (if one is provided).
- 6. Once the building is under construction, prior to the below floor framing inspection or the pouring of the concrete slab (as the case may be) for the lowest floor(s), the applicant shall provide to the Building Inspection Section a letter from the licensed land surveyor or engineer certifying that the lowest floor height, as constructed, is equal to the elevation specified for that floor in the approved plans. Similarly, certifications on the garage slab and the topmost elevation of the roof are required.
- 7. If the actual floor height, garage slab, or roof height, as constructed, is different than the elevation specified in the plans, then the applicant shall cease all construction and no additional inspections shall be approved until a revised set of plans is submitted to and subsequently approved by both the Building Official and the Community Development Director.
- 8. The applicant shall adhere to all requirements of the Building Inspection Section, the Department of Public Works, and the County Fire Department.
- 9. No site disturbance shall occur, including any grading or tree/vegetation removal, until a building permit has been issued.
- 10. To reduce the impact of construction activities on neighboring properties, comply with the following:
 - a. All debris shall be contained on-site; a dumpster or trash bin shall be provided on-site during construction to prevent debris from blowing onto adjacent properties. The applicant shall monitor the site to ensure that trash is picked up and appropriately disposed of daily.
 - b. The applicant shall remove all construction equipment from the site upon completion of the use and/or need of each piece of equipment which shall include but not be limited to tractors, back hoes, cement mixers, etc.

- c. The applicant shall ensure that no construction-related vehicles impede through traffic along the right-of-way on Summit Drive. All construction vehicles shall be parked on-site outside the public right-of-way or in locations which do not impede safe access on Summit Drive. There shall be no storage of construction vehicles in the public right-of-way.
- 11. Noise sources associated with demolition, construction, repair, remodeling, or grading of any real property shall be limited to the hours from 7:00 a.m. to 6:00 p.m., weekdays, and 9:00 a.m. to 5:00 p.m., Saturdays. Said activities are prohibited on Sundays, Thanksgiving, and Christmas (San Mateo Ordinance Code Section 4.88.360).
- 12. All new power and telephone utility lines from the street or nearest existing utility pole to the main dwelling and/or any other structure on the property shall be placed underground.
- 13. The property owner shall adhere to the San Mateo Countywide Stormwater Pollution Prevention Program "General Construction and Site Supervision Guidelines" including, but not limited to, the following:
 - a. Delineation with field markers of clearing limits, easements, setbacks, sensitive or critical areas, buffer zones, trees, and drainage courses within the vicinity of areas to be disturbed by construction and/or grading.
 - b. Protection of adjacent properties and undisturbed areas from construction impacts using vegetative buffer strips, sediment barriers or filters, dikes, mulching, or other measures as appropriate.
 - c. Performing clearing and earth-moving activities only during dry weather.
 - d. Stabilization of all denuded areas and maintenance of erosion control measures continuously between October 1 and April 30.
 - e. Storage, handling, and disposal of construction materials and wastes properly, so as to prevent their contact with stormwater.
 - f. Control and prevention of the discharge of all potential pollutants, including pavement cutting wastes, paints, concrete, petroleum products, chemicals, wash water or sediments, and non-stormwater discharges, to storm drains and watercourses.
 - g. Use of sediment controls or filtration to remove sediment when dewatering site and obtain all necessary permits.
 - h. Avoiding cleaning, fueling, or maintaining vehicles on-site, except in a designated area where wash water is contained and treated.

- i. Limiting and timing application of pesticides and fertilizers to prevent polluted runoff.
- j. Limiting construction access routes and stabilization of designated access points.
- k. Avoiding tracking dirt or other materials off-site; cleaning off-site paved areas and sidewalks using dry sweeping methods.
- I. Training and providing instruction to all employees and subcontractors regarding the Watershed Protection Maintenance Standards and construction Best Management Practices.
- m. Additional Best Management Practices in addition to those shown on the plans may be required by the Building Inspector to maintain effective stormwater management during construction activities. Any water leaving the site shall be clear and running slowly at all times.
- n. Failure to install or maintain these measures will result in stoppage of construction until the corrections have been made and fees paid for staff enforcement time.

Water Efficient Landscape Ordinance (WELO)

14. The project is subject to compliance to the Water Efficient Landscape Ordinance (WELO): <u>http://planning.smcgov.org/documents/water-efficient-landscape-ordinance-welo</u>.

Building Inspection Section

- 15. A building permit is required.
- 16. Prior to the issuance of the building permit, the applicant shall have prepared, by a registered civil engineer, a drainage analysis of the proposed project and submit it to the Drainage Section for review and approval. The drainage analysis shall consist of a written narrative and a plan. The flow of the stormwater onto, over, and off of the property shall be detailed on the plan and shall include adjacent lands as appropriate to clearly depict the pattern of flow. The analysis shall detail the measures necessary to certify adequate drainage. Post-development flows and velocities shall not exceed those that existed in the pre-developed state. Recommended measures shall be designed and included in the improvement plans and submitted to the Drainage Section for review and approval.

County Fire Department

- 17. Fire Department access shall be to within 150 feet of all exterior portions of the facility and all portions of the exterior walls of the first story of the buildings as measured by an approved access route around the exterior of the building or facility. Access shall be a minimum of 20 feet wide, all weather capability, and able to support a fire apparatus weighing 75,000 lbs. Where a fire hydrant is located in the access, a minimum of 26 feet is required for a minimum of 20 feet on each side of the hydrant. This access shall be provided from a publicly maintained road to the property. Grades over 15 percent shall be paved and no grade shall be over 20 percent. When gravel roads are used, it shall be class 2 base or equivalent compacted to 95 percent. Gravel road access shall be certified by an engineer as to the material thickness, compaction, all weather capability, and weight it will support.
- 18. All buildings that have a street address shall have the number of that address on the building, mailbox, or other type of sign at the driveway entrance in such a manner that the number is easily and clearly visible from either direction of travel from the street. New residential buildings shall have internally illuminated address numbers contrasting with the background so as to be seen from the public way fronting the building. Residential address numbers shall be at least six feet above the finished surface of the driveway. An address sign shall be placed at each break of the road where deemed applicable by the San Mateo County Fire Department. Numerals shall be contrasting in color to their background and shall be no less than 4 inches in height, and have a minimum 1/2-inch stroke. Remote signage shall be a 6-inch x 18-inch green reflective metal sign.
- 19. A fire flow of 500 gpm for 2 hours with a 20-psi residual operating pressure must be available as specified by additional project conditions to the project site. The applicant shall provide documentation including hydrant location, main size, and fire flow report at the building permit application stage. Inspection required prior to Fire's final approval of the building permit or before combustibles are brought on site
- 20. Maintain around and adjacent to such buildings or structures a fuel break/firebreak made by removing and clearing away flammable vegetation for a distance of not less than 30 feet and up to 100 feet around the perimeter of all structures, or to the property line, if the property line is less than 30 feet from any structure.
- 21. All roof assemblies in Very high Fire Hazard Severity Zones shall have a minimum CLASS-A fire resistive rating and be installed in accordance with the manufacturer's specifications and current California Building and Residential Codes.
- 22. Smoke alarms and carbon monoxide detectors shall be installed in accordance with the California Building and Residential Codes. This includes the requirement for hardwired, interconnected detectors equipped with battery backup and placement in each sleeping room in addition to the corridors and on each level of the residence.

- 23. An approved Automatic Fire Sprinkler System meeting the requirements of NFPA-13D shall be required to be installed for your project. Plans shall be submitted to the San Mateo County Building Department for review and approval by the authority having jurisdiction.
- 24. A statement that the building will be equipped and protected by automatic fire sprinklers must appear on the title page of the building plans.
- 25. An interior and exterior audible alarm activated by automatic fire sprinkler system water flow shall be required to be installed in all residential systems. All hardware must be included on the submitted sprinkler plans.
- 26. This project is located in a wildland urban interface area. Roofing, attic ventilation, exterior walls, windows, exterior doors, decking, floors, and underfloor protection to meet CRC R327 or CBC Chapter 7A requirements.

Department of Public Works

- 27. Prior to the issuance of the building permit, the applicant shall submit a driveway "Plan and Profile," to the Department of Public Works, showing the driveway access to the parcel (garage slab) complying with County Standards for driveway slopes (not to exceed 20 percent) and to County Standards for driveways (at the property line) being the same elevation as the center of the access roadway. When appropriate, as determined by the Department of Public Works, this plan and profile shall be prepared from elevations and alignment shown on the roadway improvement plans. The driveway plan shall also include and show specific provisions and details for both the existing and the proposed drainage patterns and drainage facilities.
- 28. No proposed construction work within the County right-of-way shall begin until County requirements for the issuance of an encroachment permit, including review of the plans, have been met and an encroachment permit issued. Applicant shall contact a Department of Public Works Inspector 48 hours prior to commencing work in the right-of-way.
- 29. Prior to the issuance of the Building Permit, the applicant will be required to provide payment of "roadway mitigation fees" based on the square footage (assessable space) of the proposed building per Ordinance No. 3277.

A decision on the Design Review Permit, Grading Permit, and Non-Conforming Use Permit will be made by the Planning Commission at a public hearing to be scheduled at a later date. If you have questions or need further information, please contact me at <u>eadams@smcgov.org</u> or 650/363-1828.

ATTACHMENT J



COUNTY OF SAN MATEO - PLANNING AND BUILDING DEPARTMENT

Erica Adams

From:Kelland <kelland@yahoo.com>Sent:Friday, July 2, 2021 3:53 AMTo:Erica AdamsSubject:Reg. Public Hearing File #PLN2021-00029

CAUTION: This email originated from outside of San Mateo County. Unless you recognize the sender's email address and know the content is safe, do not click links, open attachments or reply.

Hi, Erica: We received your Notice of public hearing on July 6 2021 at 2pm again.

reg. File #: PLN2021-00029 434 Summit Dr. Redwood city.

This exact same issue resurfaced again. Please see our comment 3 years ago reg. this property.

The new proposed structure is still way too giant for this tiny lot in this area.

Please don't break the rules for someone's personal pleasure, it's simply not fair to its adjacent neighbors.

It'll be greatly appreciated for your help to preserve the rules and our community.

Thank you.

Kelland

On Tuesday, June 12, 2018, 4:17:54 PM PDT, Erica Adams <eadams@smcgov.org> wrote:

Hello,

Did you have any questions about the project specifically?

Regards,

Erica D. Adams, Planner III

Planning and Building Department

455 County Center, Second Floor

Redwood City, CA 94063

Phone: (650) 363-1828

Fax: (650) 363-4849

From: Kelland [mailto:kelland@yahoo.com]
Sent: Tuesday, June 12, 2018 2:23 AM
To: Erica Adams <eadams@smcgov.org>; Janneth Lujan <JLujan@smcgov.org>; Planning_Commission
<Planning_Commission@smcgov.org>
Subject: Re: Reg. Public hearing on Jun 27, 2018

Hi, Erica and Janneth Lujan

We've received the notice of public hearing regarding File No. PLN2017-00365, 434 Summit Dr.

The new application (N)402+(N)257+(N)1128+(E)985 sq ft building on a 6205 sq ft lot is simply too giant, and violating too many regulations in this area. We just don't think it's appropriate to violate any regulations just by personal pleasure, it's simply not fair to its adjacent neighbors. So please help to preserve the rules and our community.

Thanks.

Kelland

On Thursday, February 1, 2018, 1:53:09 AM PST, Kelland <<u>kelland@yahoo.com</u>> wrote:

Hi, Erica:

Thank you for sending us the notice of public hearing. I'm afraid, due to our schedule, we can't attend the hearing on that day, even thought we see some issues there.

First is the File No. PLN2017-00388, 572 Lakeview.Way

Please do your best to save those 8 significant trees, or at least have them put the same qty. and will be the similar size trees back on their lot to preserve the traditional environment of our community.

The second one File No. PLN2017-00365, 434 Summit Dr.

This is a very small lot, much smaller than its adjacent lots. The current structure with the 2 car garage is already on, if it's not inside, its side setback, and is already 2 story high at 436 Summit Dr. side. The new proposed structure on such a small lot with the new 1138 sq. ft.2nd floor addition will be easily recognized as a giant 3 story urban town house like structure with almost zero setback from the street, esp. when it is sitting much closer than the required 20', 18'-2" to be exact, to the street.

We believe the current 25% allowance is very generous already in this low density hill side environment. This new proposed structure will be violating too many current regulations, and will be encroaching to it adjacent neighbors' privacy and rights.

Best Regards

Kelland

Erica Adams

From:	David Ross <ross@gnac.com></ross@gnac.com>
Sent:	Thursday, October 14, 2021 8:35 AM
То:	Erica Adams
Subject:	434 Summit - Neighbor Support Letter
Attachments:	434 Summit - Neighbor Letter -211014.docx

CAUTION: This email originated from outside of San Mateo County. Unless you recognize the sender's email address and know the content is safe, do not click links, open attachments or reply.

Hi Erica,

Attached is a letter of support for the proposed remodel at 434 Summit Dr, Emerald Hills, CA. Let me know if you have any questions or concerns.

Thanks David Ross 650 369 1375 To whom it may concern,

I am writing this letter in support of the proposed new construction at 434 Summit Drive.

I live next door to this proposed development at 418 Summit Drive and we share a fence. I recently reviewed the proposal including the plans, elevations, renderings and exceptions that are being requested. I am in full support of this proposal and I understand why exceptions have been requested given they have a very small lot to work with. Unlike my house, their property line is setback so it makes sense to me that they are asking for a variance. They also have the smallest lot in the immediate area by far so I see no issue with the exception.

It's clear the home has been designed to work with the topography and is using a color palette in-line with the surrounding homes. It is a substantially better design than the previous proposal for a two story, Mediterranean box home. I really appreciate that the owners have taken their direct neighbors into consideration as we will be most affected by the new construction.

In closing, I am happy to have these new neighbors and it's clear they have taken my opinion into consideration. I welcome their development project and look forward to the addition of this beautiful home to our neighborhood.

David Ross

ATTACHMENT K



COUNTY OF SAN MATEO - PLANNING AND BUILDING DEPARTMENT

To provide feedback, please visit the Department's Customer Survey at the following link: <u>http://planning.smcgov.org/survey</u>.

Sincerely,

En Dalem

Erica D. Adams, Design Review Officer

EDA:agv – EDAFF0828_WAN.DOCX

CC: Kate Masschelein and Alexander Lee-Rodgers, Property Owners

Interested parties Gediminas & Christina Ramanauskas-379 Summit Drive ramanauskas.haam@gmail.com Kelland <u>kelland@yahoo.com</u>

434 Summit Narrative

Basis for variance

- The lot is half the size of a minimum conforming lot
- We purchased the property with approved plans from 2018 that were allowed FAR, square footage and setback variances
- The property line is set in from the street line
- Total setback impingement is going from the current area coverage of [X%] to a proposed area coverage of [Y%] area coverage

Reasons for encroachment on setback

- To create more greenspace in the backyard on a very small lot
- To impose less on neighbours (less intrusion into their backyard line of sight)
- To site the home upslope in order to best take advantage of views
- To allow for a contemporary and thoughtful building form
- To align building front facade to the edge of street for better frontage as the current property is set back from the street line
- To create a way to get up the upper deck from the ground floor (spiral staircase)

Additional considerations

- We are removing the tall garage structure that is outside of the setback encroaching on the neighbor and replacing it with greenscape thereby reducing setback encroachment as well as impervious surface
- We are opening the view for neighbors from the previously approved plans
- We are converting a significant amount of impervious surface to pervious surface in removing the concrete driveway and adding lawn and orchard space
- The massing of our proposed structure is unimposing from all angles in relationship to the street and neighbors
- Existing property to be demolished is currently in violation of rear and side setbacks and we will be reducing the total amount of setback encroachment
- Many other ELH projects have had multiple variances approved

Erica Adams

From:	Laryssa Stecyk <laryssa@broadwaydb.com></laryssa@broadwaydb.com>
Sent:	Tuesday, February 1, 2022 4:46 PM
То:	Erica Adams
Cc:	Dan Spiegel; Jeremy Ferguson
Subject:	Fwd: FW: Per my phone call

CAUTION: This email originated from outside of San Mateo County. Unless you recognize the sender's email address and know the content is safe, do not click links, open attachments or reply.

Hi Erica

Please see the correspondence below showing proof of an attempt to acquire the land adjacent to the rear of their property. The neighbors declined.

Thank you Laryssa

×

Laryssa Stecyk

Founder | Broadway Design Build

O: 510-868-0066 **M**: 415-861-9384

www.broadwaydb.com

------ Forwarded message ------From: Masschelein, Kate [ETHUS] <<u>kmassch8@its.jnj.com</u>> Date: Tue, Feb 1, 2022 at 4:06 PM Subject: FW: Per my phone call To: Laryssa Stecyk <<u>laryssa@broadwaydb.com</u>>, Ben Lee-Rodgers <<u>bl307z@gmail.com</u>>

Please forward to Erica.

From: Chantel Fitting <<u>cfitting@gff-law.com</u>>
Sent: Tuesday, February 1, 2022 6:56 PM
To: Masschelein, Kate [ETHUS] <<u>kmassch8@ITS.JNJ.com</u>>
Cc: Justine Vu <<u>jvu@gff-law.com</u>>
Subject: [EXTERNAL] RE: Per my phone call

Sorry. I talked to Jay and we are going to respectfully decline your request. Chantel and Jay

From: Masschelein, Kate [ETHUS] <<u>kmassch8@ITS.JNJ.com</u>>
Sent: Tuesday, February 1, 2022 3:48 PM
To: Chantel Fitting <<u>cfitting@gff-law.com</u>>; jay blundell <<u>jwbnz@icloud.com</u>>
Subject: Per my phone call

Hi Jay and Chantel,

We hope you are both doing well!

We are writing to you regarding the piece of land you own directly to the rear of our property.

We are looking to purchase this land from you. This purchase would bring our lot closer to conforming by adding square footage as we move forward on our house project.

Are you interested in selling us this piece of your land?

Thank you

Kate and Ben