Regional Operations Center (ROC)
\* Doors Open November 2019
\* OES on 1<sup>st</sup> floor & PSC 2<sup>nd</sup>
\* Covid March 3, 2020
\* Redundancy and Security













#### San Mateo County

Population - 767,423 (2019)

Area Covered - 744 Square Miles

OES Staff - 8





A local state of emergency is proclaimed by the County Manager

**EOC** Manages Emergency



#### Local, State and Federal Cooperation

**Board of Supervisors** County Manager FEMA Fire Safe Local Fire and Law Public Safety Communications Sheriff's Office ESB BAUASI

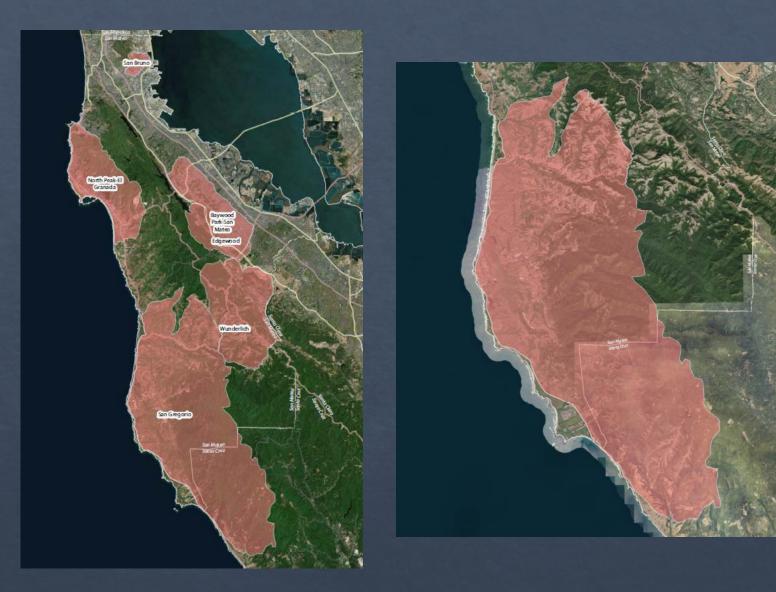
County JIC Cal OES NWS CERT ESC JPA (cities and towns) Parks, DPW and OOS Cal Fire EMA



# Daily Planning

24/7 Coverage Covid and CZU Incidents MJLHMP – BRIC grants Grant Opportunities/PHS Alert Warning System **Remote Cameras** CERT Zonehaven and Evacuation Planning **Debris Flow Planning** Vegetation Management Tsunami/Sirens Weather and PSPS

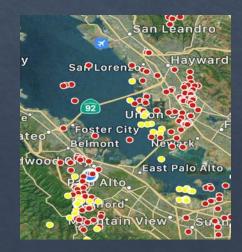




Scientific predictions of fire behavior accurately modeled a massive Fire



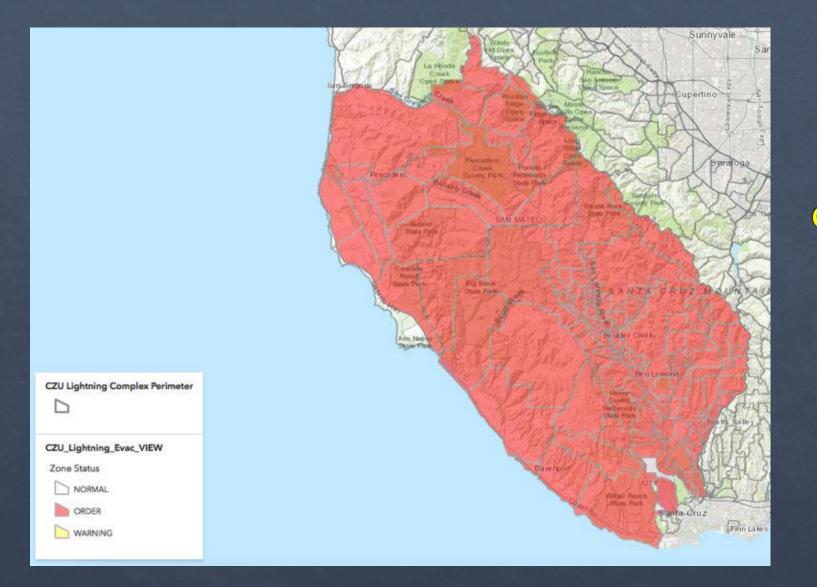






EOC was prepared when lightning sparked fires on August 16<sup>th</sup> 2020





Evacuation orders extended from Pacific ocean to Skyline Boulevard and Sky Londa to Santa Cruz


















#### SMC Alert <u>Several Alerting Tools</u> Text/e-mail Reverse 9-1-1 (TENS) IPAWS/WEA

www.SMCAlert.info







