

North Fair Oaks Community Council

San Mateo County Coordinated Departmental Response



DATE: April 20, 2017

NFOCC MEETING DATE: April 27, 2017

SPECIAL NOTICE/HEARING: 10 days, within 300 feet

VOTE REQUIRED: Majority

TO: Members, North Fair Oaks Community Council

FROM: Planning Staff

SUBJECT: Non-Conforming Use Permit to expand the existing Synapse School

facility, located at 3375 Edison Way, into the existing neighboring buildings at 3355, 3345, and 3425 Edison Way in the unincorporated area of North Fair Oaks. The proposed project includes the request for an off-street parking exception as part of the Non-Conforming Use Permit

to reduce the number of on-site parking spaces from 144 spaces to

127 spaces.

County file number: PLN 2014-00295 (Synapse School)

PROPOSAL

The applicant is seeking a Non-Conforming Use Permit to expand the existing Synapse School facility, located at 3375 Edison Way, into the existing neighboring buildings at 3355, 3345, and 3425 Edison Way in the unincorporated area of North Fair Oaks. The proposed expansion will increase the school facility from a 20,429 sq. ft. building to 71,003 sq. ft. divided between a total of 4 buildings. The proposed project includes the request for an off-street parking exception as part of the Non-Conforming Use Permit to reduce the number of on-site parking spaces from 144 spaces to 127 spaces. Student capacity will increase from the current enrollment of 219 students to 260 students. The school year runs from August to June and operates during the weekday hours of 8:45 a.m. to 3:15 p.m. - 3:45 p.m. The school will remain kindergarten through 8th grade.

RECOMMENDATION

That the North Fair Oaks Community Council provide a recommendation to the Planning Commission on the proposed Non-Conforming Use Permit to expand the existing Synapse School facility, as described in the Proposal Section above.

BACKGROUND

Report Prepared By: Summer Burlison, Project Planner; Telephone: 650/363-1815

Owner: Anthony and Johnny Zanette; 3355 Edison Partners

Applicant: Synapse School, Attention: Karen McCown

Location: 3375, 3355, 3345, and 3425 Edison Way, North Fair Oaks (existing Synapse

School operates at 3375 Edison Way)

APNs: 060-042-260 (3375, 3355, and 3345 Edison Way) and 060-042-240 (3425

Edison Way)

Parcel Size: 1.98 acres and 0.64 acres, respectively

Existing Zoning: Light Industrial/Edison/North Fair Oaks (M-1/Edison/NFO)

General Plan Designation: Industrial Mixed Use

Existing Land Use: Synapse School (3375 Edison Way), existing vacant building formerly used as a storage facility (3345 Edison Way), existing vacant building formerly used as a child recreation center (3355 Edison Way), and existing vacant building formerly used as an office complex (3425 Edison Way)

Water Supply: Existing service provided by California Water Service Company

Sewage Disposal: Existing service provided by Fair Oaks Sewer Maintenance District (being a function of the County Department of Public Works)

Flood Zone: Flood Zone X (areas of minimal flood) pursuant to Federal Emergency Management Agency (FEMA), Flood Insurance Rate Map, Community Panel 06081C0302E, effective October 16, 2012

Environmental Evaluation: An Initial Study and Mitigated Negative Declaration were prepared and circulated for public review from March 30, 2017 to April 18, 2017. No comments were received during the 20-day public review period.

Setting: The project site is located within the densely developed urban community of North Fair Oaks. The project parcels are among a row of developed parcels zoned M-1/Edison/NFO (Light Industrial/Edison/North Fair Oaks). Surrounding uses include the Southern Pacific Railroad Tracks to the adjacent north, with residential development beyond; the Riekes Center (for human enhancement) to the east, with office, research, and technology businesses beyond; a multi-tenant light industrial development to the west, with 5th Avenue and SportsHouse beyond; and single-family residences to the south, across Edison Way.

Chronology:

<u>Date</u> <u>Action</u>

August 18, 2014 - Subject Non-Conforming Use Permit application, PLN 2014-

00295, submitted.

August 26, 2014 - Application deemed Incomplete.

February 17, 2017 - Application deemed Complete.

March 30, 2017 to - Initial Study and Mitigated Negative Declaration issued for a 20-day public review period.

April 27, 2017 - North Fair Oaks Community Council meeting.

May 24, 2017 - Tentative Planning Commission hearing.

DISCUSSION

A. KEY ISSUES

1. Compliance with the General Plan/North Fair Oaks Community Plan

a. General Plan Policies 8.12 (General Plan Land Use Designations for Urban Areas), 8.30 (Infilling), and 8.36 (Uses) seek to adopt the land use designations of the North Fair Oaks Community Plan, encourage infilling of urban areas where infrastructure and services are available, and allow uses in zoning districts that are consistent with the overall land use designation.

According to the North Fair Oaks (NFO) Community Plan, the project parcels are designated Industrial Mixed Use (medium to high density). The primary objective of the Industrial Mixed Use land use category is to preserve and promote job-generating uses while catalyzing reuse of underutilized industrial buildings for commercial activities, including retail and office uses, live/work lofts, and institutional uses such as schools/training and sports facilities.

Zoning for the project parcels is Light Industrial/Edison/North Fair Oaks (M-1/Edison/NFO) which currently does not allow for primary or middle school uses. Since the adoption of the NFO Community Plan in 2011, the County has been completing a phased rezoning of the community's neighborhoods in order to provide consistency between the more recent land use designations identified in the NFO Community Plan and the older zoning designations. The Edison Way corridor zoning update, which includes the project parcels, is expected

to commence in 2018 and is expected to accommodate school uses. Until such time, the existing Synapse School facility is considered a non-conforming use as it was permitted by the County to locate at its current location, 3375 Edison Way, in 2010 under a determination that the school use was compatible with the land uses allowed in the M-1/Edison/NFO Zoning District. Despite the Synapse School being considered a non-conforming use under the Zoning Regulations, the use is consistent with the overall Industrial Mixed Use land use designation.

Furthermore, implementation of the School's expansion will rely on infilling into the existing adjacent vacated buildings, including a former storage facility building at 3345 Edison Way, the former child recreation center building at 3355 Edison Way, and a former office complex building at 3425 Edison Way.

b. General Plan Policy 8.40 (*Parking Requirements*) seeks to ensure minimum on-site parking requirements, and standards are met in order to, among other things, accommodate the parking needs of the development, provide convenient and safe access, and prevent congestion of public streets.

The project includes the request for a reduction in off-street parking spaces as part of the non-conforming use permit. Based on the application of off-street parking standards stipulated in Chapter 3 of the County Zoning Regulations for the four buildings that will be used to accommodate the expanded school, the number of required off-street parking spaces is 144. The existing developed project parcels provide 127 off-street parking spaces, thereby generating a deficiency of 17 parking spaces. Below is a table outlining the required parking per County of San Mateo Zoning Regulations:

	County Zoning Regulations for Off-Street Parking							
Building	Use	Measuring Units	Parking Factor	Required Spaces				
	Office Areas	269 sq. ft.	1 / 200 sq. ft.	2				
3345 Edison Way	Classrooms	2	1 / classroom	2				
	Extended Classroom/Lab Space	13,002 sq. ft.	1 / 2,000 sq. ft.	7				
	Subtot	al:		11				
	Office Areas	1,641 sq. ft.	1 / 200 sq. ft.	8				
	Classrooms	4	1 / classroom	4				
3355 Edison Way	Extended Classroom/Lab Space	4,493 sq. ft.	1 / 2,000 sq. ft.	3				
	Multi-Use Space	4,954 sq. ft.	1 / 100 sq. ft.	50				

	County Zoning Regulations for Off-Street Parking					
Building	Use	Measuring Units	Parking Factor	Required Spaces		
	Subtot	al:		65		
	Office Areas	1,159 sq. ft.	1 / 200 sq. ft.	6		
	Classrooms	19	1 / classroom	19		
3375 Edison Way	Extended Classroom/Open Area	1,110 sq. ft.	1 / 2,000 sq. ft.	1		
	Multi-Use Space	827 sq. ft.	1 / 100 sq. ft.	9		
	Subtot	al:	-	35		
	Office Areas	1,913 sq. ft.	1 / 200 sq. ft.	10		
3425 Edison Way	Classrooms	9	1 / classroom	9		
	Multi-Use Space	1,340 sq. ft.	1 / 100 sq. ft.	14		
	Subtot	al:		33		
Total Parking Req	uired			144		
Total Parking Provi	ded			127		
Parking Deficiency				(17)		

While proposed parking is deficient by 17 spaces, according to the County Zoning Regulations for off-street parking, the proposed 127 parking spaces are in conformance with the parking guidance set forth in the North Fair Oaks Community Plan for Institutional Uses in the Industrial Mixed Use land use designation, Table 2.4, which identifies a parking ratio of 1/750 sq. ft., as demonstrated below:

North Fair Oaks Community Plan Parking Guidance for Institutional Uses In the Industrial Mixed Use Land Use Designation							
Building	Measuring Units	Parking Factor	Required Spaces				
3345 Edison Way	18,036 sq. ft.	1 / 750 sq. ft.	24				
3355 Edison Way	15,200 sq. ft.	1 / 750 sq. ft.	20				
3375 Edison Way	20,429 sq. ft.	1 / 750 sq. ft.	27				
3425 Edison Way	17,338 sq. ft.	1 / 750 sq. ft.	23				
Total Parking Required							
Total Parking Provided			127				
Parking Surplus			33				

After implementation of the proposed project, the school will remain K-8, thus not generating any student demand for parking spaces. Furthermore, at full student capacity (260 students), the school expects to have a total staff of 58, including 47 full-time staff and

11 part-time staff. It is estimated that approximately 10 staff members would participate in a school shuttle program, thus, potentially reducing staff's parking demand. Nonetheless, at full staff, a total of 58 of the 127 provided parking spaces would be filled; thus, leaving 69 parking spaces available on-site for visitors or other uses. Given that the school serves young children, K-8, parking demand temporarily increases during morning drop-off and afternoon pick-up. Otherwise, the school is not expected to generate much parking demand beyond staff and occasional visitors (such as parents). Two existing designated on-site drop-off/pick-up points will also be maintained to accommodate the drop-off and pick-up of students on-site. In order to ensure that there is sufficient on-site parking to serve the project, mitigation measures from the Mitigated Negative Declaration (MND) require that all staff members who drive to the school be required to park in the school's on-site parking lot, that all on-site parking spaces be appropriately striped so that spaces are easily recognizable to drivers, and that school staff and/or parents be assigned to assist with the on-site management of drop-off and pickup operations. Additionally, queuing analyses to identify any driveway back-up at the designated on-site drop-off/pick-up points will be performed on an annual basis to ensure that vehicle stacking in the public right-of-way is not occurring.

c. General Plan Policies 12.16 (*Urban Road Improvements*) and 12.21 (*Local Circulation Policies*) encourage minimal through traffic in residential areas and adequate access for emergency vehicles. The project parcels are located along a row of industrial mixed use designated parcels within a greater primarily residential area. While there are alternative options to accessing the site, such as nearby transit services, the proposed project will generate vehicular traffic to the area. To mitigate any potential increased traffic impacts to the area, Synapse School will continue to offer shuttle service to serve students and/or faculty outside of the immediate community to reduce vehicle trips to the school site. Additionally, a morning peak hour vehicle trip cap will be implemented with annual counts by a third party traffic consultant reported to the County.

A Traffic Impact Analysis (TIA) was prepared by Hexagon Transportation Consultants, Inc. for the project. The TIA provides analysis on intersection level of service impacts and queuing impacts that would be generated by the project. It was determined, based on the TIA, that the project would result in increased impacts to 4 key intersections within the area, including Edison Way/5th Avenue, Fair Oaks Avenue/Marsh Road, Middlefield Road/5th Avenue, and Middlefield Road/2nd Avenue. Mitigation measures from the MND, which are listed in Attachment C, to reduce project-related traffic impacts to a less than significant level include a student enrollment

cap; a left-turn refuge lane on Marsh Road, within the current roadway width; and a morning peak hour trip cap.

Additionally, vehicle queuing at 5 key intersections was studied in the TIA and it was determined that queuing impacts would be minimal. Nonetheless, the school would provide designated staff and/or parents to assist in the day-to-day on-site management of drop-off and pick-up operations to ensure that vehicle queuing along Edison Way is minimized, in addition to compliance with an annual queuing analysis performed by a third party traffic consultant and reported to the County.

2. Compliance with the Zoning Regulations

a. <u>Development Standards</u>

While no new buildings or exterior development footprint expansion is proposed, interior improvements and minor exterior building façade improvements to comply with building code will be necessary to implement the project. Identified below are the applicable development standards of the respective M-1/Edison/NFO Zoning District:

Development Standard	Required	Existing
Minimum Parcel Area	10,000 sq. ft.	1.98 acres (APN 060-042-260) 0.64 acres (APN 060-042-240)
Minimum Parcel Width	100 ft.	>150 ft.
Minimum Front Setback*	15 ft.	Min. 10 ft.** (3345 and 3375 Edison Way)
Minimum Side Setback*	0 ft.	0 ft. (3345 Edison Way)
Minimum Rear Setback*	0 ft.	0 ft. (3345, 3375, and 3425 Edison Way)
Maximum Height	37 ft.	26 ft.
Maximum Lot Coverage	80%	41.9%
Maximum Building Floor Area	150%	62.2%

Applicable setbacks when front portion of parcel is across the street from a residentially-zoned parcel for that portion of the building not exceeding 30 feet in height.

Screening and Landscaping

No changes are proposed to the existing street landscaping along Edison Way which consists of landscape planters with trees and 6-ft.

^{**} Non-conforming setback; no change proposed.

tall fencing along the frontages of the project parcels, except for ingress/egress driveways. The existing street landscaping helps to soften the developed parking lot areas and buildings on the project parcels.

Materials and Colors

The existing tilt-up concrete panel buildings will remain with minimal exterior façade changes (i.e., converting window spaces to solid walls). The existing exterior building colors, consisting of grays with blue accents, will remain unchanged.

b. Parking Requirements

The project includes the request for a reduction in off-street parking spaces as part of the non-conforming use permit. Based on the County's Zoning Regulations for parking, the number of required off-street parking spaces for the project is 144. The existing developed project parcels provide 127 off-street parking spaces, thereby, generating a deficiency of 17 parking spaces. See Section A.1.b of this report for further discussion on parking compliance.

3. Compliance with the Use Permit Findings

The applicant is seeking a non-conforming use permit to expand the existing Synapse School facility, which is considered a non-conforming use permitted by the County to locate at its current location, 3375 Edison Way, in 2010 under a determination that the school use was compatible with the land uses allowed in the M-1/Edison/NFO Zoning District. Despite the Synapse School being considered a non-conforming use under the Zoning Regulations, the use is consistent with the overall Industrial Mixed Use land use designation of the North Fair Oaks Community Plan. The non-conforming use permit includes a request for a reduction in off-street parking spaces, as identified in Section A.2.b of this report.

The granting of a non-conforming use permit is subject to the following finding:

That the establishment, maintenance, and/or conducting of the use will not, under the circumstances of the particular case, result in a significant adverse impact to coastal resources, or be detrimental to the public welfare or injurious to property or improvements in said neighborhood.

The project proposes to expand an existing private kindergarten through 8th grade (K-8) school in an urban community that has been designated (by the North Fair Oaks Community Plan) to support medium to high density

land uses including industrial, commercial, and institutional uses. The project will utilize existing development on the project parcels, including expanding the school's operation into three adjacent vacant buildings formerly used as storage, office, and child recreation facilities. The school is not proposing any significant operational changes to their current daily operation as a K-8 educational facility. Furthermore, minimal exterior building changes are proposed.

The expansion will increase the number of classrooms from 19 to 34 and accommodate an increase in student capacity from 219 to 260 students. While the proposed school expansion will result in an increase in traffic as student enrollment and staffing increases, a traffic impact analysis for the project has been completed and mitigation measures recommended to reduce any traffic-related impacts, such as trip generation and vehicle queuing, to a less than significant level for the area (see Attachments C and D). Mitigation measures from the MND including, but not limited to, establishing a morning peak hour vehicle trip cap with annual monitoring, a student enrollment cap, a left-turn refuge lane within the existing roadway width of Marsh Road, and daily on-site management of drop-off and pick-up operations at the school would be implemented to minimize traffic impacts to the area.

The majority of school activities will continue to be conducted indoors and, therefore, not result in noise levels in excess of any established noise standards. The school does provide on-site outdoor recreational areas; however, such existing areas are located at the rear of the project site, adjacent to the railroad tracks, or within the confines of areas gated from the Edison Way roadway and residential properties on the opposite side of Edison Way.

The project includes the request for a reduction in off-street parking spaces as part of the non-conforming use permit. See Section A.1.b of this report for further discussion on parking compliance.

Therefore, based on the above findings and recommendations, as identified in the Initial Study and Mitigated Negative Declaration (Attachments C and D), the project is not expected to be detrimental to the public welfare or injurious to property or improvements in the neighborhood. Furthermore, the project is not located in the coastal zone, therefore, no coastal resources will be impacted by the project.

4. Environmental Review

An Initial Study and Mitigated Negative Declaration were prepared and circulated for this project. The public comment period commenced on March 30, 2017 and ended on April 18, 2017. No comments were received

as of the issuance of this report. The Initial Study and Mitigated Negative Declaration are included as Attachments C and D to this report.

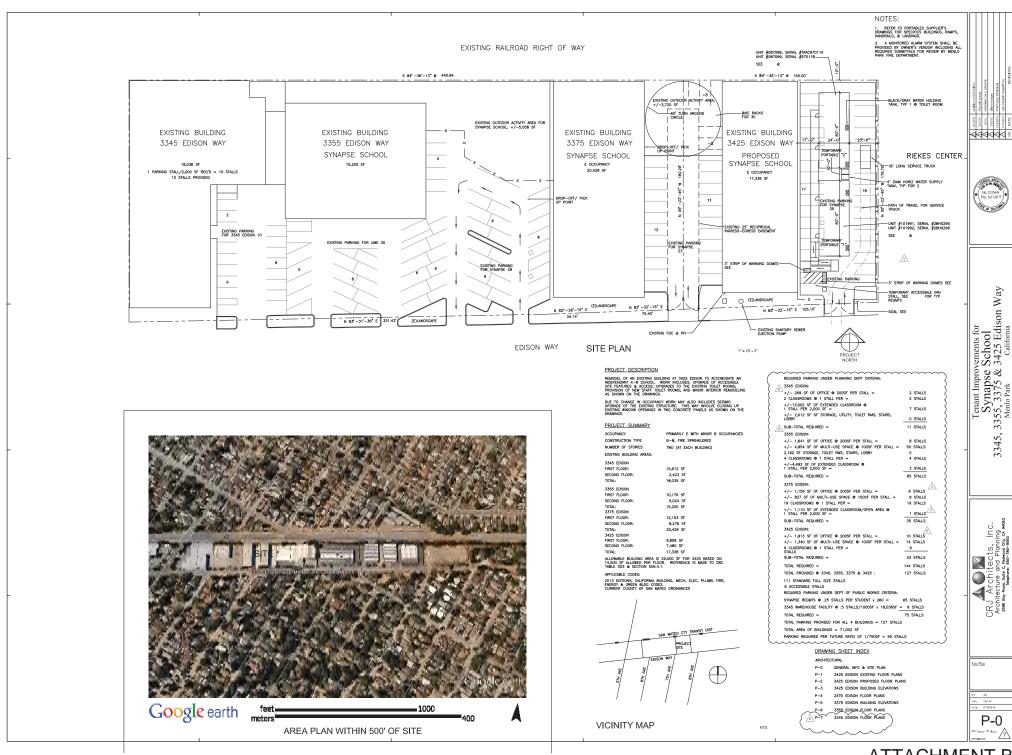
Based on supplemental analysis provided by Hexagon Transportation Consultants, Inc., which has been reviewed and approved by the County Department of Public Works, the morning peak hour trip cap (Mitigation Measure 4) will achieve the same trip reduction as the staggered school schedule (Mitigation Measure 8) that was identified in the traffic study as mitigation for the project's impacts on Middlefield Road/5th Avenue and Middlefield Road/2nd Avenue. Furthermore, a staggered school schedule could hinder the effectiveness of the school's shuttle program as it may result in fewer students at each pick-up point for each shuttle and more vehicle trips by parents of multiple children attending school at different start and end times. Therefore, pursuant to Section 15074.1 of the California Environmental Quality Act (CEQA) Guidelines, Mitigation Measure 8 (staggered school schedule) will be eliminated and substituted by Mitigation Measure 4 (morning peak hour trip cap).

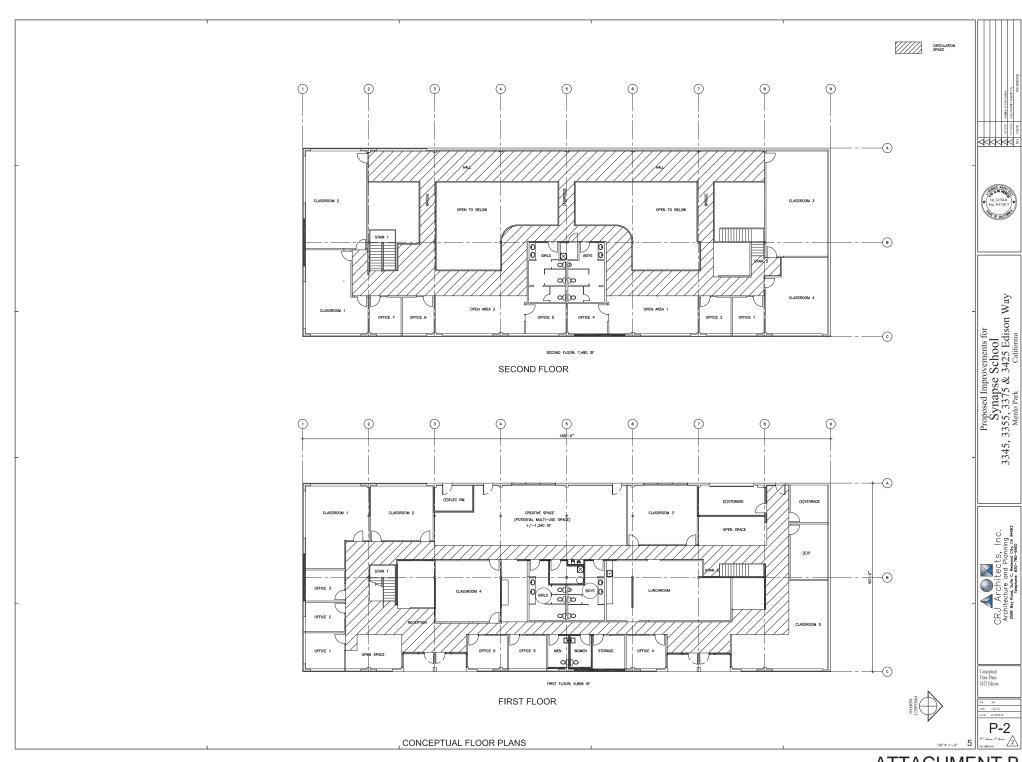
<u>ATTACHMENTS</u>

- A. Vicinity Map/Project Location
- B. Project Plans
- C. Notice of Intent to Adopt a Mitigated Negative Declaration
- D. Initial Study (No Attachments)

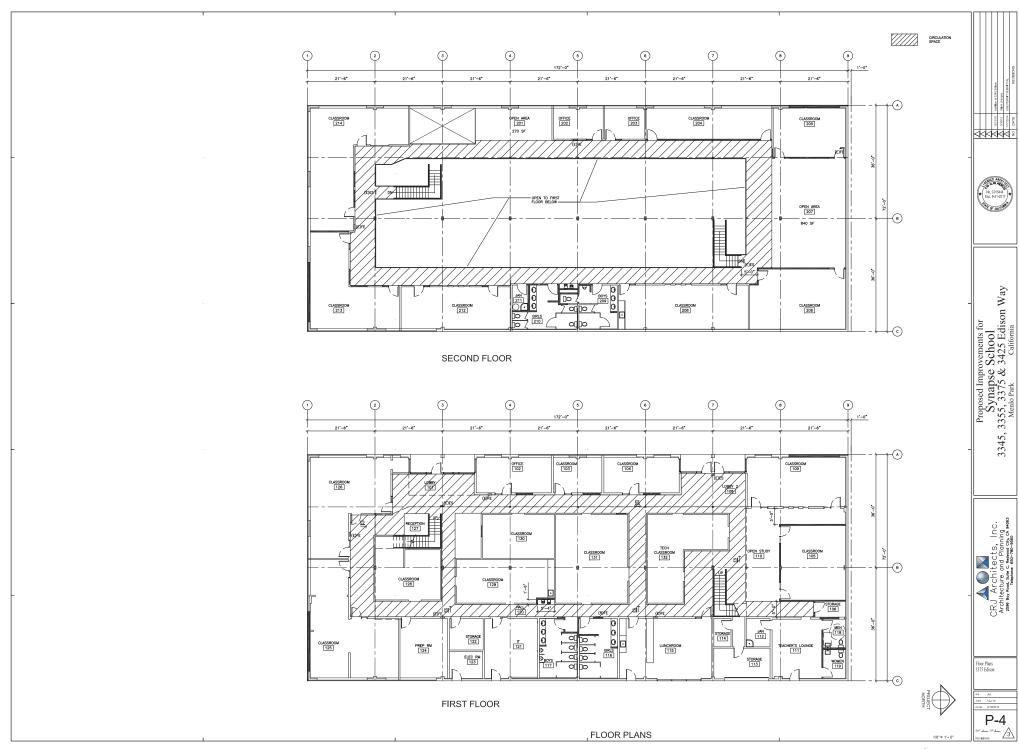
SSB:jlh – SSBBB0184_WJU.DOCX NFOCC SR Template (2-7-17).dotx

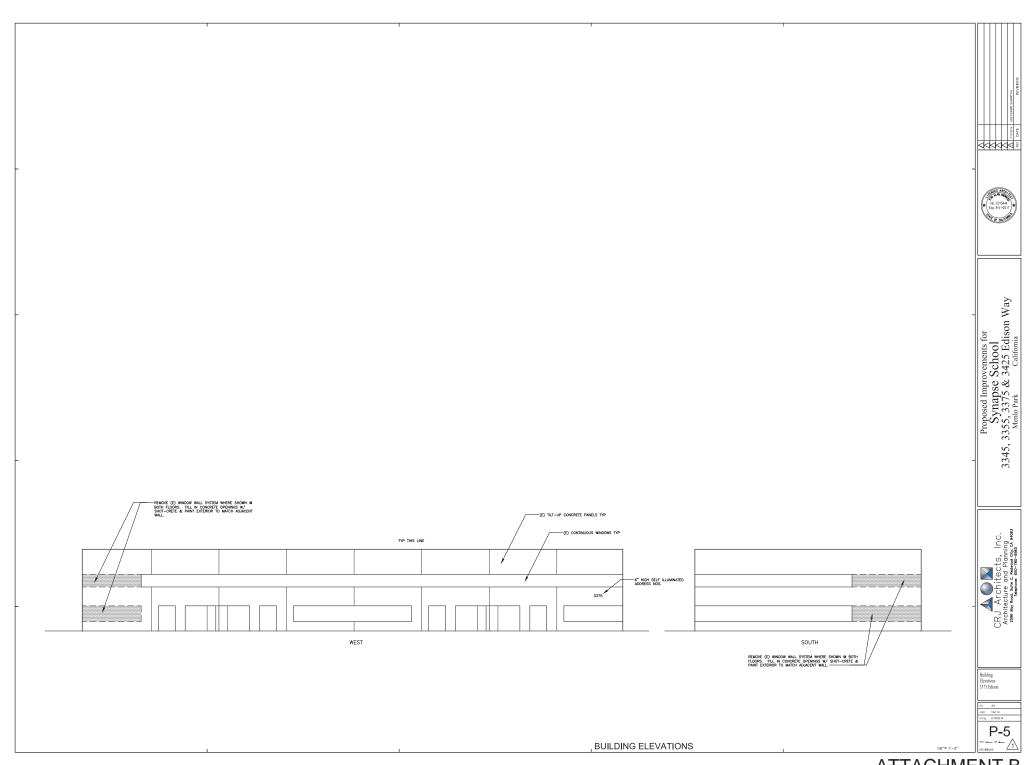




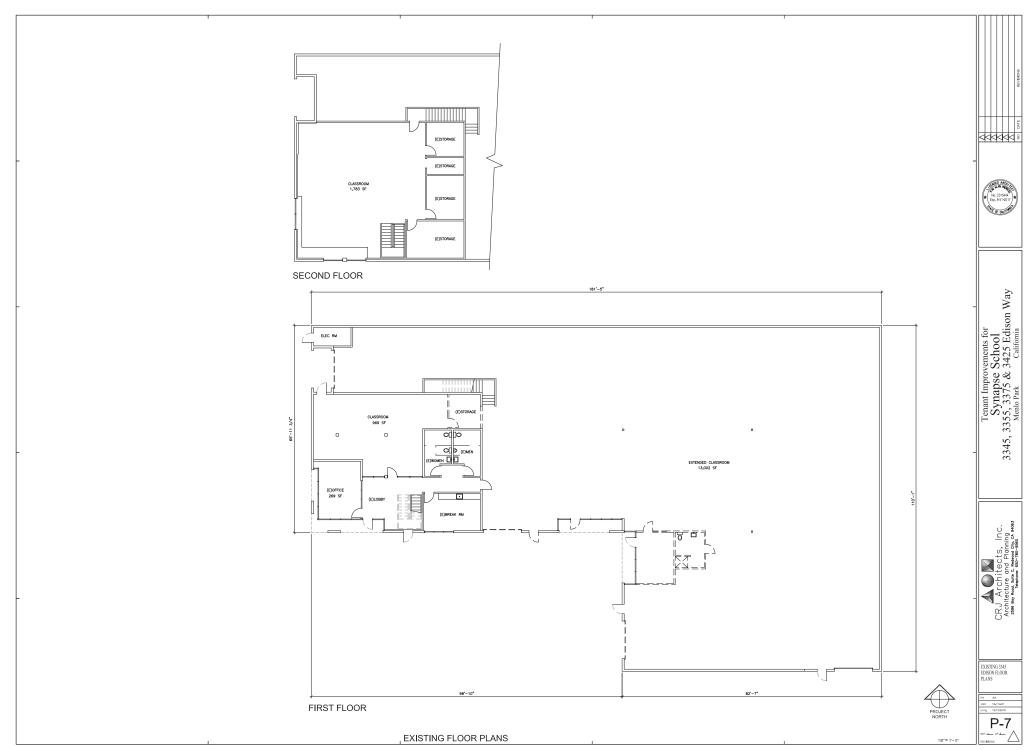


ATTACHMENT B









COUNTY OF SAN MATEO, PLANNING AND BUILDING DEPARTMENT

NOTICE OF INTENT TO ADOPT MITIGATED NEGATIVE DECLARATION

A notice, pursuant to the California Environmental Quality Act of 1970, as amended (Public Resources Code 21,000, et seq.), that the following project: *Synapse School Expansion*, when adopted and implemented, will not have a significant impact on the environment.

FILE NO.: PLN 2014-00295 MAR 3 0 2017

OWNER: Anthony and Johnny Zanette; 3355 Edison Partners

APPLICANT: Synapse School, Attention: Karen McCown

ASSESSOR'S PARCEL NOS.: 060-042-260 (3375, 3355, and 3345 Edison Way) and 060-042-240 (3425 Edison Way)

LOCATION: 3375, 3355, 3345, and 3425 Edison Way, North Fair Oaks (existing school operates at 3375 Edison Way)

PROJECT DESCRIPTION

The applicant is seeking a Non-Conforming Use Permit to expand the existing Synapse School facility located at 3375 Edison Way into the existing neighboring buildings at 3355, 3345, and 3425 Edison Way in the unincorporated area of North Fair Oaks. The proposed project includes the request for an off-street parking exception as part of the Non-Conforming Use Permit to reduce the number of on-site parking spaces from 144 spaces to 127 spaces. The "project site" is comprised of two parcels, Assessor's Parcel Numbers (APN) 060-042-260 and 060-042-240, totaling approximately 2.6 acres combined.

Synapse School is an existing private elementary and middle school serving grades kindergarten through 8th (K-8) located at 3375 Edison Way in North Fair Oaks. The existing school was established in 2010 under the County's determination that the school use was a compatible use in the applicable light industrial (M-1/Edison/NFO) Zoning District. The existing school operates in a 20,429 sq. ft. two-story building which is one of three freestanding buildings on parcel APN 060-042-260. Current student enrollment at the school is 220 students. The school year runs from August to June and operates during the weekday hours of 8:45 a.m. to 3:15 p.m. - 3:45 p.m.

The proposed project would allow Synapse School to expand into the 15,200 sq. ft. two-story building at 3355 Edison Way, formerly used as a child recreation center (UME), and a 18,036 sq. ft. two-story building at 3345 Edison Way, formerly used as a County storage facility, both located on the same parcel as the existing school building. The project would also allow expansion into a freestanding 17,338 sq. ft. two-story

POSTING

BESZ DE LA VEGA

building at 3425 Edison Way, located on the adjacent parcel to the east, APN 060-042-240. The building at 3425 Edison Way was formerly used for office space. All three additional buildings that Synapse School proposes to occupy are currently vacant. The entire project site is covered by impervious surface, except for a small fenced outdoor play yard along the rear property line, adjacent to building 3375 Edison Way. The proposed project will utilize all existing development covering the project site and does not propose to replace or expand any existing building footprints or paved areas. The expansion will increase the number of classrooms from 19 to 34 with remaining building square footages to be used for activities associated with the school, including administrative offices, lunch rooms, study areas, extended classroom/lab space, and multi-use common areas. Student capacity would be increased to a maximum of 260 students with the proposed expansion. Existing on-site parking consists of a main parking lot on APN 060-042-260 and two secondary parking lots running the length of the buildings at 3375 Edison Way and 3425 Edison Way. There are a total of 5 existing ingress/egress driveways onto the project site from Edison Way. Given the existing as-built conditions of the project site, there is minimal landscaping. However, trees exist along the perimeters of the project site. Exterior building façade changes are limited to upgrades necessary to comply with the current building codes.

The Synapse School will continue to serve grades K-8 with no additional grades proposed to be added by the project. The school proposes a modified daily schedule to mitigate for increased traffic generated by the school's expansion. See Section 16 of this Initial Study for discussion on traffic mitigation measures. The proposed daily schedule will involve staggering the daily start and end times by one hour based on grade levels with a group of grades starting at 7:45 a.m. and ending at 2:15 p.m. - 2:45 p.m., and a second group of grades remaining on the current daily schedule of 8:45 a.m. to 3:15 p.m. - 3:45 p.m. The two existing on-site pick-up/drop-off locations are intended to be maintained, one being at the entrance of the building at 3375 Edison Way and the other one at the rear side of the same building. Synapse School is proposing to utilize one of the secondary on-site parking lots, between the buildings at 3375 and 3425 Edison Way, as an additional outdoor recreation area for students after drop-off and before pick-up hours (as this secondary parking lot accommodates the rear pick-up/drop-off location previously mentioned).

FINDINGS AND BASIS FOR A NEGATIVE DECLARATION

The Current Planning Section has reviewed the initial study for the project and, based upon substantial evidence in the record, finds that:

- The project will not adversely affect water or air quality or increase noise levels substantially.
- 2. The project will not have adverse impacts on the flora or fauna of the area.
- The project will not degrade the aesthetic quality of the area.
- The project will not have adverse impacts on traffic or land use.

- 5. In addition, the project will not:
 - Create impacts which have the potential to degrade the quality of the environment.
 - Create impacts which achieve short-term to the disadvantage of long-term environmental goals.
 - Create impacts for a project which are individually limited, but cumulatively considerable.
 - d. Create environmental effects which will cause substantial adverse effects on human beings, either directly or indirectly.

The County of San Mateo has, therefore, determined that the environmental impact of the project is insignificant.

MITIGATION MEASURES included in the project to avoid potentially significant effects:

<u>Mitigation Measure 1</u>: Pursuant to the Bay Area Air Quality Management District's CEQA Guidelines (May 2011), the following Air Quality Best Management Practices shall be implemented throughout the duration of construction-related activities on the project site:

- a. Idling times shall be minimized either by shutting equipment or vehicles off when not in use or reducing the maximum idling time to 5 minutes (as required by the California Airborne Toxics Control Measure Title 13, Section 2485, of California Code of Regulations [CCR]). Clear signage shall be provided for construction workers at all access points.
- All construction equipment shall be maintained and properly tuned in accordance with manufacturer's specifications.
- Minimize the idling time of diesel powered construction equipment to two minutes.

Mitigation Measure 2: All staff members who drive to the school shall be required to park in the school's on-site parking lot.

<u>Mitigation Measure 3</u>: All 127 on-site parking spaces shall be appropriately striped. Striping marks shall be maintained in a clear and visible manner so that they are easily recognizable to drivers.

Mitigation Measure 4: Normal operation of the school shall not exceed 275 morning peak hour trips. The morning peak hour is defined as the highest one-hour period between 7:00 a.m. - 9:00 a.m. during which the maximum traffic generated by the school occurs.

The applicant shall retain a third-party traffic consultant to count the trip generation of the school, which would include counting the school driveways plus counting any school-related traffic that is dropping off students along Edison Way or any of its cross-streets. The third-party consultant will conduct the counts over three (3) weekdays

(a Tuesday, Wednesday, and/or Thursday) in October and March of each school year, excluding scheduled school holidays. The trip count shall be the average of the three weekday counts. Concurrent with the trip counts, the third-party traffic consultant shall conduct a queuing analysis for on-street queuing due to driveway back-up at the designated on-site pick-up/drop-off points for the school. The data from the traffic counts shall be submitted to the County of San Mateo Public Works Roadway Traffic Services Division and the Current Planning Section of the County of San Mateo Planning and Building Department in a report for review and acceptance. The County may also choose to conduct its own monitoring if desired.

If the monitoring shows that the trip cap is exceeded, then the applicant shall have 30 days to prepare and submit a Transportation Demand Management (TDM) Program that incorporates measures to reduce the number of trips below the trip cap, and shall have an additional 30 days to implement the TDM Program in order to bring the site into compliance with the trip cap. Measures included in the TDM Program may include, but shall not be limited to, staggering start times, adding shuttle buses, initiating a carpooling program, and offering staff incentives to take alternative transportation. A subsequent monitoring will be conducted by the County 30 days following implementation of the TDM Program. If the subsequent monitoring indicates that the site still exceeds the trip cap, then the applicant may need to resort to reducing student enrollment accordingly to bring the site into compliance with the trip cap. Noncompliance evidenced by the subsequent monitoring may also result in review of the use permit by the Planning Commission.

<u>Mitigation Measure 5</u>: The applicant shall provide, upon request by the County, shuttle bus logs for all shuttle buses serving the school. The shuttle logs shall show the number of students dropped off at the school site each day.

Mitigation Measure 6: The maximum student enrollment shall not exceed 260 students. The applicant shall submit an annual report stating the total number of students and staff attending or working at the school prior to the beginning of each school year. Any increase in student enrollment beyond 260 students shall require an amendment to the Non-Conforming Use Permit and shall require an updated Traffic Impact Analysis.

Mitigation Measure 7: The applicant shall install a left-turn refuge lane on Marsh Road, within the current roadway width, to improve the intersection operation.

Mitigation Measure 8: The school shall stagger the start and end times by one hour with 85 students starting one hour earlier during the 7:00 a.m. - 8:00 a.m. hour and ending during the 2:00 p.m. - 3:00 p.m. hour to reduce AM peak-hour trips.

<u>Mitigation Measure 9</u>: The school shall provide designated staff or parents to assist in the on-site management of drop-off and pick-up operations.

RESPONSIBLE AGENCY CONSULTATION

None

INITIAL STUDY

The San Mateo County Current Planning Section has reviewed the Environmental Evaluation of this project and has found that the probable environmental impacts are insignificant. A copy of the initial study is attached.

REVIEW PERIOD: March 30, 2017 through April 18, 2017

All comments regarding the correctness, completeness, or adequacy of this Negative Declaration must be received by the County Planning and Building Department, 455 County Center, Second Floor, Redwood City, no later than 5:00 p.m., April 18, 2017.

CONTACT PERSON

Summer Burlison Project Planner, 650/363-363-1815 sburlison@smcgov.org

Summer Burlison, Project Planner

SSB:jlh – SSBBB0135_WJH.DOCX FRM00013(click).docx (2/2015)

County of San Mateo Planning and Building Department

INITIAL STUDY ENVIRONMENTAL EVALUATION CHECKLIST

(To Be Completed by Planning Department)

1. Project Title: Synapse School Expansion

2. County File Number: PLN 2014-00295

- Lead Agency Name and Address: County of San Mateo Planning and Building Department, 455 County Center, 2nd Floor, Redwood City, CA 94063
- Contact Person and Phone Number: Summer Burlison, Project Planner; 650/363-1815 or sburlison@smcgov.org
- 5. **Project Location:** 3375, 3355, 3345, and 3425 Edison Way, North Fair Oaks (existing school operates at 3375 Edison Way)
- 6. Assessor's Parcel Numbers and Sizes of Parcel:

Assessor's Parcel Number	Parcel Size (approx.)	Address
060-042-260	1.98 acres	3375, 3355, 3345 Edison Way
060-042-240	0.64 acres	3425 Edison Way

- Project Sponsor's Name and Address: Synapse School, Attention: Karen McCown, 3375 Edison Way, Redwood City, CA 94063
- 8. General Plan Designation: Industrial Mixed Use
- 9. Zoning: Light Industrial/Edison/North Fair Oaks (M-1/Edison/NFO)
- 10. Description of the Project: The applicant is seeking a Non-Conforming Use Permit to expand the existing Synapse School facility located at 3375 Edison Way into the existing neighboring buildings at 3355, 3345, and 3425 Edison Way in the unincorporated area of North Fair Oaks. The proposed project includes the request for an off-street parking exception as part of the Non-Conforming Use Permit to reduce the number of on-site parking spaces from 144 spaces to 127 spaces. The "project site" is comprised of two parcels, Assessor's Parcel Numbers (APN) 060-042-260 and 060-042-240, totaling approximately 2.6 acres combined. See Section 6 above for corresponding addresses.

Synapse School is an existing private elementary and middle school serving grades kindergarten through 8th (K-8) located at 3375 Edison Way in North Fair Oaks. The existing school was established in 2010 under the County's determination that the school use was a compatible use in the applicable light industrial (M-1/Edison/NFO) Zoning District. The existing school operates in a 20,429 sq. ft. two-story building which is one of three freestanding buildings on parcel APN 060-042-260. Current student enrollment at the school is

220 students. The school year runs from August to June and operates during the weekday hours of 8:45 a.m. to 3:15 p.m. – 3:45 p.m.

The proposed project would allow Synapse School to expand into the 15,200 sq. ft. two-story building at 3355 Edison Way, formerly used as a child recreation center (UME), and the 18,036 sq. ft. two-story building at 3345 Edison Way, formerly used as a County storage facility, both located on the same parcel as the existing school building. The project would also allow expansion into a freestanding 17,338 sq. ft. two-story building at 3425 Edison Way. located on the adjacent parcel to the east, APN 060-042-240. The building at 3425 Edison Way was formerly used for office space. All three additional buildings that Synapse proposes to occupy are currently vacant. The entire project site is covered by impervious surface. except for a small fenced outdoor play yard along the rear property line, adjacent to the building at 3375 Edison Way. The proposed project will utilize all existing development covering the project site and does not propose to replace or expand any existing building footprints or paved areas. The expansion will increase the number of classrooms from 19 to 34 with remaining building square footages to be used for activities associated with the school. including administrative offices, lunch rooms, study areas, extended classroom/lab space, and multi-use common areas. Student capacity would be increased to a maximum of 260 students with the proposed expansion. Existing on-site parking consists of a main parking lot on APN 060-042-260 and two secondary parking lots running the length of buildings 3375 Edison Way and 3425 Edison Way. There are a total of 5 existing ingress/egress driveways onto the project site from Edison Way. Given the existing as-built conditions of the project site, there is minimal landscaping. However, trees exist along the perimeters of the project site. Exterior building façade changes are limited to upgrades necessary to comply with current building codes.

The Synapse School will continue to serve grades K-8 with no additional grades proposed to be added by the project. The school proposes a modified daily schedule to mitigate for increased traffic generated by the school's expansion. See Section 16 of this Initial Study for discussion on traffic mitigation measures. The proposed daily schedule will involve staggering the daily start and end times by one hour based on grade levels with a group of grades starting at 7:45 a.m. and ending at 2:15 p.m. - 2:45 p.m. and a second group of grades remaining on the current daily schedule of 8:45 a.m. to 3:15 p.m. - 3:45 p.m. The two existing on-site pick-up/drop-off locations are intended to be maintained, one being at the entrance of the building at 3375 Edison Way and the other at the rear side of the same building. Synapse School is proposing to utilize one of the secondary on-site parking lots, between the buildings at 3375 and 3425 Edison Way, as an additional outdoor recreation area for students after drop-off and before pick-up hours (as this secondary parking lot accommodates the rear pick-up/drop-off location previously mentioned).

- 11. Surrounding Land Uses and Setting: The project site is located within the densely developed urban community of North Fair Oaks. The project parcels are among a row of developed parcels zoned M-1/Edison/NFO (Light Industrial/Edison/North Fair Oaks). Surrounding uses include the Southern Pacific Railroad tracks to the adjacent north, with residential development beyond; the Riekes Center (for human enhancement) to the east, with office, research, and technology businesses beyond; a multi-tenant light industrial development to the west, with 5th Avenue and SportsHouse beyond; and single-family residences to the south, across Edison Way.
- 12. Other Public Agencies Whose Approval is Required: None

ENVIRONMENTAL FACTORS POTENTIALLY AFFECTED

The environmental factors checked below would be potentially affected by this project, involving at least one impact that is a "Potentially Significant Impact" or "Significant Unless Mitigated" as indicated by the checklist on the following pages.

	Aesthetics		Climate Change	_1	Population/Housing
	Agricultural and Forest Resources	Х	Hazards and Hazardous Materials		Public Services
X	Air Quality		Hydrology/Water Quality		Recreation
	Biological Resources	X	Land Use/Planning	Х	Transportation/Traffic
	Cultural Resources		Mineral Resources	X	Utilities/Service Systems
	Geology/Soils		Noise		Mandatory Findings of Significance

EVALUATION OF ENVIRONMENTAL IMPACTS

- 1. A brief explanation is required for all answers except "No Impact" answers that are adequately supported by the information sources a lead agency cites. A "No Impact" answer is adequately supported if the referenced information sources show that the impact simply does not apply to projects like the one involved (e.g., the project falls outside a fault rupture zone). A "No Impact" answer should be explained where it is based on project-specific factors as well as general standards (e.g., the project will not expose sensitive receptors to pollutants, based on a project-specific screening analysis).
- All answers must take account of the whole action involved, including off-site as well as onsite, cumulative as well as project-level, indirect as well as direct, and construction as well as operational impacts.
- Once the lead agency has determined that a particular physical impact may occur, then the checklist answers must indicate whether the impact is potentially significant, less than significant with mitigation, or less than significant. "Potentially Significant Impact" is appropriate if there is substantial evidence that an effect may be significant. If there are one or more "Potentially Significant Impact" entries when the determination is made, an EIR is required.
- 4. "Negative Declaration: Less Than Significant with Mitigation Incorporated" applies where the incorporation of mitigation measures has reduced an effect from "Potentially Significant Impact" to a "Less Than Significant Impact." The lead agency must describe the mitigation measures, and briefly explain how they reduce the effect to a less than significant level (mitigation measures from "Earlier Analyses," as described in 5. below, may be cross-referenced).
- Earlier analyses may be used where, pursuant to the tiering, program EIR, or other CEQA process, an effect has been adequately analyzed in an earlier EIR or negative declaration (Section 15063(c)(3)(D)). In this case, a brief discussion should identify the following:
 - a. Earlier Analysis Used. Identify and state where they are available for review.

- b. Impacts Adequately Addressed. Identify which effects from the above checklist were within the scope of and adequately analyzed in an earlier document pursuant to applicable legal standards, and state whether such effects were addressed by mitigation measures based on the earlier analysis.
- c. Mitigation Measures. For effects that are "Less Than Significant with Mitigation Measures Incorporated," describe the mitigation measures which were incorporated or refined from the earlier document and the extent to which they address site-specific conditions for the project.
- 6. Lead agencies are encouraged to incorporate into the checklist references to information sources for potential impacts (e.g., general plans, zoning ordinances). Reference to a previously prepared or outside document should, where appropriate, include a reference to the page or pages where the statement is substantiated.
- Supporting Information Sources. Sources used or individuals contacted should be cited in the discussion.

1.	AESTHETICS. Would the project:					
		Potentially Significant Impacts	Significant Unless Mitigated	Less Than Significant Impact	No Impact	
1.a.	Have a significant adverse effect on a scenic vista, views from existing residential areas, public lands, water bodies, or roads?				Х	

Discussion: The project site is located in the flat, densely developed urban community of North Fair Oaks. The project would utilize existing development on the project parcels with minimal changes to the exterior building facades and site. Therefore, the project would not result in any view changes from the nearby residential area on the south side of Edison Way or adjacent roadway. Furthermore, there are no scenic vistas, public lands, or water bodies within view of the project site.

Source: Project Location; Project Plans.

1.b.	Significantly damage or destroy scenic	X
	resources, including, but not limited to, trees, rock outcroppings, and historic	
1	buildings within a state scenic highway?	

Discussion: The project site is located in the flat, densely developed urban community of North Fair Oaks and proposes to utilize existing development on the project parcels. The area does not contain any scenic resources for which the project would have the potential to damage or destroy.

Source: Project Location; Project Plans.

		-			
1.c.	Significantly degrade the existing visual character or quality of the site and its surroundings, including significant change in topography or ground surface relief features, and/or development on a ridgeline?				×
Oaks comr with r visua	ussion: The project site is located in the de The project parcels consist of flat, develop nunity environment. The project proposes to ninimal exterior changes. Therefore, the pro I character or quality of the site or surroundi ce: Project Location; Project Plans.	ed parcels utilize exist oject would	that are part sting buildings	of the existing by and site improv	uilt ⁄ements
1.d.	Create a new source of significant light or glare that would adversely affect day or nighttime views in the area?			X	
90110		lautime hou	irs along publ	ic roadways. Th	nerefore,
the p would deve source	cremental and primarily limited to weekday or oject is not expected to introduce significant affect day or nighttime views. Furthermore opment on the project parcels with minimal ses of significant light or glare. ce: Project Location; Project Plans. Be adjacent to a designated Scenic Highway or within a State or County	t new source, the project	ct proposes to	utilize existing	
be in the p would deve source Source 1.e.	roject is not expected to introduce significant affect day or nighttime views. Furthermore opment on the project parcels with minimal ses of significant light or glare. ce: Project Location; Project Plans. Be adjacent to a designated Scenic	t new source, the project exterior characterior character	at proposes to anges, thus, n	outilize existing not to generate a	x the project
be in the p would deve source Source 1.e.	roject is not expected to introduce significant affect day or nighttime views. Furthermore opment on the project parcels with minimal ses of significant light or glare. ce: Project Location; Project Plans. Be adjacent to a designated Scenic Highway or within a State or County Scenic Corridor? ussion: According to the County of San Mass not adjacent to a designated Scenic Highway or within a State or County Scenic County of San Mass not adjacent to a designated Scenic Highway or within a State Scenic Highway or within a	t new source, the project exterior characterior characterior characterior characterior characterior control co	at proposes to anges, thus, n	outilize existing not to generate a	x the project
be in the p would deve source Sour 1.e. Disc site is Sour 1.f. Disc of Sa	roject is not expected to introduce significant affect day or nighttime views. Furthermore opment on the project parcels with minimal ses of significant light or glare. ce: Project Location; Project Plans. Be adjacent to a designated Scenic Highway or within a State or County Scenic Corridor? ussion: According to the County of San Mass not adjacent to a designated Scenic Highway or within a Designated Scenic Highway or San Mateo General Plan, Scenic County of San Mateo General Plan, Scenic County of San Mateo General Plan, Scenic Highway or San Mateo General Plan or Zoning	t new source, the project exterior characterior characterior characterior characterior characterior corridor co	al Plan Scenic n a State or Cors Map.	outilize existing not to generate a c Corridors Map, ounty Scenic Co	x the project prridor.

2.	AGRICULTURAL AND FOREST RESOU agricultural resources are significant environmental California Agricultural Land Evaluation and California Department of Conservation as agriculture and farmland. In determining with timberland, are significant environmental ecompiled by the California Department of I inventory of forestland, including the Forest Legacy Assessment Project; and forest calefornia Protocols adopted by the California	onmental effect d Site Assessr an optional movether impact effects, lead age orestry and F st and Range or	cts, lead agendent Model (1 odel to use in the total to use in the total	cies may refer 997) prepared assessing impources, include for to informating the project and the plogy provided	to the by the pacts on sling state's Forest I in
		Potentially Significant Impacts	Significant Unless Mitigated	Less Than Significant Impact	No Impact
2.a.	For lands outside the Coastal Zone, convert Prime Farmland, Unique Farmland, or Farmland of Statewide Importance (Farmland) as shown on the maps prepared pursuant to the Farmland Mapping and Monitoring Program of the California Resources Agency, to non-agricultural use?				х
	ussion: The project site is located in a light in a rea and therefore does not involve farmlar		ed district of th	e densely dev	eloped
Sour	ce: Project Location; County of San Mateo,	Zoning Map.			
2.b.	Conflict with existing zoning for agricultural use, an existing Open Space Easement, or a Williamson Act contract?				X
urbar contra	ussion: The project site is located in a light in area. The project parcels are not encumber act. ce: Project Location; County of San Mateo, 2	red by an ope			
2.c.	Involve other changes in the existing environment which, due to their location or nature, could result in conversion of Farmland to non-agricultural use or conversion of forestland to non-forest				X

Discussion: The project site is located in a light industrial zoned district of the densely developed urban area. Therefore, the project would not result in the conversion of Farmland or forestland.

Source: Project Location; County of San Mateo, Zoning Map.

use?

2.d.	For lands within the Coastal Zone, convert or divide lands identified as Class I or Class II Agriculture Soils and Class III Soils rated good or very good for artichokes or Brussels sprouts?		X
	ussion: The project site is not located within the		
Sour	ce: Project Location; County of San Mateo, Zoni	ng Map.	
2.e.	Result in damage to soil capability or loss of agricultural land?		X
deve	ussion: The project site is located in a light indu- opment on the project parcels. The project is no ground disturbing activities that could damage so	expected to require any t	emporary or long-
deve term Sour	opment on the project parcels. The project is no ground disturbing activities that could damage so ce: Project Plans.	expected to require any t	emporary or long-
deve term	opment on the project parcels. The project is no ground disturbing activities that could damage so	expected to require any t	emporary or long-

Source: Project Location; County of San Mateo, Zoning Map.

3. AIR QUALITY. Where available, the significance criteria established by the applicable air quality management or air pollution control district may be relied upon to make the following determinations. Would the project:

		Potentially Significant Impacts	Significant Unless Mitigated	Less Than Significant Impact	No Impact
3.a.	Conflict with or obstruct implementation of the applicable air quality plan?			Х	

Discussion: The Bay Area 2010 Clean Air Plan (CAP), developed by the Bay Area Air Quality Management District (BAAQMD), is the applicable air quality plan for San Mateo County. The CAP was created to improve Bay Area air quality and to protect public health and the climate by providing a control strategy for reducing ozone, particulate matter, air toxics, and greenhouse gases and established emission control measures to be adopted during between 2010 and 2020.

The project will not conflict with or obstruct the implementation of the BAAQMD's 2010 CAP as the project proposes minimal exterior physical or operational changes. Once completed, the expanded use will generate an increase in traffic; however, the California Air Resources Board (CARB) provides regulation over motor vehicle emissions in the State of California to ensure that operating emissions are minimized in the effort toward reaching attainment for Ozone, among other goals.

Source: Bay Area Air Quality Management District 2010 Clean Air Plan; Project Plans; California Air Resources Board.

3.b.	Violate any air quality standard or contribute significantly to an existing or projected air quality violation?	X		
------	---	---	--	--

Discussion: While the project involves minimal exterior building changes and no other site grading/work that would generate dust, the existing buildings will require interior renovation work to convert the building spaces from office, storage, and child recreation area (former uses) to uses associated with the proposed school use areas. During implementation of the project, air emissions will be generated from construction equipment and construction worker vehicles; however, use of construction equipment will be temporary and limited primarily to indoor use.

The BAAQMD has established thresholds of significance for construction emissions. As defined in the BAAQMD's 1999¹ CEQA Guidelines, the BAAQMD does not require quantification of construction emissions due to the number of variables that can impact the calculation of construction emissions. Instead, the BAAQMD emphasizes implementation of all feasible control measures to minimize emissions from construction activities. The BAAQMD provides a list of construction-related control measures that they have determined to significantly reduce construction-related air emissions to a less than significant level. These applicable control measures have been combined into Mitigation Measure 1 below:

Mitigation Measure 1: Pursuant to the Bay Area Air Quality Management District's CEQA Guidelines (May 2011), the following Air Quality Best Management Practices shall be implemented

¹Thresholds of Significance are from the BAAQMD's 1999 CEQA Guidelines since the BAAQMD's last adopted 2010 Thresholds of Significance are currently under appeal by the BAAQMD with the California Supreme Court related to the BAAQMD's failure to comply with CEQA when adopting the Thresholds. Until this appeal is decided upon, the BAAQMD identifies that lead agencies may continue to rely on the Air District's 1999 Thresholds of Significance and make determinations regarding the significance of an individual project's air quality impacts based on the substantial evidence in the record for that project.

throughout the duration of construction-related activities on the project site:

- a. Idling times shall be minimized either by shutting equipment or vehicles off when not in use or reducing the maximum idling time to 5 minutes (as required by the California Airborne Toxics Control Measure Title 13, Section 2485, of California Code of Regulations [CCR]). Clear signage shall be provided for construction workers at all access points.
- b. All construction equipment shall be maintained and properly funed in accordance with manufacturer's specifications.
- c. Minimize the idling time of diesel powered construction equipment to two minutes.

Furthermore, continued operation and expansion of the school would not result in the violation of an air quality standard. The project proposes to utilize 50,574 sq. ft. of former office, storage, and child recreation space (divided up between three existing buildings) to expand the current school facility that currently operates in a 20,429 sq. ft. building. While the expanded school use will generate an increase in daily traffic (as mentioned in Section 3.a. above), vehicle emissions in California are regulated by the California Air Resources Board. Therefore, the project would not generate a significant increase in operational emission levels that would not violate any air quality standard.

Source: BAAQMD CEQA Guidelines, December 1999; BAAQMD CEQA Guidelines, May 2011; Project Plans; California Air Resources Board.

3.c.	Result in a cumulatively considerable net increase of any criteria pollutant for which the project region is non-attainment under an applicable Federal or State ambient air quality standard (including releasing emissions which exceed quantitative thresholds for ozone precursors)?	X	

Discussion: The Bay Area Air Basin is designated as non-attainment for Ozone, Particulate Matter (PM₁₀), and Particulate Matter - Fine (PM_{2.5})², according to the BAAQMD. Therefore, any increase in these criteria pollutants is significant. Implementation of the project will generate temporary increases in these criteria pollutants due to construction vehicle emissions and use of construction equipment for renovation work proposed for the existing buildings. However, planning such increases would be temporary and localized. Mitigation Measure 1 in Section 3.b. will minimize increases in non-attainment criteria pollutants generated from construction-related emissions to a less than significant level.

Source: BAAQMD Air Quality Standards and Attainment Status, URL (2017); Project Plans.

3.d.	Expose sensitive receptors to significant pollutant concentrations, as defined by BAAQMD?	×	
------	---	---	--

² On January 9, 2013, the Environmental Protection Agency (EPA) issued a final rule determining that the Bay Area attains the 24-hour PM2.5 national standard. However, despite this action by the EPA, the Bay Area will continue to be designated as "non-attainment" until the Air District submits a "re-designation request" and a "maintenance plan" to the EPA, and the EPA approves the proposed redesignation.

Discussion: According to the BAAQMD, sensitive receptors are defined as facilities and land uses that include members of the population that are particularly sensitive to the effects of air pollutants (i.e., children, the elderly, and people with illnesses), such as schools, hospitals, and residential areas. By definition, the students attending the school are considered sensitive receptors, as are the residents in the neighborhood. However, construction-related activities associated with renovating the existing buildings for school use will occur during the summer months while school is out of session and will be primarily limited to interior work within the buildings. Furthermore, see staff's discussion in Section 3.b. above regarding increased construction-related traffic and the proposed mitigation to reduce construction-related air emissions to a less than significant level.

Source: BAAQMD CEQA Guidelines, May 2011; Project Plans.

3.e.	Create objectionable odors affecting a significant number of people?	X
	organical internet or poople.	

Discussion: Implementation of the project requires the interior renovation of existing buildings for the proposed (expanded) school use with minimal exterior work to generate objectionable odors. Furthermore, the long-term operation of the school will not generate any odors that could affect significant numbers of people in the area.

Source: Project Plans; Project Location.

3.f.	Generate pollutants (hydrocarbon, thermal odor, dust or smoke particulates, radiation, etc.) that will violate existing standards of air quality on-site or in the surrounding area?	×		
------	--	---	--	--

Discussion: See staff's discussion in Section 3.b. and 3.c. above. **Source:** See referenced sources in Section 3.b. and 3.c. above.

4.	BIOLOGICAL RESOURCES. Would the project:					
		Potentially Significant Impacts	Significant Unless Mitigated	Less Than Significant Impact	No Impact	
4.a.	Have a significant adverse effect, either directly or through habitat modifications, on any species identified as a candidate, sensitive, or special status species in local or regional plans, policies, or regulations, or by the California Department of Fish and Wildlife or U.S. Fish and Wildlife Service?				X	

development the Cor in the project	ussion: The project site is in a light industrial nunity of North Fair Oaks. The project parcel opment. Given the existing built-environment ounty's General Plan Sensitive Habitats Maphe near vicinity. Furthermore, the project propert parcels and will not modify the existing development.	Is are surrounded by light indiction to the North Fair Oaks area by there are no sensitive habit oposes to utilize the existing livelopment footprints.	ustrial and residential and upon review of ats on the project site built conditions of the
Sour	ce: County of San Mateo General Plan, Sen	isitive Habitats Map; Project L	_ocation.
4.b.	Have a significant adverse effect on any riparian habitat or other sensitive natural community identified in local or regional plans, policies, and regulations or by the California Department of Fish and Wildlife or U.S. Fish and Wildlife Service?		X
projec	ussion: There are no riparian habitats or other of site. See staff's discussion in Section 4.a. ce: County of San Mateo General Plan, Sen	above.	
4.c.	Have a significant adverse effect on federally protected wetlands as defined by Section 404 of the Clean Water Act (including, but not limited to, marsh, vernal pool, coastal, etc.) through direct removal, filling, hydrological interruption, or other means?		×
projec	ussion: There are no wetlands located on the site is located in a densely urbanized commete: Project Location.	ne project site or within the pro munity and the project parcels	oject vicinity as the s are entirely built-out
4.d.	Interfere significantly with the movement of any native resident or migratory fish or wildlife species or with established native resident migratory wildlife corridors, or impede the use of native wildlife nursery sites?		X
existing of any Furth	ussion: The project site is located in a densing built-environment of the surrounding area of fish or wildlife species or corridors, nor is the ermore, see staff's discussion in Section 4.a. ce: Project Location.	, the project would not interfe ne project in the vicinity of any	re with the movement

4.e.	Conflict with any local policies or ordinances protecting biological resources, such as a tree preservation policy or ordinance (including the County Heritage and Significant Tree Ordinances)?			X
resou deve	ussion: The project site is located in a dens irces as the entire project parcels contain de lopment on the project parcels and does not ce: Project Location; Project Plans.	velopment.	. The project pro	poses to utilize existing
4.f.	Conflict with the provisions of an adopted Habitat Conservation Plan, Natural Conservation Community Plan, other approved local, regional, or State habitat conservation plan?			X
Plans nearb	ussion: There are no adopted Habitat Cons , or other approved local, regional, or State b by vicinity. ce: California Department of Fish and Wildli anal Conservation Plans Map.	nabitat con	servation plans f	for the project site or
4.g.	Be located inside or within 200 feet of a marine or wildlife reserve?			X
	ussion: The project is not located inside or vice: U.S. Fish and Wildlife Services, Nationa			
4.h.	Result in loss of oak woodlands or other non-timber woodlands?			X
the pr	ussion: The project site does not support or oject site is located in a densely developed use: Project Location; Project Plans.			imber woodlands as

	Potentially Significant Impacts	Significant Unless Mitigated	Less Than Significant Impact	No Impact
5.a. Cause a significant adverse change in the significance of a historical resource as defined in CEQA Section 15064.5?				Х
Discussion: The project will not cause an adver- proposes to utilize existing on-site development the Furthermore, the project sites and existing building registers. Source: Project Location; Project Plans; San Ma and Issues, Chapter 5: Historical and Archaeolog Historic Preservation.	nat was constri gs are not liste teo County Ge	ucted within thed on any loca eneral Plan, O	ie last 25 year I or state histo verview Backg	s. orical ground
5.b. Cause a significant adverse change in the significance of an archaeological resource pursuant to CEQA Section 15064.5?				X
Discussion: The project will not cause an adver- project proposes to utilize existing on-site develop Furthermore, no new ground disturbance is neces Source: Project Location; Project Plans; San Ma	oment that was ssary to implen teo County Ge	s constructed we nent or operat eneral Plan, O	within the last e the propose	25 years d project
and Issues, Chapter 5: Historical and Archaeolog	lical Resource	5.		ground
	ical Resource	5.		X
5.c. Directly or indirectly destroy a unique paleontological resource or site or unique geologic feature? Discussion: The project parcels are entirely deverthe project does not include any ground disturbing paleontological resource or site or unique geological.	eloped urban l g activities tha	ots in a dense	ely urbanized a	X area.
paleontological resource or site or	eloped urban l g activities tha	ots in a dense	ely urbanized a the potential to	X area.

		Potentially Significant Impacts	Significant Unless Mitigated	Less Than Significant Impact	No Impact
6.a.	Expose people or structures to potential significant adverse effects, including the risk of loss, injury, or death involving the following, or create a situation that results in:				
	i. Rupture of a known earthquake fault, as delineated on the most recent Alquist-Priolo Earthquake Fault Zoning Map issued by the State Geologist for the area or based on other significant evidence of a known fault?			Х	
	Note: Refer to Division of Mines and Geology Special Publication 42 and the County Geotechnical Hazards Synthesis Map.				

Discussion: The San Andreas Fault system is the nearest significant fault to the project site. An earthquake on this fault system would have the potential to generate intense seismic shaking in the entire San Francisco Bay region including at the project site. According to review of the State Division of Mines and Geology Special Studies Zones Map, the project site is not located in or near a mapped Alquist-Priolo Earthquake Fault Zone or special study area where fault rupture is likely to occur. The project proposes to continue use of a K-8 school and allow for expansion of the school into three (3) existing neighboring buildings that were formerly used for office, storage, and child recreation. Since the project is considered to change the occupancy classification of the existing buildings, seismic upgrades will be required in compliance with the California Building Code. Furthermore, the project itself is not expected to generate rupture of an earthquake fault. Therefore, no further mitigation is required beyond compliance with the California Building Code.

Source: State of California, Division of Mines and Geology, Special Studies Zones Map, Palo Alto Quadrangle, July 1, 1974; Project Plans.

ii. Strong seismic ground shaking?	X
Discussion: See staff's discussion in Section 6.a.i.	above.
Source: See referenced sources in Section 6.a.i. a	bove.
iii. Seismic-related ground failure, including liquefaction and differential	X

Discussion: According to a geotechnical report of the project site prepared by BAGG Engineers, the project site is located in a liquefaction hazard zone where the effects of liquefaction could result in up to 1.2 inches of ground settlement. Furthermore, BAGG Engineers estimates differential settlements to be approximately 2/3 the total settlement between columns during a design level seismic event. That being said, the geotechnical report identifies that the structural engineer should

confirm that the existing foundations and building structures can accommodate such movements. All proposed renovation work is required to obtain a building permit. The building permit plan check process will ensure that the structural engineer has accounted for the identified differential settlement associated with the project site. Source: Geotechnical Engineering Investigation, BAGG Engineers, April 2016. X iv. Landslides? Discussion: The project parcels have been designated as areas with Landslide Susceptibility I based on information gathered from the U.S. Geological Survey. Such areas have the lowest susceptibility to soil instability and a decreased potential for occurrences of landslides. Furthermore, the project parcels are in a flat, urbanized area where landslides are not a concern. Source: United States Geological Survey, Landslide Susceptibility Map (for San Mateo County); Project Location. X v. Coastal cliff/bluff instability or erosion? Note to reader: This question is looking at instability under current conditions. Future, potential instability is looked at in Section 7 (Climate Change). Discussion: The project site is not located on a coastal cliff or bluff. Source: Project Location. X Result in significant soil erosion or the 6.b. loss of topsoil? Discussion: The project proposes to utilize existing development on the project parcels. No ground disturbing construction-related activities are proposed that would result in soil erosion or the loss of topsoil. Source: Project Plans. X Be located on a geologic unit or soil 6.c. that is unstable, or that would become unstable as a result of the project, and potentially result in on- or off-site landslide, lateral spreading, subsidence, severe erosion, liquefaction or collapse? Discussion: Despite the project parcels being in a flat, developed area, the project site consists of expansive soils and is in a liquefaction hazard zone making the project site subject to differential settlement as discussed in Section 6.a.iii. All proposed renovation work is required to obtain a building permit. The building permit plan check process will ensure that the existing buildings are in compliance with the recommendations of the applicable geotechnical report and the California Building Codes relative to expansive soils and liquefaction such that the project is not impacted by, or result in impacts from, expansive soils or liquefaction. Source: Geotechnical Engineering Investigation, BAGG Engineers, April 2016.

6.d.	Be located on expansive soil, as noted in the 2010 California Building Code, creating significant risks to life or property?	X
------	--	---

Discussion: The County of San Mateo is in a geological area that contains expansive soils such as clay loam and alluvial fans. Particularly, the project site consists of clay and sandy soils. All proposed renovation work is required to obtain a building permit. The building permit plan check process will ensure that the existing buildings are modified, as necessary, to resist the effects of expansive soils.

Source: Geotechnical Engineering Investigation, BAGG Engineers, April 2016.

6.e.	Have soils incapable of adequately supporting the use of septic tanks or alternative wastewater disposal systems	X
	where sewers are not available for the disposal of wastewater?	

Discussion: The project parcels will continue to be served by the Fair Oaks Sewer Maintenance District, managed by the County of San Mateo Department of Public Works (DPW). Therefore, the project does not require the use of a septic system or alternative wastewater disposal system. Furthermore, the County Department of Public Works has provided conditional approval of the project.

Source: Project Location; County of San Mateo Department of Public Works, Fair Oaks Sewer Maintenance District.

7.	CLIMATE CHANGE. Would the project:				
		Potentially Significant Impacts	Significant Unless Mitigated	Less Than Significant Impact	No Impact
7.a.	Generate greenhouse gas (GHG) emissions (including methane), either directly or indirectly, that may have a significant impact on the environment?			Х	

Discussion: The project will generate a temporary increase in GHG emissions from construction vehicles and equipment. However, any such emissions would be limited to a short duration of time during construction. Construction vehicles are subject to California Air Resources Board emission standards, and the construction equipment will primarily be used indoors for the renovation of existing buildings. Furthermore, Mitigation Measure 1 in Section 3.b. will help to further minimize any temporary increases in GHG emissions during construction. Furthermore, as discussed in Section 3.a. and 3.b. above, operation of the school will generate an increase in traffic; however, the California Air Resources Board (CARB) provides regulation over motor vehicle emissions in the State of California to ensure that operating emissions are minimized.

Source: Bay Area Air Quality Management District 2010 Clean Air Plan; Project Plans; California Air Resources Board.

7.b.	Conflict with an applicable plan (including a local climate action plan), policy or regulation adopted for the purpose of reducing the emissions of greenhouse gases?		X
Rener Sustathe profice lab sp mand proje vehic Coun availa and sthe profession of the profession of th	des strategies for reducing GHG emissions to gy Efficiency, Commercial and Industrial Energy Efficiency, Transportation, Alternative Fusinable Agriculture Practices, Off-Road Technoject includes reuse of the existing buildings, storage, and child recreation to uses in suppose, administrative offices). Building renoval actory California Green Building Standards and proposes to continue and expand the use le miles traveled and to continue encouraging spaces (127) relative to the number of party's Parking Regulations (Chapter 3 of the Cability of street parking along Edison Way dustaff to use alternative modes of transportation roject will not conflict with applicable plans actions. Ce: County of San Mateo Energy Efficiency Result in the loss of forestland or conversion of forestland to non-forest use, such that it would release signifi-	o eleven areas of focus including rgy Efficiency, Green Building Ouels, Waste Diversion, Water Efficiency, and Sequestration. Of the by renovating them from their form the second of the school's expansion (in ations will require to be in compliant California Energy Codes. Ad of school shuttles for students and carpooling. The reduced number of the school shuttles for students and carpooling. The reduced number of the school shuttles for students and carpooling. The reduced number of the spaces required (144), puriounty's Zoning Regulations), and the such as school shuttles or care dopted for the purpose of reducing the second shuttles or care dopted for the purpose of reducing the second shuttles or care dopted for the purpose of reducing the second shuttles or care dopted for the purpose of reducing the second shuttles.	g Residential prdinance, iciency, hese categories, ormer uses as i.e., classrooms, iance with ditionally, the nd staff to reduce ber of on-site suant to the dithe limited icourage students rpool. Therefore, ng GHG
	cant amounts of GHG emissions, or significantly reduce GHG sequestering?		
North	ussion: The project site is located in a light Fair Oaks community and therefore will not ce: Project Location.	industrial zoned district of the de have any impact on forestlands	ensely developed
7.d.	Expose new or existing structures and/or infrastructure (e.g., leach fields) to accelerated coastal cliff/bluff erosion due to rising sea levels?		×
baysl		e County of San Mateo Sea Cha oing and sea level rise, the proje	nge Program th

Source: Project Location; County of San Mateo Sea Change, Bayshore Inundation Maps.

×
×
flood hazard area. urance Rate Map, Community Panel
X

		Potentially Significant Impacts	Significant Unless Mitigated	Less Than Significant Impact	No Impact
8.a.	Create a significant hazard to the public or the environment through the routine transport, use, or disposal of hazardous materials (e.g., pesticides, herbicides, other toxic substances, or radioactive material)?			X	

Discussion: The project proposes to renovate existing buildings that were formerly used for office, storage, and child recreation to accommodate expansion of the existing school use located at 3375 Edison Way. The buildings that will be utilized for the school's expansion were constructed in the early 1990s, when friable asbestos products and lead-based paint were not commonly used in construction. Therefore, the proposed building renovations are not expected to involve the transport, use, or dispose of hazardous materials.

It is expected that the school would use and store cleaning and maintenance supplies for the facilities; however, any such supplies would be limited in quantity and are expected to be commonly used supplies for general cleaning and maintenance purposes. Therefore, the project's long-term operation would not result in the introduction of significantly hazardous materials.

8.b.	Create a significant hazard to the public or the environment through reasonably foreseeable upset and accident conditions involving the release of hazardous materials into the environment?			X
	ussion: See staff's discussion in Section 8.a			
8.c.	Emit hazardous emissions or handle	above and Section	x X	
0.0.	hazardous or acutely hazardous materials, substances, or waste within one-quarter mile of an existing or proposed school?			
Disc emit	ussion: Despite the project site's existing ar any hazardous emissions. See staff's discus	nd proposed use as sion in Section 8.a	a school, the school will above.	not
Sour	ce: Project Plans.			
8.d.	Be located on a site which is included on a list of hazardous materials sites compiled pursuant to Government Code Section 65962.5 and, as a result, would it create a significant hazard to the public or the environment?			X
Disc Haza	ussion: The project site is not considered a rdous Waste and Substance Site List posted	hazardous materia by the California D	site, according to the late epartment of Toxic Subst	est
Cont State Leak as Sp poter over haza Sour	rol (mandated by Government Code Section Water Resources Control Board GeoTracke ing Underground Storage Tanks (LUST) cleabills, Leaks, Investigations, and Cleanups sitestially hazard sites, the nearest open cleanup 1,000 ft. to the east of the project parcels. The dous materials site. ce: California Department of Toxic Substanctist; State Water Resources Control Board, George Control Board,	65962.5). Furthern r which tracks regulate nup sites, Cleanupes), and Land Disposite (for soil and gracefore, the projectes Control, Hazard	nore, according to review latory data and database. Program Sites (formerly last Sites among other typoundwater contamination twill not be located on a	of the s for known bes of i) is

8.f.	For a project within the vicinity of a private airstrip, result in a safety hazard for people residing or working in the project area?		X.
100	ussion: The project site is not located within	the vicinity of any known priva	ite airstrip.
Sour	ce: Project Location.		
8.g.	Impair implementation of or physically interfere with an adopted emergency response plan or emergency evacuation plan?	×	
with the not provide significant meas	ce: Project Plans; Final Traffic Impact Analys	buildings on private property. sting development. While the dent enrollment and staffing in and mitigation measures recognificant level for the area, thus evacuation plans for the area traffic impacts and recommend is for Synapse School Expansion	The project does proposed school creases, a traffic ommended to s, reducing any a to a less than ded mitigation
Hexag	gon Transportation Consultants, Inc., dated Ja	anuary 19, 2016.	
8.h.	Expose people or structures to a signifi- cant risk of loss, injury or death involving wildland fires, including where wildlands are adjacent to urbanized areas or where residences are intermixed with wildlands?		×
in clos	ssion: The project site is in the densely urbase proximity to any wildlands.	anized area of North Fair Oaks	s and therefore not
Source	e: Project Location.		
8.i.	Place housing within an existing 100-year flood hazard area as mapped on a Federal Flood Hazard Boundary or Flood Insurance Rate Map or other flood hazard delineation map?		×
	ssion: The project area is not located within se any housing.	a 100-year flood hazard area	and does not
Manag	e: County of San Mateo General Plan, Natur gement Agency, Flood Insurance Rate Map, (er 16, 2012.		

8.j.	Place within an existing 100-year flood hazard area structures that would impede or redirect flood flows?				Х
	ussion: See staff's discussion in Section 8.i				
8.k.	Expose people or structures to a signifi- cant risk of loss, injury or death involving flooding, including flooding as a result of the failure of a levee or dam?				×
the p	ussion: According to FEMA flood maps and roject parcels are not within an area that coudam or levee.				
Eme	rce: Project Location; County of San Mateo or rgency Management Agency, Flood Insurance tive October 16, 2012.	General Plar e Rate Map	ո, Natural Ha , Communitչ	azards Map; Fe y Panel 060810	ederal 00302E,
81.	Inundation by seiche, tsunami, or mudflow?				X
parce	ussion: According to the San Mateo County els are not located in a tsunami or seiche inui ed in a flat, densely developed urban area wi rds of concern.	dation area	. Furthermo	ore, the project	parcels are
Sour	ce: San Mateo County General Plan Natura	Hazards A	Aan: Project	Location	

9.	HYDROLOGY AND WATER QUALITY. \	Nould the proj	ect:		
		Potentially Significant Impacts	Significant Unless Mitigated	Less Than Significant Impact	No Impact
9.a.	Violate any water quality standards or waste discharge requirements (consider water quality parameters such as temperature, dissolved oxygen, turbidity and other typical stormwater pollutants (e.g., heavy metals, pathogens, petroleum derivatives, synthetic organics, sediment, nutrients, oxygen-demanding substances, and trash))?				X

Discussion: The project does not introduce any new impervious suparcels. Therefore, the project would not violate any water quality superequirements of the County's Drainage Policy or Municipal Regional be no changes to the existing footprints of development or to any explacitities.	tandards or discharge Stormwater Permit as there will
Source: Project Plans; County of San Mateo Drainage Policy; Coul Regional Stormwater Permit.	nty of San Mateo Municipal
9.b. Significantly deplete groundwater supplies or interfere significantly with groundwater recharge such that there would be a net deficit in aquifer volume or a lowering of the local groundwater table level (e.g., the production rate of pre-existing nearby wells would drop to a level which would not support existing land uses or planned uses for which permits have been granted)?	X
Discussion: The project parcels are served by public water service Service Company. The project proposes no changes to the existing have any impact on groundwater.	from the California Water developed parcels that would
Source: Project Plans; Project Location.	
9.c. Significantly alter the existing drainage pattern of the site or area, including through the alteration of the course of a stream or river, in a manner that would result in significant erosion or siltation on- or off-site?	X
Discussion: The project proposes no alterations to the existing dra as the existing project parcels are completely covered with impervious the built site conditions are proposed.	
Source: Project Plans.	
9.d. Significantly alter the existing drainage pattern of the site or area, including through the alteration of the course of a stream or river, or significantly increase the rate or amount of surface runoff in a manner that would result in flooding onor off-site?	×
Discussion: See staff's discussion in Section 9.c. above. Source: See referenced source in Section 9.c. above.	

9.e.	Create or contribute runoff water that would exceed the capacity of existing or planned stormwater drainage systems or provide significant additional sources of polluted runoff?		X
to the	ussion: The project proposes no changes to existing drainage patterns. ce: Project Plans.	the existing dev	relopment conditions of the site or
9,f.	Significantly degrade surface or ground- water water quality?		X
		- 74 - 60 - 100 - 1	
the vi serve grour	ussion: The project proposed no changes to cinity. Furthermore, the project will utilize exict by the California Water Service Company. Indwater water quality. ce: Project Plans.	sting developme	ge patterns on the project site or in ent which will continue to be project will not have any impact or

10.	LAND USE AND PLANNING. Would	the project:			
		Potentially Significant Impacts	Significant Unless Mitigated	Less Than Significant Impact	No Impact
10.a.	Physically divide an established community?				Х

Discussion: The project site is located along a row of developed parcels zoned light industrial where existing uses include office, research, warehouse, indoor sports, and student education and enrichment. Furthermore, the project proposes to utilize existing development, part of which is already being used as a school facility. Therefore, the project will not physically divide an established community.

Source: Project Plans; Project Location.

10.b.	Conflict with any applicable land use plan, policy or regulation of an agency with jurisdiction over the project (including, but not limited to, the general plan, specific plan, local coastal	X	
	program, or zoning ordinance) adopted for the purpose of avoiding or mitigating an environmental effect?		

Discussion: According to the North Fair Oaks (NFO) Community Plan, the land use designation for the project parcels is Industrial Mixed Use which allows a medium to high density of land uses, primarily focused on industrial uses while allowing a mix of secondary commercial, public, and institutional uses (such as schools/training and sports facilities). Zoning for the project parcels is Light Industrial/Edison/North Fair Oaks (M-1/Edison/NFO) which currently does not allow for primary or middle school uses. Since adoption of the NFO Community Plan in 2011, the County has been completing a phased rezoning of the community's neighborhoods in order to provide consistency between the more recent land use designations identified in the NFO Community Plan and the older zoning designations. The Edison Way corridor zoning update, which includes the project parcels, is expected to commence in 2018 and is expected to accommodate school uses. Until such time, the existing Synapse School facility is considered a non-conforming use³ as it was permitted by the County to locate at its current location, 3375 Edison Way, in 2010 under a determination that the school use was compatible with the land uses allowed in the M-1/Edison/NFO Zoning District.

Pursuant to Chapter 4 of the County Zoning Regulations pertaining to Zoning Non-Conformities, the expansion of a non-conforming use is subject to a non-conforming use permit. In order to grant a non-conforming use permit, the applicable decision making body (i.e., Planning Commission) must make the finding that the establishment, maintenance and/or conducting of the use will not, under the circumstances of the particular case, result in a significant adverse impact to coastal resources, or be detrimental to the public welfare or injurious to property or improvements in said neighborhood. The proposed project includes the request for a non-conforming use permit. Therefore, no mitigation is required.

The project also includes the request for a reduction in off-street parking spaces as part of the nonconforming use permit. Based on the application of off-street parking standards stipulated in Chapter 3 of the County Zoning Regulations for the four buildings that will be used to accommodate the expanded school, the number of required off-street parking spaces is 144. The existing developed project parcels provide 127 off-street parking spaces, thereby generating a deficiency of 17 parking spaces. After implementation of the proposed project, the school will remain K-8, thus not generating any student demand for parking spaces. Furthermore, at full student capacity (260 students), the school expects to have a total staff of 58, including 47 full-time staff and 11 parttime staff. A Memorandum to the Traffic Impact Analysis, dated July 22, 2016 and prepared by Hexagon Transportation Consultants, Inc., estimated that approximately 10 staff members would participate in the school shuttle program, thus, potentially reducing staff's parking demand. Nonetheless, at full staff, a total of 58 of the 127 provided parking spaces would be filled; thus, leaving 69 parking spaces available on-site for visitors or other uses. Given that the school serves young children, K-8, parking demand temporarily increases during morning drop-off and afternoon pick-up. Otherwise, the school is not expected to generate much parking demand beyond staff and occasional visitors (including parents). Therefore, Synapse is proposing to use the parking area between the 3425 Edison and 3375 Edison buildings for outdoor activities after morning drop-off and before afternoon pick-up. In order to ensure that sufficient parking is provided to serve the school,

³A non-conforming use, pursuant to Section 6132(14) of the County of San Mateo Zoning Regulations, is defined as any legal land use that does not conform with the uses permitted by the zoning regulations currently in effect.

the fo	llowing mitigation measures are proposed:		
	ation Measure 2: All staff members who dr ol's on-site parking lot,	ive to the school shall be requ	ired to park in the
	ation Measure 3: All 127 on-site parking sp be maintained in a clear and visible manner		
Coun	ce: North Fair Oaks Community Plan; Coun ty of San Mateo Permit Records; Memorand gon Transportation Consultants, Inc., dated	lum to the Traffic Impact Anal	llations and Map; ysis, prepared by
10.c.	Conflict with any applicable habitat conservation plan or natural community conservation plan?		X
	ussion: The project would not conflict with a	any habitat conservation plan	or natural community
Sour	ce: California Department of Fish and Wildli onal Conservation Plans Map.	fe, Habitat Conservation Plan	nning, California
10.d.	Result in the congregating of more than 50 people on a regular basis?	×	
institu school Section	ot parcels is Industrial Mixed Use which allow utional uses such as schools/training and spool has the potential to generate parking and to on 10.b. and Section 16. which includes furth namended mitigation measures related to increat.	orts facilities. The intensity of traffic impacts to the area. Se her discussion on the potentia	use for the K-8 ee staff's discussion in il impacts and the
Sour	ce: Project Plans; See referenced sources i	n Section 10.b, and Section 1	6.
10.e.	Result in the introduction of activities not currently found within the community?		X
Ediso	ussion: The project involves an expansion of the way into the neighboring buildings at 3355 of does not introduce activities not currently force: Project Plans.	5, 3345, and 3425 Edison Wa	lity located at 3375 ly. Therefore, the
10.f.	Serve to encourage off-site development of presently undeveloped areas or increase development intensity of already developed areas (examples include the introduction of new or expanded public utilities, new industry, commercial facilities or recreation activities)?		X

Discussion: The project involves the expansion of an existing private K-8 school. The school is located in a densely urbanized community and serves a relatively small population of the overall regional area. The project includes converting existing buildings formerly used for storage, office, and child recreation into additional school facility uses. Thus, the project will not encourage off-site development of any undeveloped areas or increase development intensities of already developed areas.

Source: Project Location; Project Plans.

10.g.	Create a significant new demand for housing?				Х
-------	--	--	--	--	---

Discussion: The project would not create a significant new demand for housing as the project involves the expansion of a private K-8 school that serves a relatively small population of the overall existing regional area.

Source: Project Location; Project Plans.

11.	MINERAL RESOURCES. Would the proje	ect:			
		Potentially Significant Impacts	Significant Unless Mitigated	Less Than Significant Impact	No Impaci
11.a.	Result in the loss of availability of a known mineral resource that would be of value to the region or the residents of the State?				X
Miner	ssion: The project parcel does not contain al Resources Map of the County's General F e: San Mateo County General Plan, Minera	Plan.		es, according t	to the
11.b.	Result in the loss of availability of a locally important mineral resource recovery site delineated on a local				X

Discussion: See staff's discussion in Section 11.a. above.

Source: See referenced source in Section 11.a. above.

general plan, specific plan or other land

use plan?

		Potentially Significant Impacts	Significant Unless Mitigated	Less Than Significant Impact	No Impact
12.a.	Exposure of persons to or generation of noise levels in excess of standards established in the local general plan or noise ordinance, or applicable standards of other agencies?			X	

Discussion: The project will generate short-term noise associated with construction-related activities; however, such noises will be temporary, where volume and hours are regulated by Section 4.88.360 (*Exemptions*) of the County Noise Ordinance.

The County's Noise Ordinance prohibits the generation of exterior noise levels at receiving residences from exceeding 55 dBA in any cumulative 30-minute period of any daytime hour (7:00 a.m. to 10:00 p.m.) to 70 dBA in any 1-minute period of any daytime hour. Additionally, the project parcels are located in a designated Noise Impact Area, defined as those areas experiencing noise levels of 60 Community Noise Equivalent Level (CNEL) or greater, according to the County of San Mateo General Plan, Community Noise Map.

The majority of school activities will continue to be conducted indoors and therefore, not result in noise levels in excess of any established noise standards. The school does provide on-site outdoor recreational areas; however, such existing areas are located at the rear of the project site, adjacent to the railroad tracks, or within the confines of areas gated from the Edison Way roadway and residential properties on the opposite side of Edison Way. Existing outdoor recreation areas will continue to be utilized; however, given the nature of the school use and schedule, outdoor activities that could generate increased noise levels in the area would be limited to short periods of time during weekday daytime hours when residents are typically at work. Additionally, the adjacent Southern Pacific Railroad tracks (to the north) and Edison Way (to the south) provide buffers to the residential neighborhoods beyond, while institutional/industrial land uses are located on the adjacent east and west sides of the project parcels. Therefore, the project is not expected to generate noise or expose persons to noise in excess of any established standards.

Source: County of San Mateo General Plan, Community Noise Map; County of San Mateo Noise Ordinance; Project Plans.

12.b.	Exposure of persons to or generation	×	
	of excessive ground-borne vibration or		
	ground-borne noise levels?		

Discussion: Exterior construction work associated with the implementation of the project will be limited as the project proposes to utilize existing buildings and site improvements. However, construction activities may generate ground-borne vibration or noise levels, but any such vibration or levels would be temporary and localized to the project site so as to not result in a significant impact to persons or the area.

Source: Project Plans.

12.c. A significant permanent increase in ambient noise levels in the project vicinity above levels existing without the project?	X
Discussion: The project is not expected to cause a significant permane noise levels in the area as a majority of the school activities occurs indoo a minimal increase in student capacity (40 students) from the school's curthermore, see staff's discussion in Section 12.a. above.	ors and the project proposes
Source: Project Plans; See referenced sources in Section 12.a. above.	
12.d. A significant temporary or periodic increase in ambient noise levels in the project vicinity above levels existing without the project?	X
Discussion: Throughout the duration of construction, a temporary incre associated with an active construction site would be generated. Howeve be limited to construction hours and level standards regulated by the Couconstruction. Therefore, any temporary increases will be less than signif Source: County of San Mateo Noise Ordinance.	er, such noise levels would unty's Noise Ordinance for
12.e. For a project located within an airport land use plan or, where such a plan has not been adopted, within 2 miles of a public airport or public use airport, exposure to people residing or working in the project area to excessive noise levels?	X
Discussion: The project is not located within an area regulated by an ai 2 miles of a public airport.	rport land use plan or within
Source: Project Location.	
12.f. For a project within the vicinity of a private airstrip, exposure to people residing or working in the project area to excessive noise levels?	X
Discussion: The project is not located within the vicinity of any known p Source: Project Location.	rivate airstrip.

13.	POPULATION AND HOUSING. Would th	ne project:			
		Potentially Significant Impacts	Significant Unless Mitigated	Less Than Significant Impact	No Impact
13.a.	Induce significant population growth in an area, either directly (for example, by proposing new homes and businesses) or indirectly (for example, through extension of roads or other infrastructure)?				Х

Discussion: The project involves the expansion of an existing private K-8 school. The school is located in a densely urbanized community, will utilize existing development, and serves a relatively small population of the overall regional area. Current student enrollment is 220 students and the project proposes to increase enrollment to 260 students. Thus, the project will not induce significant population growth.

Source: Project Plans.

13.b.	Displace existing housing (including low- or moderate-income housing), in an area that is substantially deficient in housing, necessitating the construction		×
	of replacement housing elsewhere?		

Discussion: The project proposes to utilize existing office/industrial developed parcels to accommodate the expansion of an existing K-8 private school. Therefore, no housing will be displaced by the project.

Source: Project Location; Project Plans.

14. PUBLIC SERVICES. Would the project result in significant adverse physical impacts associated with the provision of new or physically altered government facilities, the need for new or physically altered governmental facilities, the construction of which could cause significant environmental impacts, in order to maintain acceptable service ratios, response times or other performance objectives for any of the public services:

		Potentially Significant Impacts	Significant Unless Mitigated	Less Than Significant Impact	No Impact
14.a.	Fire protection?				Х
14.b.	Police protection?				Х
14.c.	Schools?				Х
14.d.	Parks?				Х

14.e.	Other public facilities or utilities (e.g., hospitals, or electrical/natural gas supply systems)?	X
-------	---	---

Discussion: The project proposes to expand an existing K-8 private school into existing neighboring buildings and will not involve any new or physically altered government facilities or increase the need for new or physically altered government facilities.

Source: Project Plans.

		Potentially Significant	Significant Unless	Less Than Significant	No
		Impacts	Mitigated	Impact	Impact
15.a.	Increase the use of existing neighborhood or regional parks or other recreational facilities such that significant physical deterioration of the facility would occur or be accelerated?				Х
and th	ession: The project will provide on-site (indo nerefore will not result in an increase in use o ational facilities that could cause significant d	of any neighbo	rhood or regio	l areas for studenal parks or o	dents ther
	ce: Project Plans.				

Discussion: The project does not involve recreational facilities beyond what will be provided on-site for students. Any provided on-site recreational facilities will utilize existing development.

Source: Project Plans.

environment?

recreational facilities which might have an adverse physical effect on the

		Potentially Significant Impacts	Significant Unless Mitigated	Less Than Significant Impact	No Impact
16, a .	Conflict with an applicable plan, ordinance or policy establishing measures of effectiveness for the performance of the circulation system, taking into account all modes of transportation including mass transit and non-motorized travel and relevant components of the circulation system, including, but not limited to, intersections, streets, highways and freeways, pedestrian and bicycle paths, and mass transit?		X		

Discussion: A Traffic Impact Analysis (TIA) for the project has been prepared to comply with transportation requirements of the County of San Mateo, Redwood City, Town of Atherton, City of Menlo Park, and the California Department of Transportation (Caltrans), as key intersections of study for the project included intersections within these jurisdictions. Of 26 key intersections studied, 4 will be significantly impacted by project-related traffic due to increased vehicle delay. These impacted intersections and the recommended mitigation measures to reduce the impacts to a less than significant level are discussed in Section 16.d. One additional intersection, Middlefield Road and Woodside Road (State Route 84), is part of the San Mateo County Congestion Management Program (CMP) network; however, the project will not have any impact to the level of service of this intersection, as described in Section 16.b. Furthermore, the project will not add more than 100 peak hour vehicle trips to the CMP network.

The TIA also analyzes queuing at 5 key intersections in the area, as identified in Section 16.d. below. With the exception of the Bay Road/Woodside Road intersection, the turn pockets were determined to be adequate to accommodate the estimated maximum queues under existing, background, and cumulative conditions. Queuing impacts to the Bay Road/Woodside Road intersection were determined to be minimal as the project trips would increase the queue by less than one vehicle. See Section 16.d. for further discussion and the recommended mitigation measures that will reduce project-related traffic impacts to a less than significant level.

Source: Final San Mateo County Congestion Management Program, 2015, City/County Association of Governments of San Mateo County; Final Traffic Impact Analysis for Synapse School Expansion Project, prepared by Hexagon Transportation Consultants, Inc., dated January 19, 2016; Memorandum to the Traffic Impact Analysis, prepared by Hexagon Transportation Consultants, Inc., dated July 22, 2016.

16.b.	Conflict with an applicable congestion management program, including, but not limited to, level of service standards and travel demand measures, or other standards established by the County congestion management agency for designated roads or highways?		X
Mated identi Middle	ission: The project is estimated to add few of County Congestion Management Program fied to have any impacts to the level of service field Road and Woodside Road (State Roud project that is included in the CMP networks	's (CMP) network. Furthermore, the ce standards or travel demand mean te 84), which is the only identified ke	project is not sures of
of Go	ce: Final San Mateo County Congestion Ma vernments of San Mateo County; Final Traff ct, prepared by Hexagon Transportation Cor	ic Impact Analysis for Synapse Scho	ool Expansion
16.c.	Result in a change in air traffic patterns, including either an increase in traffic levels or a change in location that results in significant safety risks?		X
Discu	ssion: The project will not have any impact will utilize existing development and does	ts on air traffic patterns as the expar	nsion of the
Source	e: Project Plans.		
16.d.	Significantly increase hazards to a design feature (e.g., sharp curves or dangerous intersections) or incompatible uses (e.g., farm equipment)?	X	

Discussion: The Traffic Impact Analysis (TIA), prepared by Hexagon Transportation Consultants, Inc. (Hexagon), for the project provides analysis on intersection level of service impacts and queuing impacts that would be generated by the project, which have the potential to increase roadway hazards. The following summarizes the conclusions from the TIA and identifies the recommended mitigation measures to reduce any significant impacts to a less than significant level.

INTERSECTION LEVEL OF SERVICE IMPACTS

Hexagon studied 26 intersections in the North Fair Oaks Community to determine intersection level of service impacts under cumulative plus project conditions. Of the 26 studied intersections, 4 are determined to be significantly impacted due to an increase in vehicle delay. Below identifies the 4 impacted intersections and the recommended mitigation measures to reduce the impacts to a less than significant level.

Edison Way and 5th Avenue

Based on a Memorandum from Hexagon, dated July 22, 2016, Synapse School proposes to reduce impacts to the Edison Way and 5th Avenue intersection by the implementation of a school shuttle program to reduce vehicle trips generated by the school. The shuttle program is available for both students and staff for morning drop-offs and afternoon pick-ups. The shuttle program, along with carpooling, would reduce vehicle trips generated by the increased student capacity and mitigate the impact at the Edison Way and 5th Avenue intersection to a less than significant level provided AM

peak hour trips do not exceed 275 trips. Therefore, the following mitigation measure is recommended to ensure that the project does not exceed 275 AM peak hour trips:

<u>Mitigation Measure 4</u>: Normal operation of the school shall not exceed 275 morning peak hour trips. The morning peak hour is defined as the highest one-hour period between 7:00 a.m. - 9:00 a.m. during which the maximum traffic generated by the school occurs.

The applicant shall retain a third-party traffic consultant to count the trip generation of the school, which would include counting the school driveways plus counting any school-related traffic that is dropping off students along Edison Way or any of its cross-streets. The third-party consultant will conduct the counts over three (3) weekdays (a Tuesday, Wednesday, and/or Thursday) in October and March of each school year, excluding scheduled school holidays. The trip count shall be the average of the three weekday counts. Concurrent with the trip counts, the third-party traffic consultant shall conduct a queuing analysis for on-street queuing due to driveway back-up at the designated on-site pick-up/drop-off points for the school. The data from the traffic counts shall be submitted to the County of San Mateo Public Works Roadway Traffic Services Division and the Current Planning Section of the County of San Mateo Planning and Building Department in a report for review and acceptance. The County may also choose to conduct its own monitoring if desired.

If the monitoring shows that the trip cap is exceeded, then the applicant shall have 30 days to prepare and submit a Transportation Demand Management (TDM) Program that incorporates measures to reduce the number of trips below the trip cap, and shall have an additional 30 days to implement the TDM Program in order to bring the site into compliance with the trip cap. Measures included in the TDM Program may include, but shall not be limited to, staggering start times, adding shuttle buses, initiating a carpooling program, and offering staff incentives to take alternative transportation. A subsequent monitoring will be conducted by the County 30 days following implementation of the TDM Program. If the subsequent monitoring indicates that the site still exceeds the trip cap, then the applicant may need to resort to reducing student enrollment accordingly to bring the site into compliance with the trip cap. Non-compliance evidenced by the subsequent monitoring may also result in review of the use permit by the Planning Commission.

<u>Mitigation Measure 5</u>: The applicant shall provide, upon request by the County, shuttle bus logs for all shuttle buses serving the school. The shuttle logs shall show the number of students dropped off at the school site each day.

<u>Mitigation Measure 6</u>: The maximum student enrollment shall not exceed 260 students. The applicant shall submit an annual report stating the total number of students and staff attending or working at the school prior to the beginning of each school year. Any increase in student enrollment beyond 260 students shall require an amendment to the Non-Conforming Use Permit and shall require an updated Traffic Impact Analysis.

Fair Oaks Avenue and Marsh Road

In order to reduce the project impacts at the Fair Oaks Avenue and Marsh Road intersection to a less than significant level, which requires improving the level of service at this intersection to a Level of Service (LOS) C, the following mitigation measure is recommended:

<u>Mitigation Measure 7</u>: The applicant shall install a left-turn refuge lane on Marsh Road, within the current roadway width, to improve the intersection operation.

Middlefield Road and 5th Avenue and Middlefield Road and 2nd Avenue

In order to reduce the project impacts at the Middlefield Road and 5th Avenue intersection and Middlefield Road and 2nd Avenue intersection to a less than significant level, which requires improving the average and worst movement delays at these intersection to a less than 4-second increase from no-project conditions, the following mitigation measure is recommended:

Mitigation Measure 8: The school shall stagger the start and end times by one hour with

85 students starting one hour earlier during the 7:00 a.m. - 8:00 a.m. hour and ending during the 2:00 p.m. - 3:00 p.m. hour to reduce AM peak-hour trips.

VEHICLE QUEUING IMPACTS

Hexagon analyzed vehicle queuing at five intersections to determine whether the project would significantly increase vehicle queues beyond the capacity of the turn pockets at the following intersections:

- 1. El Camino Real (State Route 82) and 5th Avenue
- 2. Bay Road and Woodside Road (State Route 84)
- 3 Middlefield Road and Woodside Road (State Route 84)
- 4. US 101 northbound off-ramp and Marsh Road
- 5. US 101 southbound off-ramp and Marsh Road

With the exception of the Bay Road/Woodside Road intersection, the turn pockets were determined to be adequate to accommodate the estimated maximum queues under existing, background, and cumulative conditions.

The queueing analysis found that the southbound left-turn queue at the Bay Road/Woodside Road intersection would exceed the vehicle storage capacity during the AM peak hour under cumulative no-project conditions. However, the project trips would only increase the queue by less than one vehicle. Therefore, the project would result in a minimal increase in vehicle queuing impacts at the Bay Road/Woodside Road intersection. To monitor queuing associated with the proposed project over the long-term, Mitigation Measure 4, above, requires that an annual queuing analysis be submitted to the County for review and acceptance.

Additionally, in order to ensure that vehicle queuing on-site is minimized during drop-off and pick-up, the following mitigation measure is recommended:

<u>Mitigation Measure 9</u>: The school shall provide designated staff or parents to assist in the on-site management of drop-off and pick-up operations.

Source: Final Traffic Impact Analysis for Synapse School Expansion Project, prepared by Hexagon Transportation Consultants, Inc., dated January 19, 2016; Memorandum to the Traffic Impact Analysis, prepared by Hexagon Transportation Consultants, Inc., dated July 22, 2016.

1	16.e.	Result in inadequate emergency		X
		access?		

Discussion: The project does not propose any changes to existing access onto the project parcels for emergency services. Furthermore, the Menlo Park Fire Protection District has reviewed the project and provided conditional approval.

Source: Project Plans; Menlo Park Fire Protection District.

16.f.	Conflict with adopted policies, plans, or programs regarding public transit, bicycle, or pedestrian facilities, or otherwise decrease the performance or safety of such facilities?			X
pedes use ai conflic	ssion: The project does not require or propertian facilities. Given that the project will utind potential expansion of a private shuttle pot with any adopted policies or decrease the	lize existing develo	pment, and includ and staff, the pro	es continued ject will not
sourc	e: Project Plans.	1		T
	Causa nationable increase in necleatrian		1.0	
16.g.	Cause noticeable increase in pedestrian traffic or a change in pedestrian patterns?		X	
Discu expan under walk to	traffic or a change in pedestrian	school is 220, where expected that any	ent population with re the maximum en local students, or	nrollment

17.	UTILITIES AND SERVICE SYSTEMS. Would the project:					
		Potentially Significant Impacts	Significant Unless Mitigated	Less Than Significant Impact	No Impact	
17.a.	Exceed wastewater treatment requirements of the applicable Regional Water Quality Control Board?				X	

Discussion: The project parcels are served by the Fair Oaks Sewer Maintenance District, which is managed and regulated by the County of San Mateo Department of Public Works (DPW). Thus, wastewater treatment for the project parcels are not regulated by the Regional Water Quality Control Board. Furthermore, the Fair Oaks Sewer Maintenance District has provided conditional approval of the project.

Source: Project Location; County Department of Public Works, Fair Oaks Sewer Maintenance District.

17.b. Require or result in the construction of new water or wastewater treatment facilities or expansion of existing	Х	
facilities, the construction of which could cause significant environmental effects?		
Discussion: The project parcels will continue to be served by the Fair District (via the County of San Mateo Department of Public Works) and Company, both of which have provided (conditional) approval of the proper Department of Public Works has indicated that the existing downstream evaluated to determine if there is sufficient capacity to accommodate an for the proposed project, such evaluation would be required at the building expectation that any potential upgrades to the sewer district's facilities significant environmental effects given that the service district area conscommunity. Source: Project Plans; California Water Service Company; County Department Oaks Sewer Maintenance District.	the California Water bject. While the Con a sewer mains must my additional sewag ing permit stage, ar es would result in a sists of a densely un	er Service unty be le demand nd there is ny rbanized
17.c. Require or result in the construction of new stormwater drainage facilities or expansion of existing facilities, the construction of which could cause significant environmental effects?		Х
Discussion: See staff's discussion in Section 9.a. above. Source: See referenced sources in Section 9.a. above.		
17.d. Have sufficient water supplies available to serve the project from existing entitlements and resources, or are new or expanded entitlements needed?		X
Discussion: The project parcels will continue to be served by the Californian, who has provided approval of the project with no conditions.	ornia Water Service	9
Source: Project Plans; California Water Service Company. 17.e. Result in a determination by the wastewater treatment provider which serves or may serve the project that it has adequate capacity to serve the project's projected demand in addition to the provider's existing commitments?	X	
Discussion: See staff's discussion in Section 17.b. above. Source: See referenced sources in Section 17.b. above.	4	

17.f. Be served by a landfill with insufficient permitted capacity to accommodate the project's solid waste disposal needs?	X
Discussion: The County of San Mateo has contracted with for the North Fair Oaks area, which includes the project pare Recology runs through 2020. Recology transfers solid wasted Disposal Center. Shoreway Recycling and Disposal Center applicable, including recycling of qualified materials when fematerials to the Ox Mountain Landfill. While the project may disposal, any such increase will be minimal given the increms chool's current operating capacity. Therefore, the project woolid waste. Source: Recology San Mateo County; Project Plans.	s. The County's contract with pick-up to Shoreway Recycling and en distributes the waste materials as lible and transferring unrecyclable esult in an increase in solid waste establincrease in students from the
17.g. Comply with Federal, State, and local statutes and regulations related to solid waste?	X
Discussion: The California Integrated Waste Management amount of solid waste that is being disposed of into landfills source reduction, recycling, and composting. As discussed Recycling and Disposal Center transports recyclable materia with residual waste being transferred to the Ox Mountain Lat Center's function in the solid waste disposal process for the the project parcels, increases efforts for recycling and helps that is being diverted to the landfill.	maximizing the use of feasible Section 17.f. above, Shoreway to specialized processing facilities fill. Shoreway Recycling and Disposal orth Fair Oaks area, which includes decrease the amount of solid waste
Source: California Integrated Waste Management Act of 19	9.
17.h. Be sited, oriented, and/or designed to minimize energy consumption, including transportation energy; incorporate water conservation and solid waste reduction measures; and incorporate solar or other alternative energy sources?	X
Discussion: The project will utilize existing buildings to accesshool. While minimal exterior improvements are needed, in necessary to change their former use as storage, office, and As such, any proposed renovation work will be required to counder the California Green Building Standards Code as well Source: Project Plans.	erior renovation of the buildings will be hild recreation to school-related use. apply with mandatory requirements

17.i.	Generate any demands that will cause a public facility or utility to reach or exceed its capacity?	X	
-------	--	---	--

Discussion: The project parcels will continue to be served by municipal water and sewer. The project has been reviewed by the California Water Service Company and the Fair Oaks Sewer Maintenance District, who have provided (conditional) approvals. In addition, while the project will generate additional traffic, a traffic impact analysis prepared by Hexagon Transportation Consultants, Inc. has concluded that any increases in traffic can be mitigated to a less than significant level, subject to recommended Mitigation Measures 4-8. See Section 16. above. Furthermore, the County Department of Public Works has reviewed and conditionally approved the traffic impact analysis and recommended mitigation measures.

Source: Project Location; See referenced sources in Section 16, above.

18.	MANDATORY FINDINGS OF SIGNIFICANCE.						
		Potentially Significant Impacts	Significant Unless Mitigated	Less Than Significant Impact	No Impact		
18.a.	Does the project have the potential to degrade the quality of the environment, significantly reduce the habitat of a fish or wildlife species, cause a fish or wildlife population to drop below self-sustaining levels, threaten to eliminate a plant or animal community, reduce the number or restrict the range of a rare or endangered plant or animal or eliminate important examples of the major periods of California history or prehistory?		×				

Discussion: As discussed in Section 4., the project will not result in any biological impacts as the project site is in a light industrial zoned district of the densely developed urban community of North Fair Oaks. The project parcels are surrounded by light industrial and residential development and the project proposes to utilize the existing built conditions of the project parcels. The project does have the potential to result in significant traffic impacts according to a Traffic Impact Analysis prepared for the project; however, Mitigation Measures 4-8 are recommended to reduce such impacts to a less than significant level, as discussed in Section 16.

Source: Subject Document.

18.b. Does the project have impacts that are individually limited, but cumulatively considerable? ("Cumulatively considerable" means that the incremental effects of a project are considerable when viewed in connection with the effects of past projects, the effects of other current projects, and the effects of probable future projects.)	×
---	---

Discussion: The project proposes to expand an existing private K-8 school in an urban community that has been designated to support medium to high density land uses including industrial, commercial, and institutional uses. The project will utilize past development on the project site and propose an incremental increase in school population. While the project will not generate any significant increase in demand on public services, the project has the potential to generate significant traffic impacts in a community that lacks adequate circulation and parking facilities. However, a Traffic Impact Analysis for the project, which considers cumulative plus project conditions, identifies that the traffic impacts generated from the project can be reduced to a less than significant level with proper mitigation. Therefore, Mitigation Measures 2-9 are recommended to minimize traffic and parking-related impacts associated with the project to a less than significant level.

Source: Subject Document.

18.c.	Does the project have environmental effects which will cause significant adverse effects on human beings, either directly or indirectly?	X	
-------	--	---	--

Discussion: As identified through this document, the project could result in environmental impacts that could both directly and indirectly cause impacts on human beings, including temporary air quality impacts and traffic and parking impacts; see Sections 3., 8., 10., 16., and 17. However, the implementation of the recommended mitigation measures included in this document will adequately reduce any potential impacts to a less than significant level.

Source: Subject Document.

RESPONSIBLE AGENCIES. Check what agency has permit authority or other approval for the project.

AGENCY	YES	NO	TYPE OF APPROVAL
U.S. Army Corps of Engineers (CE)		X	
State Water Resources Control Board		X	
Regional Water Quality Control Board		X	
State Department of Public Health		×	

AGENCY	YES	NO	TYPE OF APPROVAL
San Francisco Bay Conservation and Development Commission (BCDC)		х	
U.S. Environmental Protection Agency (EPA)		X	
County Airport Land Use Commission (ALUC)		X	
CalTrans		X	
Bay Area Air Quality Management District		X	
U.S. Fish and Wildlife Service		X	
Coastal Commission		×	
City		×	
Sewer/Water District:		×	
Other:		X	

MITIGATION MEASURES		
	Yes	No
Mitigation measures have been proposed in project application.	х	
Other mitigation measures are needed.	X	

The following measures are included in the project plans or proposals pursuant to Section 15070(b)(1) of the State CEQA Guidelines:

Mitigation Measure 1: Pursuant to the Bay Area Air Quality Management District's CEQA Guidelines (May 2011), the following Air Quality Best Management Practices shall be implemented throughout the duration of construction-related activities on the project site:

- a. Idling times shall be minimized either by shutting equipment or vehicles off when not in use or reducing the maximum idling time to 5 minutes (as required by the California Airborne Toxics Control Measure Title 13, Section 2485, of California Code of Regulations [CCR]). Clear signage shall be provided for construction workers at all access points.
- b. All construction equipment shall be maintained and properly tuned in accordance with manufacturer's specifications.
- Minimize the idling time of diesel powered construction equipment to two minutes.

<u>Mitigation Measure 2</u>: All staff members who drive to the school shall be required to park in the school's on-site parking lot.

<u>Mitigation Measure 3</u>: All 127 on-site parking spaces shall be appropriately striped. Striping marks shall be maintained in a clear and visible manner so that they are easily recognizable to drivers.

Mitigation Measure 4: Normal operation of the school shall not exceed 275 morning peak hour trips. The morning peak hour is defined as the highest one-hour period between 7:00 a.m. -

9:00 a.m. during which the maximum traffic generated by the school occurs.

The applicant shall retain a third-party traffic consultant to count the trip generation of the school, which would include counting the school driveways plus counting any school-related traffic that is dropping off students along Edison Way or any of its cross-streets. The third-party consultant will conduct the counts over three (3) weekdays (a Tuesday, Wednesday, and/or Thursday) in October and March of each school year, excluding scheduled school holidays. The trip count shall be the average of the three weekday counts. Concurrent with the trip counts, the third-party traffic consultant shall conduct a queuing analysis for on-street queuing due to driveway back-up at the designated on-site pick-up/drop-off points for the school. The data from the traffic counts shall be submitted to the County of San Mateo Public Works Roadway Traffic Services Division and the Current Planning Section of the County of San Mateo Planning and Building Department in a report for review and acceptance. The County may also choose to conduct its own monitoring if desired.

If the monitoring shows that the trip cap is exceeded, then the applicant shall have 30 days to prepare and submit a Transportation Demand Management (TDM) Program that incorporates measures to reduce the number of trips below the trip cap, and shall have an additional 30 days to implement the TDM Program in order to bring the site into compliance with the trip cap. Measures included in the TDM Program may include, but shall not be limited to, staggering start times, adding shuttle buses, initiating a carpooling program, and offering staff incentives to take alternative transportation. A subsequent monitoring will be conducted by the County 30 days following implementation of the TDM Program. If the subsequent monitoring indicates that the site still exceeds the trip cap, then the applicant may need to resort to reducing student enrollment accordingly to bring the site into compliance with the trip cap. Non-compliance evidenced by the subsequent monitoring may also result in review of the use permit by the Planning Commission.

<u>Mitigation Measure 5</u>: The applicant shall provide, upon request by the County, shuttle bus logs for all shuttle buses serving the school. The shuttle logs shall show the number of students dropped off at the school site each day.

Mitigation Measure 6: The maximum student enrollment shall not exceed 260 students. The applicant shall submit an annual report stating the total number of students and staff attending or working at the school prior to the beginning of each school year. Any increase in student enrollment beyond 260 students shall require an amendment to the Non-Conforming Use Permit and shall require an updated Traffic Impact Analysis.

<u>Mitigation Measure 7</u>: The applicant shall install a left-turn refuge lane on Marsh Road, within the current roadway width, to improve the intersection operation.

<u>Mitigation Measure 8</u>: The school shall stagger the start and end times by one hour with 85 students starting one hour earlier during the 7:00 a.m. - 8:00 a.m. hour and ending during the 2:00 p.m. - 3:00 p.m. hour to reduce AM peak-hour trips.

<u>Mitigation Measure 9</u>: The school shall provide designated staff or parents to assist in the on-site management of drop-off and pick-up operations.

DETER	RMINATION (to be completed by the Lead Agency).
On the	basis of this initial evaluation:
	I find the proposed project COULD NOT have a significant effect on the environment, and a NEGATIVE DECLARATION will be prepared by the Planning Department.
X	I find that although the proposed project could have a significant effect on the environment, there WILL NOT be a significant effect in this case because of the mitigation measures in the discussion have been included as part of the proposed project. A NEGATIVE DECLARATION will be prepared.
	I find that the proposed project MAY have a significant effect on the environment, and an ENVIRONMENTAL IMPACT REPORT is required.
	Sum Bra ban
	(Signature)

Planvor

ATTACHMENTS:

A. Vicinity Map/Project Location

3/30/17

B. Site Plan

Date

- C. Floor Plan, 3425 Edison Way
- D. Floor Plan, 3375 Edison Way
- E. Elevation Plans, 3375 Edison Way (exterior changes proposed)
- F. Floor Plan, 3355 Edison Way
- G. Floor Plan, 3345 Edison Way
- H. Final Traffic Impact Analysis for Synapse School Expansion, prepared by Hexagon Transportation Consultants, Inc., dated January 19, 2016 (available at the County of San Mateo Planning and Building Department)

(Title)

 Memorandum for Alternative Mitigation for Synapse School Expansion, prepared by Hexagon Transportation Consultants, Inc., dated July 22, 2016 (available at the County of San Mateo Planning and Building Department)

SSB:jlh - SSBBB0134_WJH.DOCX Initial Study Checklist 10.17.2013.docx