Unincorporated San Mateo County Active Transportation Plan

North Fair Oaks Community Council September 24, 2020





Agenda

- Plan Development Overview
- Draft Plan
- Upcoming activities & next steps
- Questions





Plan Development

PHASE 1

Data collection & initial outreach

PHASE 2

Project recommendations

PHASE 3

Implementation strategy & draft plan





Plan Development



NFO Health Fair Pop-up Event Spring 2019



Online Interactive map Spring 2019 and Spring 2020



Data

Community

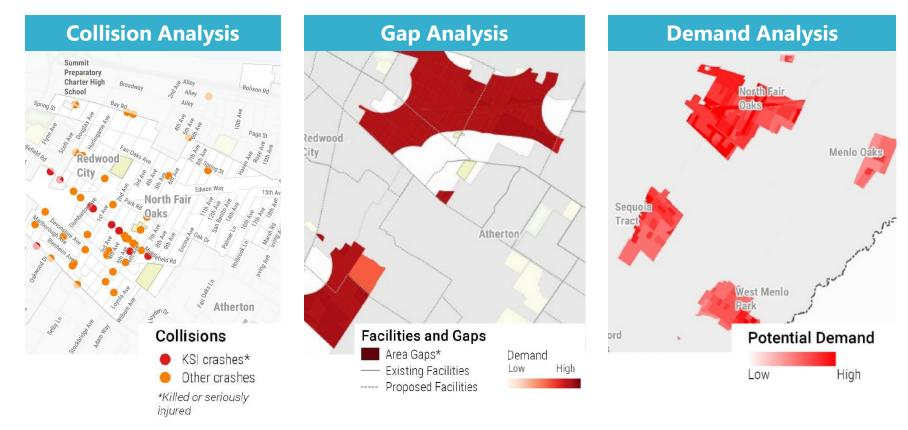
Input

NFO Siena Y.C. Outreach February 2020




Plan Development

Community Input Data Analysis





Draft Plan Contents



CONTENTS

EXECUTIVE	SUMMARY	4
CHAPTER 1	: INTRODUCTION	6
CHAPTER 2	2: PROJECT GOALS AND OBJECTIVES 1	1
CHAPTER 3	BICYCLE RECOMMENDATIONS 1	6
CHAPTER 4	: PEDESTRIAN RECOMMENDATIONS	33
CHAPTER 5	S: SUPPORT PROGRAMS AND POLICIES	16
CHAPTER 6	: IMPLEMENTATION AND FUNDING 5	51

APPENDICES

- A PUBLIC OUTREACH OVERVIEW (to be included in Public Draft)
- **B TECHNICAL ANALYSIS SUMMARY MEMORANDUMS**
- C DESIGN TOOLKIT
- **D DETAILED INFRASTRUCTURE RECOMMENDATIONS**
- **E DETAILED PROGRAM & POLICY RECOMMENDATIONS**
- **F FUNDING SOURCES**

Plan Goals



Access

Safety

Equity

Mode Share

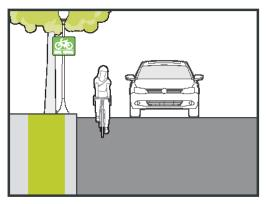
Flexibility






Bicycle Recommendations

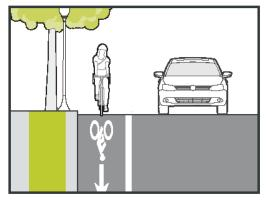
Bike Route



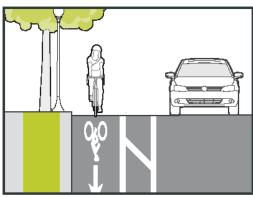
Bicycle Boulevard



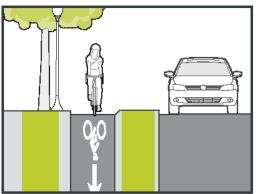
Bike Lane



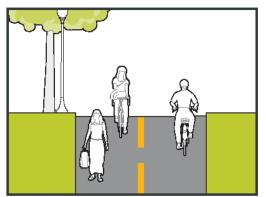
Buffered Bike Lane



Separated Bike Lane



Shared Use Path



Proposed Bicycle Network

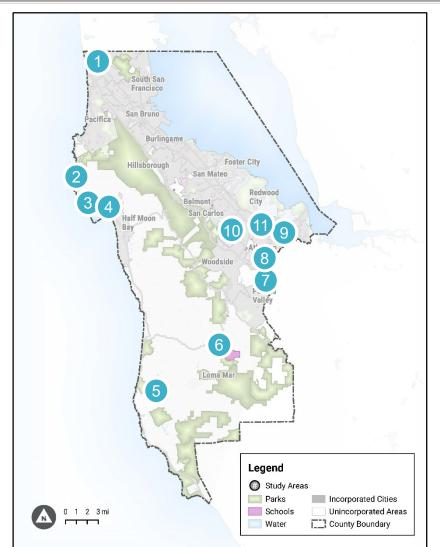


Proposed Facility

Pedestrian Priority Destinations

10

- 1. Benjamin Franklin & Garden Village Schools, Broadmoor
- 2. Downtown Montara
- 3. Mavericks House Event Center, Princeton
- 4. Downtown El Granada
- 5. Downtown Pescadero
- 6. Downtown La Honda
- 7. Woodland School, Ladera
- 8. Downtown West Menlo Park
- 9. Laurel & Menlo-Atherton Schools, Menlo Oaks
- 10. Oak Knoll Drive/ Canyon Road Intersection, Emerald Lake Hills
- 11. 5th Avenue, North Fair Oaks



Support Programs and Policies

Planning, Design, & Management

Equity and anti-displacement strategies

Education & Encouragement

- Encouragement events
- **Funding & Implementation**
- Quick build strategies





Implementation and Funding

- Project cost estimates and funding sources
- Implementation methods
- Implementation considerations/ tradeoffs
- Project priorities and timeframe



Next Steps

- Release Draft Plan/ Outreach Phase III
- Final Plan Adoption

Fall 2020 Winter 2021



Phase III Outreach – Help us share!

walkbikesmc.org

Virtual Pop-In Meetings

Interactive PDF of the Plan
Community Group Meetings
Community Council Meetings



Welcome About

Resources Contact \bigcirc



WELCOME

Timeline

At San Mateo County, we strive to make walking and bicycling safe and comfortable for everyone. Our <u>Office of Sustainability</u> works to create more <u>livable communities</u>

Español

Questions/ Discussion