



PRESERVE

PROTECT

RESTORE

EDUCATE

ENJOY

Midpen's Mission(s)



Midpen's mission: to acquire and preserve a regional greenbelt of open space land in perpetuity, protect and restore the natural environment, and provide opportunities for ecologically sensitive public enjoyment and education.

On the Coast, Midpen has an expanded mission to acquire and preserve agricultural land of regional significance, preserve rural character and encourage viable agricultural uses of land resources.

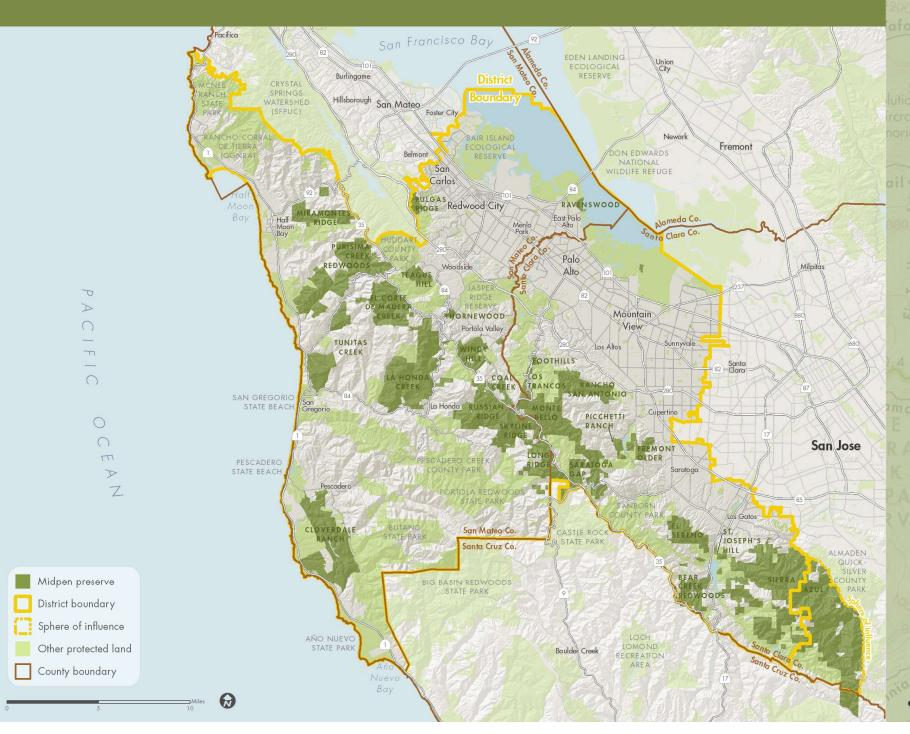




PRESERVE
PROTECT
RESTORE
EDUCATE

ENJOY

Midpen's Lands





PRESERVE
PROTECT
RESTORE
EDUCATE
ENJOY

Some Midpen Facts

- Public agency, created in 1972 by a grassroots voter initiative
- 763,000 constituents (2020)
- Elected board: seven directors
- Funded primarily through property tax
- 27 Preserves in Santa Clara, San Mateo and Santa Cruz counties
- Preserved over 70,000 acres, 250+ miles of trails
- Preserves are free and open to the public
- Main office in Los Altos + field offices
- 200+ employees, ~1000 volunteers
- \$300 million voter-approved general obligation bond passed in 2014 to support public priorities









PRESERVE

PROTECT

RESTORE

EDUCATE

ENJOY

Ravenswood Open Space Preserve





PRESERVE


PROTECT

RESTORE

EDUCATE

ENJOY

Pulgas Ridge Open Space Preserve





PRESERVE

PROTECT

RESTORE

EDUCATE

ENJOY

El Corte de Madera Creek Open Space Preserve





PRESERVE

PROTECT

RESTORE

EDUCATE

ENJOY

La Honda Creek Open Space Preserve





PROTECT RESTORE EDUCATE ENJOY

PRESERVE

Russian Ridge Open Space Preserve





PRESERVE


PROTECT

RESTORE

EDUCATE

ENJOY

Thornewood Open Space Preserve





PRESERVE


PROTECT

RESTORE

EDUCATE

ENJOY

Windy Hill Open Space Preserve





PRESERVE


PROTECT

RESTORE

EDUCATE

ENJOY

Project Updates





PRESERVE

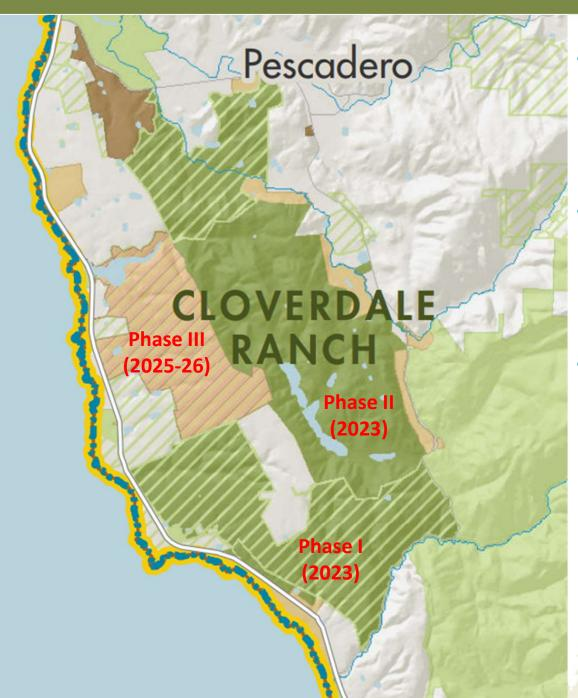
PROTECT

RESTORE

EDUCATE

ENJOY

Cloverdale Ranch Acquisitions



- Phase I (2023)
 - 1,800 acres
 - Includes the Wilbur's Watch trail
- Phase II (2023)
 - 3,300 acres
 - POST retaining farms
- Phase III (2025/26)
 - 1,200 acres
 - Contains Lake
 Lucerne Mutual
 Water Company



PRESERVE

PROTECT

RESTORE

EDUCATE

ENJOY

DE N

Wildland Fire Resiliency Program Implementation





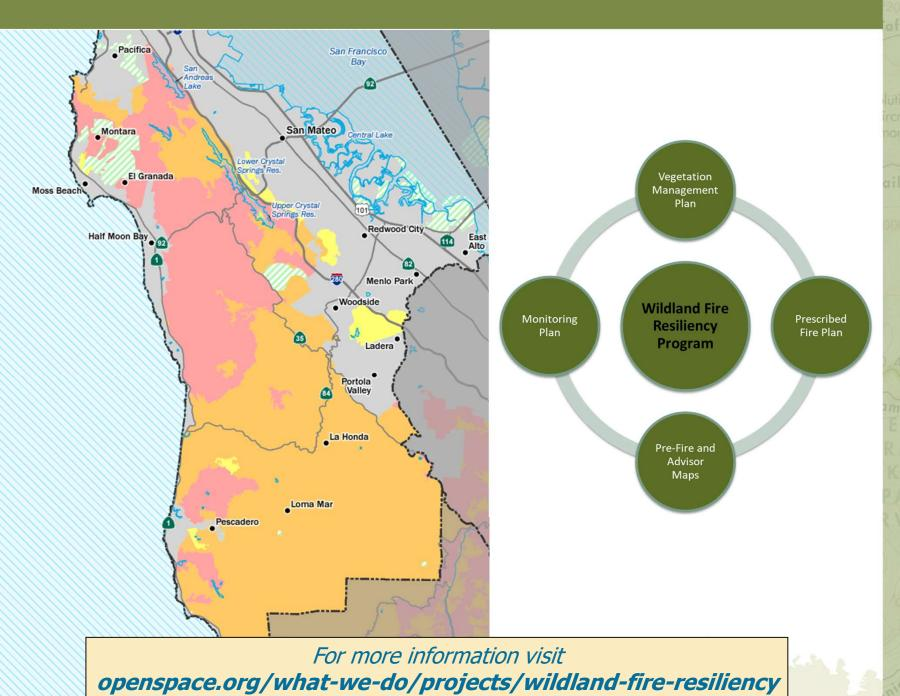
PRESERVE

RESTORE

EDUCATE

ENJOY

Wildland Fire Resiliency Program



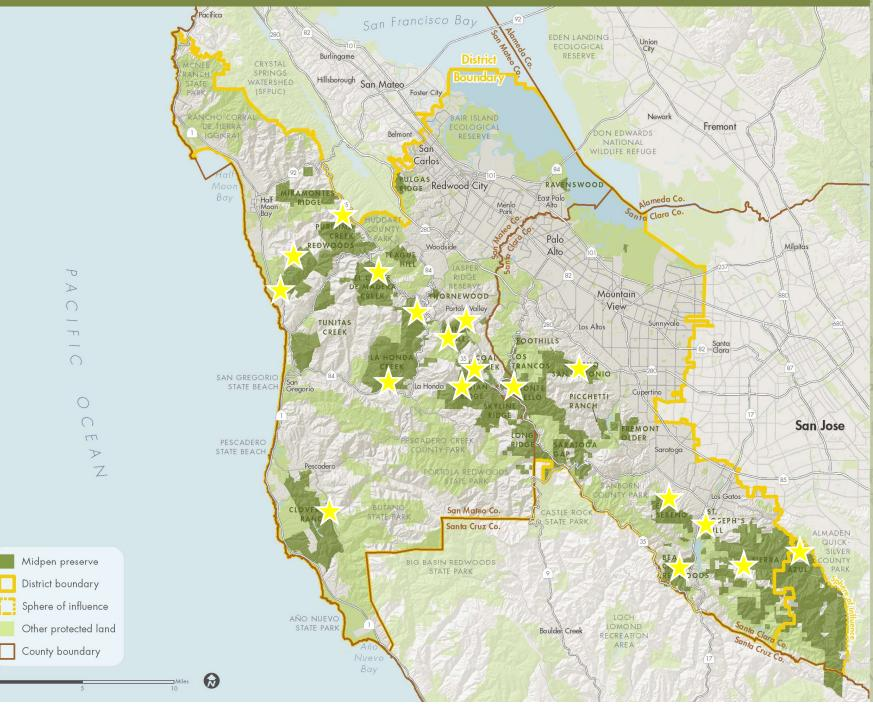


PRESERVE PROTECT RESTORE

EDUCATE

ENJOY

Wildland Fire Resiliency Program: Project Areas





PRESERVE
PROTECT
RESTORE
EDUCATE
ENJOY

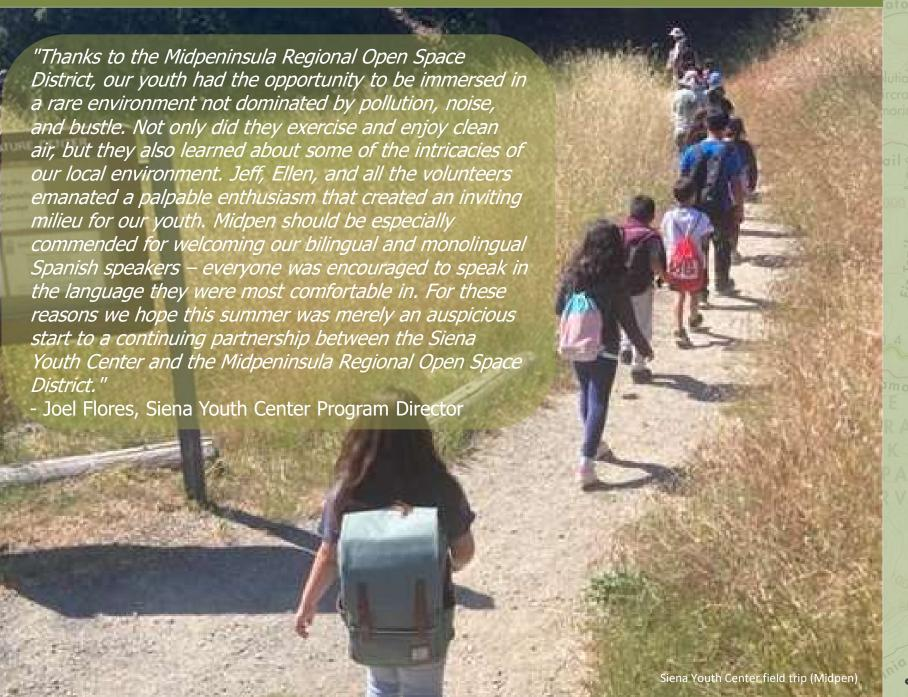
Youth Outreach





PRESERVE
PROTECT
RESTORE
EDUCATE
ENJOY

External Partner - Siena Youth Center

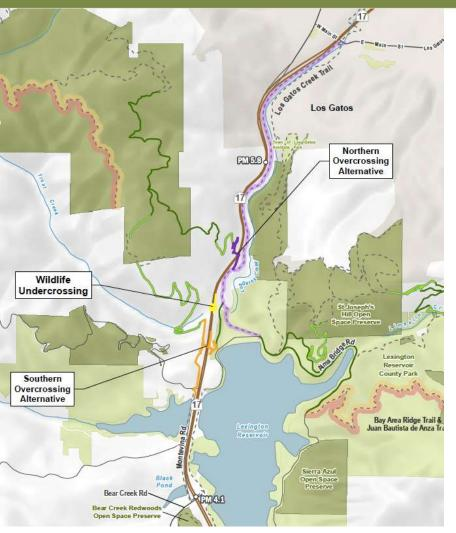




PRESERVE
PROTECT
RESTORE
EDUCATE

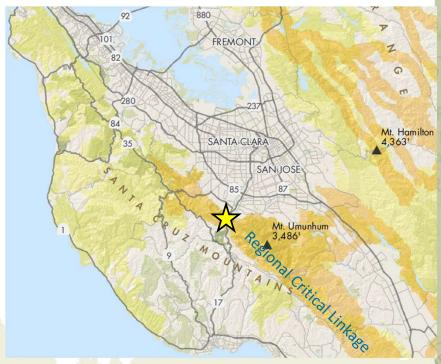
ENJOY

Highway 17 Crossings









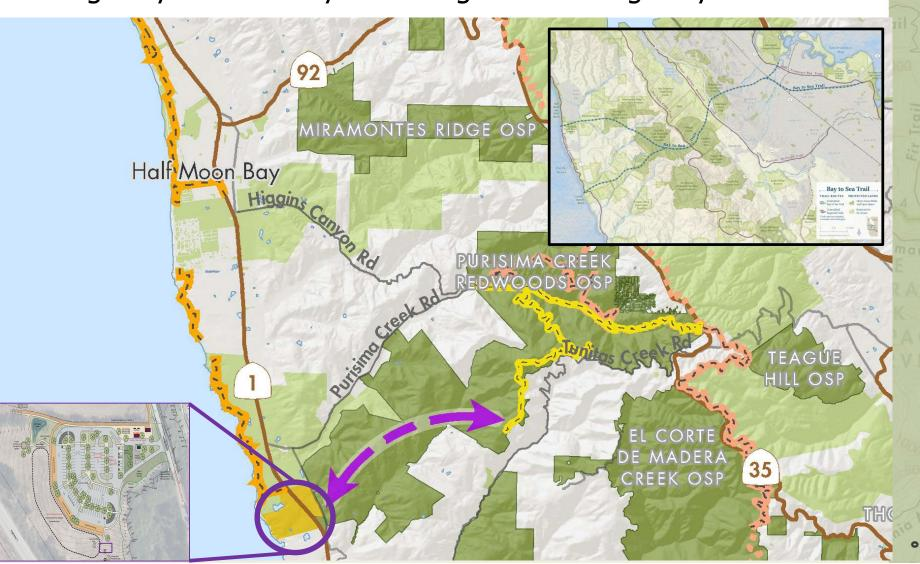


PRESERVE
PROTECT
RESTORE
EDUCATE
ENJOY

Purisima-to-the-Sea Trail

Project Description

New parking area and trails connecting the Coastal Trail on Highway 1 to the Bay Area Ridge Trail on Highway 35.





PRESERVE
PROTECT
RESTORE
EDUCATE
ENJOY


Mountain Lion – Human Interaction Study

Project Description

Track mountain lion use of Santa Cruz Mountain Preserves to inform wildlife management and public use decisions that are protective of wildlife and reduce potential conflicts.

Status

- Collared 25 mountain lions over the past 3 years
- The Puma Project is utilizing spatial data from the collars to analyze factors influencing human/mountain lion interactions
- Behavioral modification used techniques on 5 lions to determine if they can be encouraged to avoid high use trails when humans are present





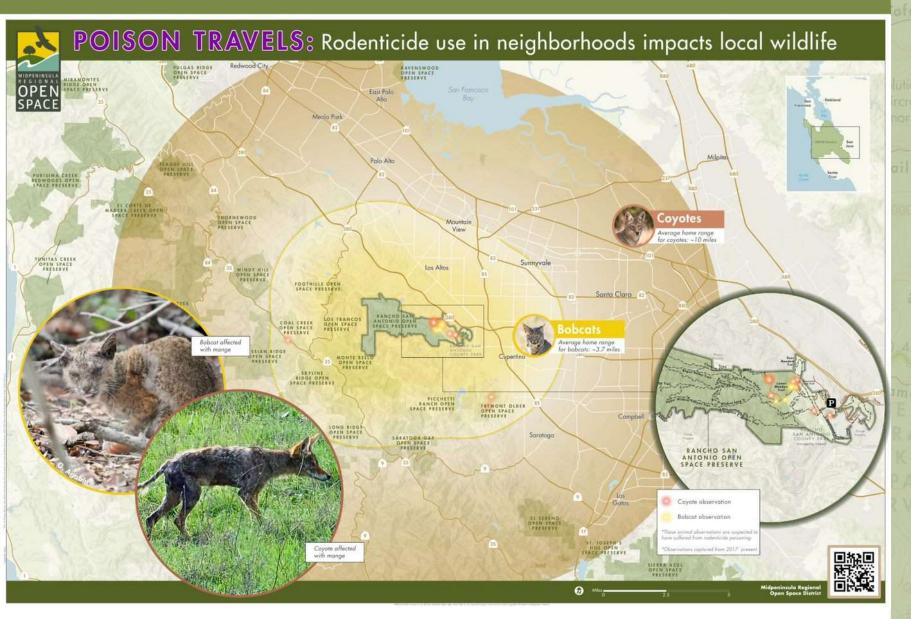
PRESERVE
PROTECT
RESTORE
EDUCATE

ENJOY

Will Trail

For more information visit openspace.org/what-we-do/projects/mountain-lion-conservation-research

Rodenticide Outreach



For more information visit openspace.org/rodenticides.



PRESERVE
PROTECT
RESTORE
EDUCATE

ENJOY

Measure AA 10th Anniversary - 2024

Progress since 2014

- ✓ Preserved over 9,600 acres of open space
- 4,200 acres opened to the public at five preserves/preserve areas
- ✓ Opened 31.4 miles of trails to public access, with 10+ miles in construction, and 19+ miles of new trails in the planning stages
- Opened 3 new parking areas, creating a total of 126 new parking spaces



Thank you for your trust in us!



PRESERVE
PROTECT
RESTORE
EDUCATE
ENJOY

Questions?





PRESERVE

PROTECT

RESTORE

EDUCATE

ENJOY

Measure AA 10th Anniversary - 2024

Measure AA Ballot Measure - 2014

To improve access to hiking and biking opportunities, protect and preserve redwood forests, natural open spaces, the scenic beauty of our region and coastline, critical wildlife habitat, restore creeks to protect water quality, and reduce forest fire risk; shall Midpeninsula Regional Open Space District be authorized to issue up to \$300 million in bonds, at a tax rate not to exceed \$3.18 per \$100,000 of assessed value of property owned, with expenditures verified by an independent citizen oversight committee.







PRESERVE PROTECT RESTORE EDUCATE

ENJOY