



Southeast San Mateo County Community Based Transportation Plan

April 27, 2023

- 1. CBTP Background
- 2. Southeast San Mateo County CBTP
- 3. Regional CBTP Priorities
- 4. San Mateo County Recommendations
- 5. Evaluation and Monitoring





CBTP Background

- » MTC funded, C/CAG-led
- » Improve mobility for disproportionately impacted census tracts: "Equity Priority Communities"
- » Tied to 2018 Lifeline Transportation Program funds
 - Adhere to inclusive planning process
 - Improve a range of transportation choices
 - Address gaps identified through diverse outreach

CBTP Background

» MTC Guidelines for Adoption

- Convene Advisory Committee composed of agency, social service, CBO and/or non-profit leadership
- Create Community Engagement Plan with best practices for outreach to disadvantaged populations
- Coordinate with CBOs and non-profits
- Establish an Evaluation & Monitoring Plan
- Identify funding sources for "High Priority" projects

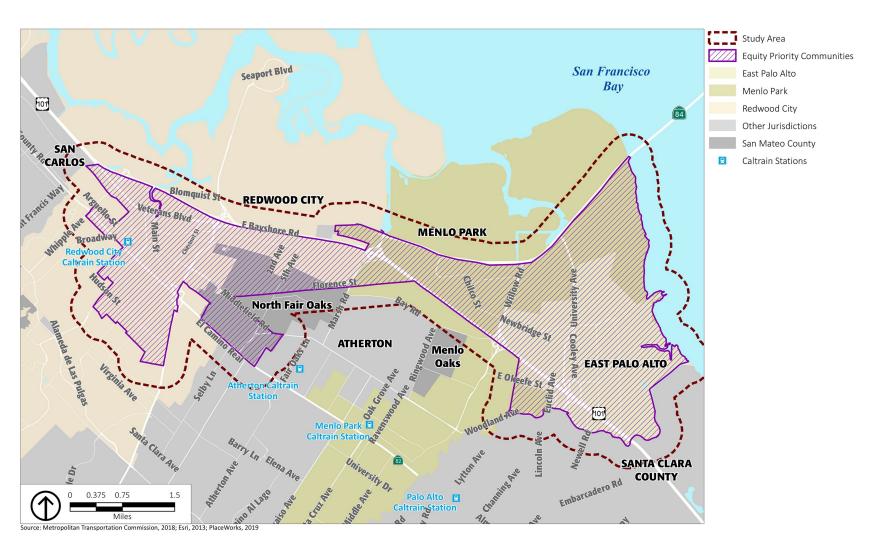




CBTP Study Area Update



2004: Single East Palo Alto COC



2023: EPCs span four jurisdictions

San Mateo County CBTPs: Regional Priorities

» MTC

- Achievable/measurable recommendations
- Support of jurisdictions

» C/CAG

- Local assistance and monitoring
- Consistency with regional policy/studies
- Equity, access, micromobility

» SamTrans

Coordination with Reimagine SamTrans









Bilingual Outreach Campaign

- » Covid Outreach Plan Approval
- » Surveys
- » Pop-Up events
- » Outreach Insights:
 - NFO Community Council
 - Redwood City TAC
 - Menlo Park CSC

AYUDA A MEJORAR LAS OPCIONES DE TRANSPORTE EN **SUR ESTE SAN MATEO COUNTY**



PARTICIPE EN EL PLAN CONDADO SOUTHEAST SAN MATEO PLAN DE TRANSPORTE BASADO EN LA COMUNIDAD

El CBTP hara

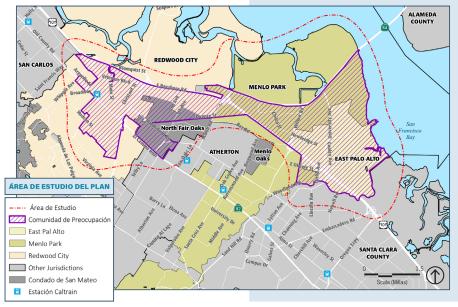
- Evaluar las brechas de transporte y las barreras identificadas por la comunidad
- Desarrollar soluciones y proyectos para solucionar estos desafiós
- Identificar posibles fuentes de financiación para pagar esas soluciones y proyectos



CÓMO PARTICIPAR

Eventos de Comentarios Para la Comunidad:

Vamos a organizar una serie de proyectos "Pop-Ups" en eventos comunitarios a lo largo de Daly City. Por favor, pasa a uno de los eventos y cuétanos sobre tus desafíos e ideas de transporte.











County Participation and Oversight

- » Ongoing: Advisory Group Membership
 - Chanda Singh, Senior Transportation Planner
 - Joel Slavit, Acting Program Manager—Active Transportation
 - Will Gibson, Planner III, Planning & Building
 - Julia Malmo-Layock, Active Transportation Planner
 - Joe LaClair, Planning Services Manager
- » February 25, 2021: North Fair Oaks Community Council
- » July 2022: Review recommendations and rankings
- » November 2022: Review Administrative Draft
- » April 27, 2023: North Fair Oaks Community Council
- June 13, 2023: Board of Supervisors



Pedestrian Recommendations

- 1. Perform safety audits and install intersection safety improvements at:
 - Marsh Rd. and Bay Rd.
 - Marsh Rd. and Middlefield Rd.
- 2. Install a High-Intensity Activated Crosswalk ("HAWK") and median improvements at intersection of SR 82 and Selby Lane.

Bike and Micromobility Recommendations

- Implement the NFO bicycle boulevards network in the area between Middlefield Rd., 5th Ave., El Camino Real and the unincorporated County/ Redwood City limits.
- 2. Install a Class I bike path on Seaport Blvd. from Broadway to East Bayshore.
- 3. Install a grade- separated bike/ped crossing of Caltrain tracks in NFO between 5th Ave and Redwood City limits (SMC Active Transportation Plan).
- 4. Install a Class IV bikeway on the segment of SR 82 that forms the border of NFO (SMC Active Transportation Plan).

Bike and Micromobility Recommendations

- 5. Fill missing bikeways gap on Middlefield Rd. between 5th Ave. and Town of Atherton with a Class II bikeway (*SMC Active Transportation Plan*).
- 6. Study bicycle/pedestrian network conditions within ½ mile of Caltrain stations and major transit stops. Include recommendations for network improvements, infrastructure projects and micromobility programs.
- 7. Improve access to electronic bikes via equity programs for both shared e-bikes and individually owned e-bikes.
- 8. Install Class IV bikeways on Bay Rd. and Marsh Rd. in North Fair Oaks (*SMC Active Transportation Plan*).

Transit and Paratransit Recommendations

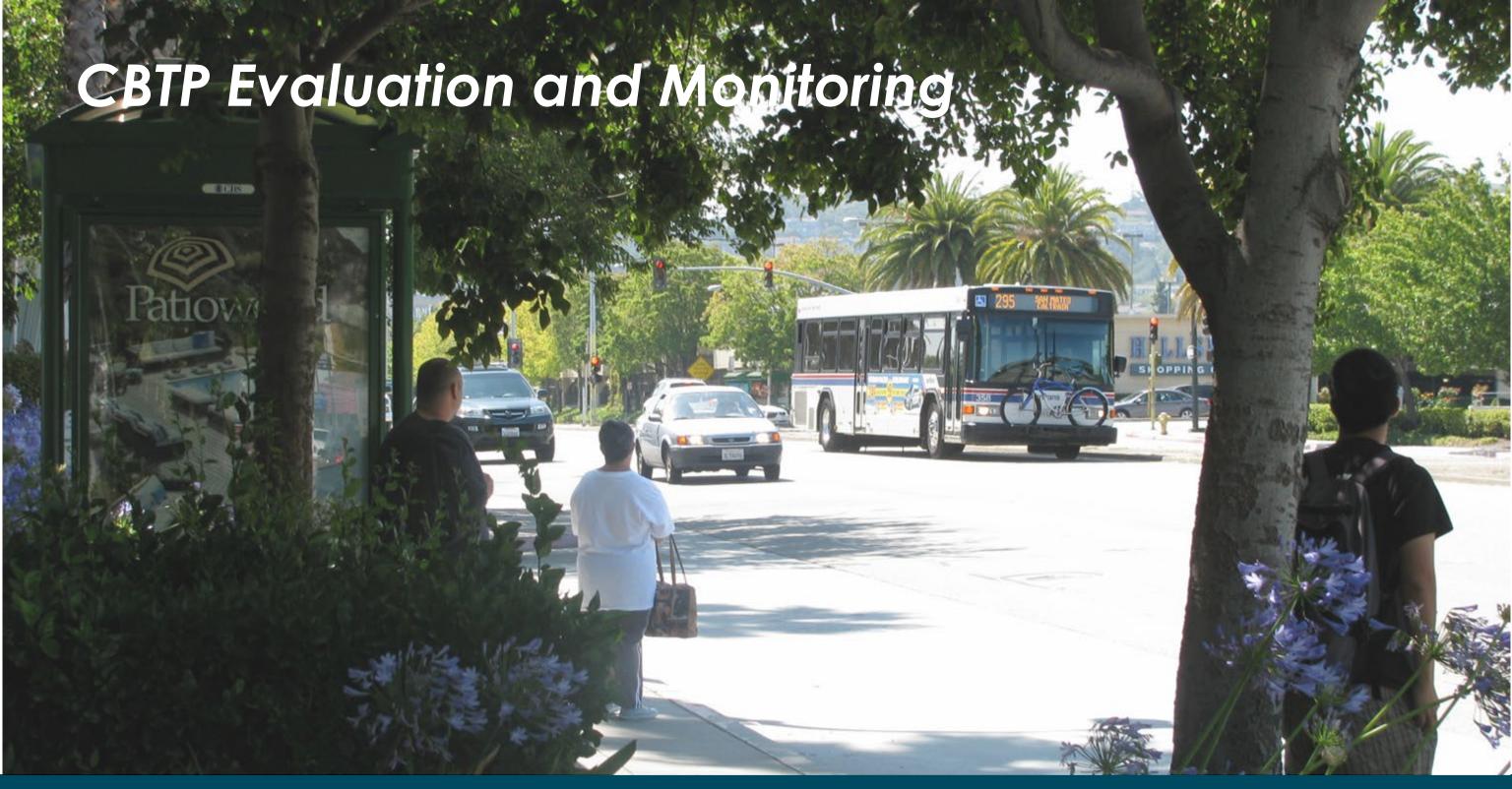
- **1. MTC:** Broaden awareness campaign of Clipper START program via multi-lingual info at transit stops, stations and high-activity destinations in EPCs.
- 2. SamTrans: Implement a 2022 San Mateo County Paratransit Rider's Guide "How-to Tour" of senior centers, medical facilities and social service organizations.
- 3. SamTrans: Audit ground and curb conditions at bus stops and paratransit boarding areas at the Fair Oaks Health Center.

Transit and Paratransit Recommendations

- **4. Multi-jurisdictional:** Develop implementation strategies for equity mobility programs that encourage mode shift, such as the *101 Express Lanes Community Benefits Program*.
- **5. SamTrans**: Program an east-west running bus route along 5th Ave. through NFO to provide better connections from Middlefield Rd to Routes 296 and ECR.

Safety Recommendations

- 1. Complete an assessment of pedestrian safety in North Fair Oaks, including audits and recommendations for:
- Areas of dumping and/or blight
- Lighting "deserts"
- Poor sidewalk conditions
- 2. Increase safety for students of Menlo-Atherton High School who live in East Palo Alto and Belle Haven, via improved bike/ped infrastructure on Coleman Ave. and Ringwood Ave. in unincorporated Menlo Oaks and Menlo Park (2023 Coleman/Ringwood Transportation Study).





Southeast San Mateo County CBTP Annual Trac	king Checklist			
CBTP Adoption Date:				
Number of Pedestrian Projects:	14	Tracking Start Date:		
Number of Bicycle and Micromobility Projects:	16			
Number of Transit and Paratransit Projects:	11	Tracking End Date:		
Number of Safety Projects:	5	Jurisdiction:		
Total Number of Recommended Projects:	46			
	Proje	ect Actions or Miles	stones	
Project Name (Projects may be repeated to accommodate multiple milestones)	Category (Check 1 for each row)		Milestone Description and Date	
	Funding	Local Adoption/ Programming	Implementation	Willestone Description and Date
			2	







Total Projects Currently Tracked:





Southeast San Mateo County Community Based Transportation Plan