WGS\_1984\_Web\_Mercator\_Auxiliary\_Sphere

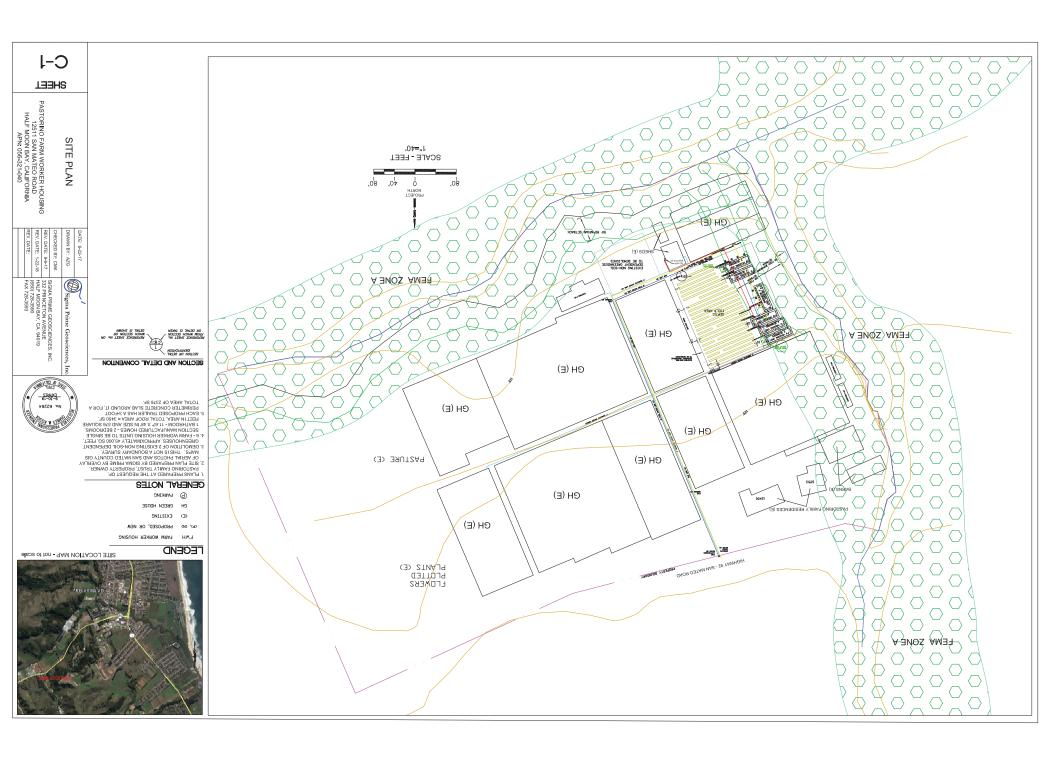
© Latitude Geographics Group Ltd.

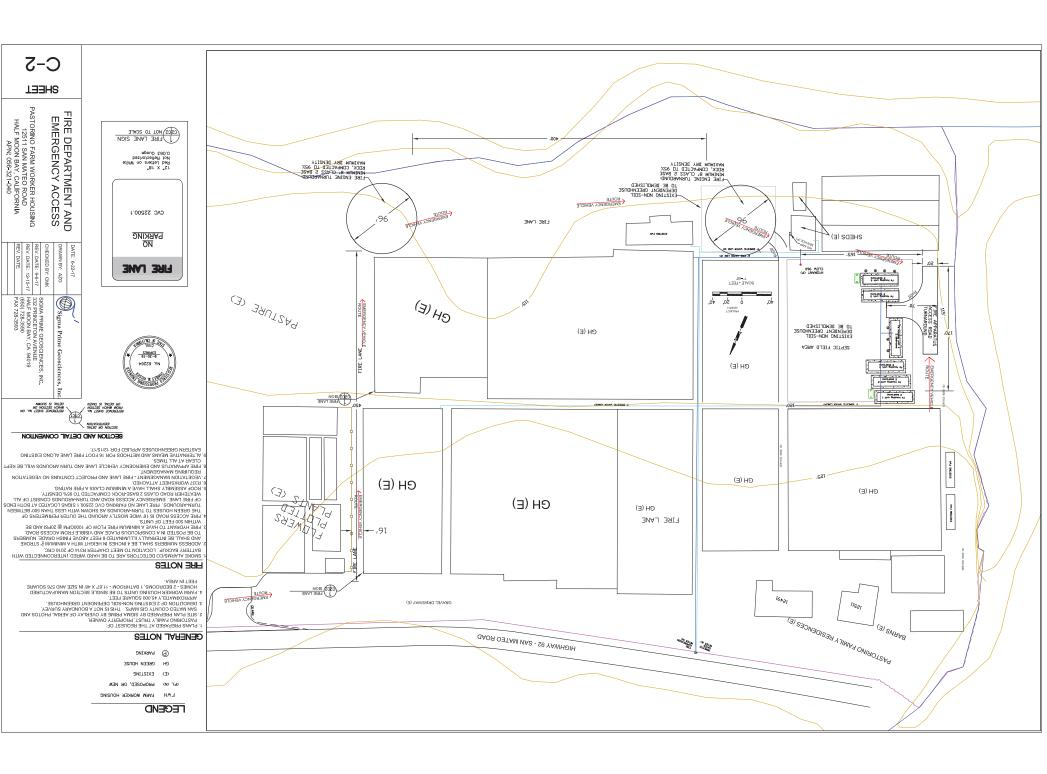
## Vicinity Map for PLN2000-00031

current, or otherwise reliable.

THIS MAP IS NOT TO BE USED FOR NAVIGATION







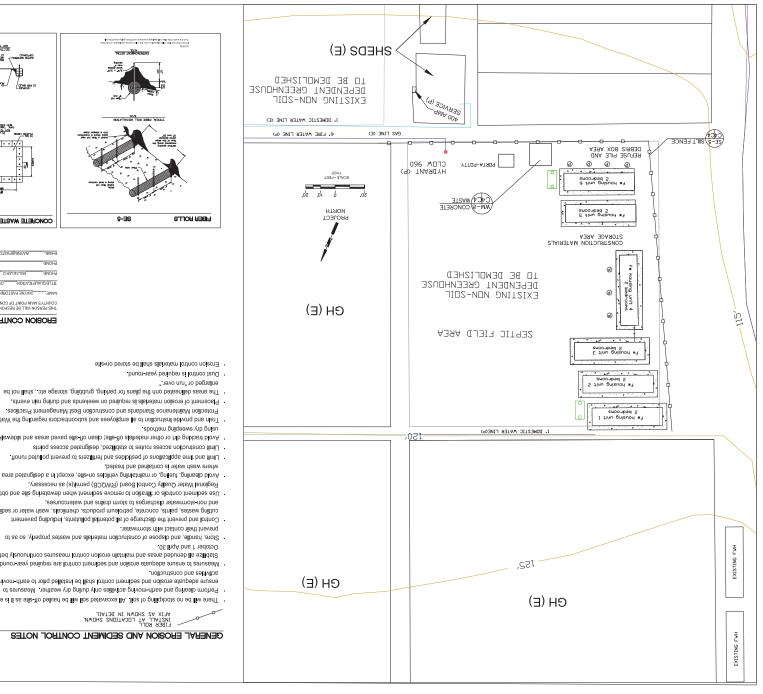
C-5 SHEET

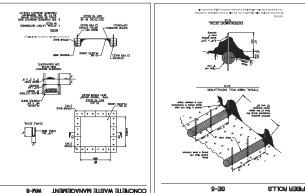
FIRE DEPARTMENT AND EMERGENCY ACCESS

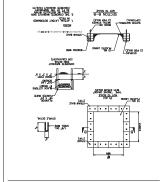
Sigma Prime

NO.

DELIVIT IS SHOWN
MHICH SECLION ON
MELENGINGS SHEEL NO ON








E-MAIL: WAYNE@PASTORINOHAY.COM
HOHE:
PHONE: 650-740-6912
TITLE/QUALIFICATION OWNER
ONIROTEAS BUYAW BMAN
THIS PERSON WILL BE RESPONSIBLE FOR EROSION CONTROL AT THE SI COUNTY'S MAIN POINT OF CONTACT IF CORRECTIONS ARE REQUIRED.

## EROSION CONTROL POINT OF CONTACT

- . Erosion control materials shall be stored on-site
  - Dust control is required year-round.
    - eniarged or "run over"
- Placement of erosion materials is required on weekends and during rain events.
- Protection Maintenance Standards and construction Best Management Practices.
- . Itsin and provide instruction to all employees and subcontractors regarding the Watershed nejud quì eweepiud merpoqe
  - . Avoid tracking dirt or other materials off-site; clean off-site paved areas and sidewalks
    - . Fimit construction access rontes to stabilized, designated access points
    - First and time applications of pestidides and fertilizers to prevent polluted runoff.
  - where wash water is contained and treated. Avoid cleaning, fueling, or maintaining vehicles on-site, except in a designated area
  - Regional Water Quality Control Board (RWQCB) permit(s) as necessary.
  - . Use sediment controls or filtration to remove sediment when dewatering site and obtain
- and non-stormwater discharges to storm drains and watercourses.
- cutting wastes, paints, concrete, petroleum products, chemicals, wash water or sediments, Control and prevent the discharge of all potential pollutants, including pavement
  - prevent their contact with stormwater.
  - . Store, handle, and dispose of construction materials and wastes properly, so as to
- October 1 and April 30. Stabilize all denuded areas and maintain erosion control measures continuously between
- . Measures to ensure adequate erosion and sediment control are required year-round. activities and construction. ensure adequate erosion and sediment control shall be installed prior to earth-moving
- Perform clearing and earth-moving activities only during dry weather. Measures to
- . There will be no stockpiling of soil. All excavated soil will be hauled off-site as it is excavated.



## GENERAL EROSION AND SEDIMENT CONTROL NOTES

## D-4

SHEET

EROSION AND S CONTROL L PLAN

PASTORINO FARM WORKER HOUSING 12511 SAN MATEO ROAD HALF MOON BAY, CALIFORNIA APN: 056-321-040

Sigma Prime Geosc





IN VEECY TO EDBOOWS' I BY LIHOOM - IS X 48.IN SIZE VND 480 SOTWEE EEEL THOWSE. SEDBOOWS' I BY LIHOOM - IS X 48.IN SIZE VND 480 SOTWEE EEEL FEEL THOUSING FOR THE SECULION WAYNING POLINEED AND AND A SECULIAR SECULION SECULIAR SECU

GENERAL NOTES

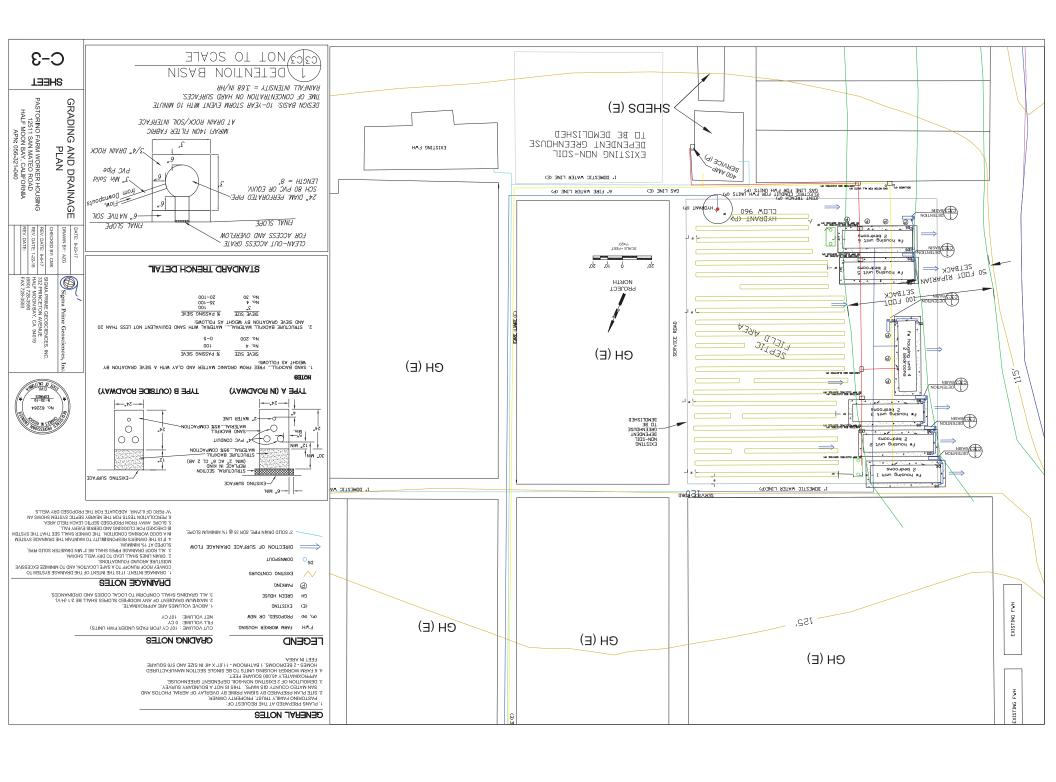
В РАВКІИБ

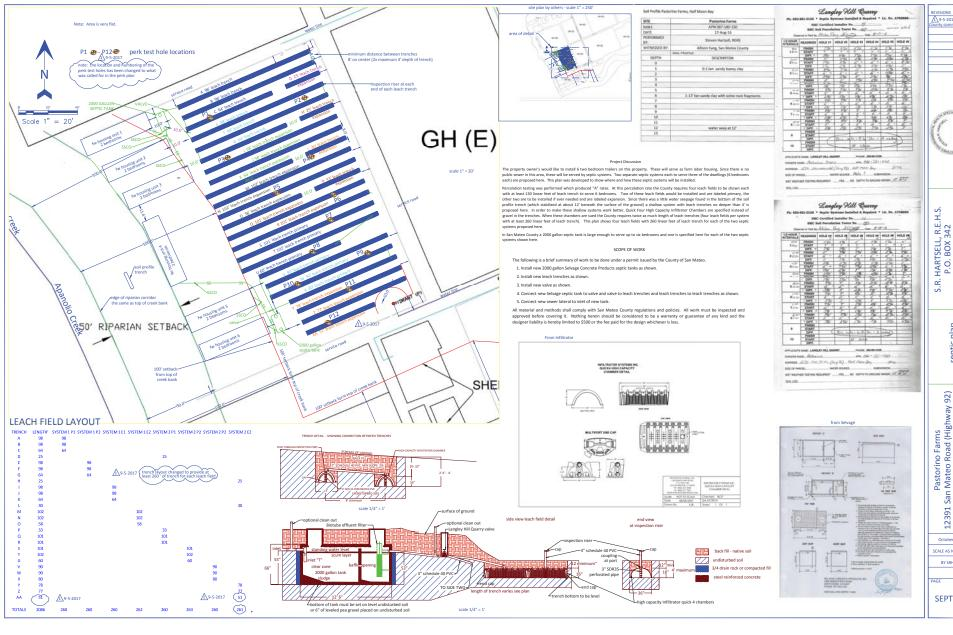
CH CREEN HOUSE (E) EXIZITAR

(b)' (d) bBObOSED' OB NEM

LAH LYBW WORKER HOUSING

**TECEND** 







S.R. HARTSELL, R.E.H.S. P.O. BOX 342 PACIFICA, CA 94044

plan

Pastorino Farms 91 San Mateo Road (Highway 92 Half Moon Bay, CA 94019 APN 056-331-020

SCALE AS NOTED

BY SRH

SEPTIC

1 OF 1