COUNTY OF SAN MATEO, PLANNING AND BUILDING DEPARTMENT

NOTICE OF INTENT TO ADOPT MITIGATED NEGATIVE DECLARATION

A notice, pursuant to the California Environmental Quality Act of 1970, as amended (Public Resources Code 21,000, et seq.), that the following project: <u>Semprevivo Single-Family</u> <u>Residence</u>, when adopted and implemented, will not have a significant impact on the environment.

FILE NO.: PLN 2020-00201

OWNER: Stephen and Rita Semprevivo

APPLICANT: Edward Love

NAME OF PERSON UNDERTAKING THE PROJECT OR RECEIVING THE PROJECT APPROVAL (IF DIFFERENT FROM APPLICANT): Stephen and Rita Semprevivo

ASSESSOR'S PARCEL NO.: 048-042-290

LOCATION: 3rd Avenue, Unincorporated Miramar area of San Mateo County

PROJECT DESCRIPTION

Coastal Development Permit and Design Review Permit to allow for the construction of a new 1,751 sq. ft. single-family residence, an attached 431 sq. ft. garage, and an attached 550 sq. ft. accessory dwelling unit on a 6,150 (gross) sq. ft. parcel. The project involves minor grading and the removal of three dead trees. This project is appealable to the California Coastal Commission.

FINDINGS AND BASIS FOR A NEGATIVE DECLARATION

The Current Planning Section has reviewed the initial study for the project and, based upon substantial evidence in the record, finds that:

- 1. The project will not adversely affect water or air quality or increase noise levels substantially.
- 2. The project will not have adverse impacts on the flora or fauna of the area.
- 3. The project will not degrade the aesthetic quality of the area.
- 4. The project will not have adverse impacts on traffic or land use.
- 5. In addition, the project will not:
 - a. Create impacts which have the potential to degrade the quality of the environment.

- b. Create impacts which achieve short-term to the disadvantage of long-term environmental goals.
- c. Create impacts for a project which are individually limited, but cumulatively considerable.
- d. Create environmental effects which will cause substantial adverse effects on human beings, either directly or indirectly.

The County of San Mateo has, therefore, determined that the environmental impact of the project is insignificant.

MITIGATION MEASURES included in the project to avoid potentially significant effects:

<u>Mitigation Measure 1</u>: The applicant shall submit a plan to the Planning and Building Department prior to the issuance of any building permit that, at a minimum, includes the "Basic Construction Mitigations Measures" as listed in Table 8-2 of the BAAQMD CEQA Guidelines (May 2017). These measures shall be implemented prior to beginning any ground disturbance and shall be maintained for the duration of the project activities:

- a. All exposed surfaces (e.g., parking areas, staging areas, soil piles, graded areas, and unpaved access road) shall be watered two times per day.
- b. All haul trucks transporting soil, sand, or other loose material off-site shall be covered.
- c. All visible mud or dirt track-out onto adjacent paved roads shall be removed using wet power vacuum street sweepers at least once per day. The use of dry power sweeping is prohibited.
- d. All vehicle speeds on unpaved roads shall be limited to 15 mph.
- e. Idling times shall be minimized either by shutting equipment or vehicles off when not in use or reducing the maximum idling time to 5 minutes (as required by the California Airborne Toxics Control Measure Title 13, Section 2485 of California Code of Regulations [CCR]). Clear signage shall be provided for construction workers at all access points.
- f. All construction equipment shall be maintained and properly tuned in accordance with manufacturer's specifications. All equipment shall be checked by a certified mechanic and determined to be running in proper condition prior to operation.
- g. Post a publicly visible sign with the telephone number and person to contact at the County regarding dust complaints. This person shall respond and take corrective action within 48 hours. The Bay Area Air Quality Management District's phone number shall also be visible to ensure compliance with applicable regulations.

<u>Mitigation Measure 2</u>: Any proposed construction or project related activities shall occur outside of the 30-foot buffer zone setback as required by the Local Coastal Program (LCP). Prior to the issuance of a building permit, the edge of the 30-feet buffer zone shall be surveyed in consultation with the biologist and added to the project survey and site plan for submittal and review by the Current Planning Section. Exclusion construction fencing shall be installed under supervision of the biologist which matches the established buffer zone to ensure construction related activities occur outside of the established buffer zone.

<u>Mitigation Measure 3</u>: Any initiation of project grading or construction or proposed trimming or removal of trees or shrubs shall occur only during bird non-nesting season (September 1 - February 14), unless performed in compliance with Mitigation Measure 4.

<u>Mitigation Measure 4</u>: In the event of initiation of project grading or construction or trimming or removal of trees or shrubs during the nesting season (February 15 - August 31), the applicant shall submit a pre-construction nesting bird survey prepared by a biologist.

<u>Mitigation Measure 5</u>: In the event that active nests are observed within the project site, suitable buffers shall be established, as determined by a qualified biologist, depending on the types of species observed, location of nests, and project construction activities conducted and may range from 25 to 75-foot buffers for passerine birds and up to 250-foot buffers for raptors.

<u>Mitigation Measure 6</u>: If concentrations of prehistoric or historic-era materials are encountered during project activities, all work in the immediate vicinity shall cease until a qualified archaeologist can evaluate the finds and make recommendations.

<u>Mitigation Measure 7</u>: The project applicant or archaeologist shall immediately notify the Current Planning Section of any discoveries made and shall provide the Current Planning Section with a copy of the archaeologist's report and recommendations prior to any further grading or construction activity in the vicinity.

Mitigation Measure 8: In the event of a discovery of a paleontological specimen, during any phase of the project, all work associated with the project shall cease until it can be evaluated by a professional paleontologist. Should loss or damage be detected, additional protective measures or further action (e.g., resource removal), as determined by a professional paleontologist, shall be implemented to mitigate the impact.

Mitigation Measure 9: In the event that prehistoric traces (human remains, artifacts, concentrations of shell/bone/rock/ash, etc.) are encountered, all construction activities within a fifty-meter radius of the find shall be stopped, the County Planning Department notified, and an archaeologist retained to examine the find and make appropriate recommendations. All contractors and sub-contractors shall be made aware of these requirements and shall adhere to all applicable laws including State Cultural Preservation laws.

<u>Mitigation Measure 10</u>: The property owner, applicant, and contractors must be prepared to carry out the requirements of California State law with regard to the discovery of human remains during construction, whether historic or prehistoric. In the event that any human remains are encountered during site disturbance, all ground-disturbing work shall cease immediately, and the County coroner shall be notified immediately, along with a qualified archaeologist. If the remains are of Native American origin, the Coroner must notify the Native American Heritage Commission (NAHC) within 24 hours. The NAHC then shall notify the Most Likely Descendent, who has 48 hours to make recommendations to the landowner for the disposition of the remains.

<u>Mitigation Measure 11</u>: Prior to Planning approval of the building permit for the project, the applicant shall demonstrate compliance with the recommendations of the Geotechnical Study prepared by Sigma Prime Geosciences, Inc., dated April 21, 2010 (Geotechnical Study).

Mitigation Measure 12: Resistance to lateral loads may be provided by passive pressure acting against the sides of foundation, neglecting the upper 1-foot of the soil, and by base friction below the foundations. An equivalent fluid weight of 300 pcf shall be used in design to calculate the passive pressure. Although the upper 1 foot of soil should be neglected for passive resistance, the passive pressure should be calculated from the ground surface. A base friction coefficient of 0.30, multiplied by the vertical dead load shall be used to calculate the base friction lateral resistance. Compliance with this mitigation measure shall be demonstrated prior to building permit issuance.

Mitigation Measure 13: Prior to commencement of the project, the applicant shall submit to the Planning Department for review and approval an erosion and drainage control plan that shows how the transport and discharge of soil and pollutants from and within the project site shall be minimized. The plan shall be designed to minimize potential sources of sediment, control the amount of runoff and its ability to carry sediment by diverting incoming flows and impeding internally generated flows, and retain sediment that is picked up on the project site through the use of sediment-capturing devices. The plan shall also limit application, generation, and migration of toxic substances, ensure the proper storage and disposal of toxic materials, and apply nutrients at rates necessary to establish and maintain vegetation without causing significant nutrient runoff to surface waters. Said plan shall adhere to the San Mateo County Wide Stormwater Pollution Prevention Program "General Construction and Site Supervision Guidelines," including:

- a. Sequence construction to install sediment-capturing devices first, followed by runoff control measures and runoff conveyances. No construction activities shall begin until after all proposed measures are in place.
- b. Minimize the area of bare soil exposed at one time (phased grading).
- c. Clear only areas essential for project activities.
- d. Within five days of clearing or inactivity, stabilize bare soils through either non-vegetative BMPs, such as mulching, or vegetative erosion control methods such as seeding. Vegetative erosion control shall be established within two weeks of seeding/planting.
- e. Project site entrances shall be stabilized immediately after grading and frequently maintained to prevent erosion and control dust.
- f. Control wind-born dust through the installation of wind barriers such as hay bales and/or sprinkling.
- g. Soil and/or other construction-related material stockpiled on-site shall be placed a minimum of 200 feet from all wetlands and drain courses. Stockpiled soils shall be covered with tarps at all times of the year.
- h. Intercept runoff above disturbed slopes and convey it to a permanent channel or storm drains by using earth dikes, perimeter dikes or swales, or diversions. Use check dams where appropriate.

- i. Provide protection for runoff conveyance outlets by reducing flow velocity and dissipating flow energy.
- j. Install storm drain inlet protection that traps sediment before it enters any adjacent storm sewer systems. This barrier shall consist of filter fabric, straw bales, gravel, or sandbags.
- k. Install sediment traps/basins at outlets of diversions, channels, slope drains, or other runoff conveyances that discharge sediment-laden water. Sediment traps/ basins shall be cleaned out when 50 percent full (by volume).
- I. Use silt fence and/or vegetated filter strips to trap sediment contained in sheet flow. The maximum drainage area to the fence should be 0.5-acre or less per 100 feet of fence. Silt fences shall be inspected regularly, and sediment removed when it reaches 1/3 the fence height. Vegetated filter strips should have relatively flat slopes and be vegetated with erosion resistant species.
- m. Utilize coir fabric/netting on sloped graded areas to provide a reduction in water velocity, erosive areas, habitat protection, and topsoil stabilization.
- n. Throughout the construction period, the applicant shall conduct regular inspections of the condition and operational status of all structural BMPs required by the approved Erosion Control Plan.

<u>Mitigation Measure 14</u>: The applicant shall implement the following basic construction measures at all times:

- a. Idling times shall be minimized either by shutting equipment off when not in use or reducing the maximum idling time to 5 minutes (as required by the California Airborne Toxic Control Measure Title13, Section 2485 of California Code of Regulations [CCR]). Clear signage shall be provided for construction workers at all access points.
- b. All construction equipment shall be maintained and properly tuned in accordance with manufacturer's specifications. All equipment shall be checked by a certified visible emissions evaluator.
- c. Post a publicly visible sign with the telephone number and person to contact at the lead agency regarding dust complaints. This person, or his/her designee, shall respond and take corrective action within 48 hours. The Air District's phone number shall also be visible to ensure compliance with applicable regulations.

<u>Mitigation Measure 15</u>: The applicant shall implement erosion control measures prior to the beginning of grading or construction operations. Such activities shall not commence until the associated building permit for the project has been issued.

Mitigation Measure 16: The project shall include water runoff prevention measures for the operation and maintenance of the project for the review and approval by the Community Development Director. The project shall identify best management practices (BMPs) appropriate to the uses conducted on-site to effectively prohibit the discharge of pollutants with stormwater runoff and other water runoff produced from the project.

RESPONSIBLE AGENCY CONSULTATION

None

INITIAL STUDY

The San Mateo County Current Planning Section has reviewed the Environmental Evaluation of this project and has found that the probable environmental impacts are insignificant. A copy of the initial study is attached.

REVIEW PERIOD: February 9, 2022- March 1, 2022

All comments regarding the correctness, completeness, or adequacy of this Negative Declaration must be received by the County Planning and Building Department, 455 County Center, Second Floor, Redwood City, no later than **5:00 p.m., March 1, 2022**.

CONTACT PERSON

Angela Chavez Project Planner, 650/599-7217 <u>achavez@smcgov.org</u>

Angela Chavez, Project Planner

ACC:cmc – ACCFF0916_WCH.DOCX

County of San Mateo Planning and Building Department

INITIAL STUDY ENVIRONMENTAL EVALUATION CHECKLIST (To Be Completed by Planning Department)

- 1. **Project Title:** Semprevivo Single-Family Residence
- 2. County File Number: PLN 2020-00201
- 3. Lead Agency Name and Address: County of San Mateo; 455 County Center 2nd Floor, Redwood City, CA 94063
- 4. Contact Person and Phone Number: Angela Chavez, Project Planner 650/ 599-7217
- 5. **Project Location:** 3rd Avenue, Unincorporated Miramar area of San Mateo County
- 6. Assessor's Parcel Number and Size of Parcel: 048-042-290 and 6,150 sq. ft. (gross)
- 7. **Project Sponsor's Name and Address:** Stephen and Rita Semprevivo
- 8. Name of Person Undertaking the Project or Receiving the Project Approval (if different from Project Sponsor): Edward Love
- 9. **General Plan Designation:** Medium Density Residential
- 10. **Zoning:** R-1/S-17/DR/CD (Single-Family Residential District/S-17 Combining District with 5,000 sq. ft. minimum parcel size/Design Review/Coastal Development)
- 11. **Description of the Project:** Coastal Development Permit and Design Review Permit to allow for the construction of a new 1,751 sq. ft. single-family residence, an attached 431 sq. ft. garage, and an attached 550 sq. ft. accessory dwelling unit on a 6,150 (gross) sq. ft. parcel. The project involves minor grading and the removal of three dead trees. This project is appealable to the California Coastal Commission.
- 12. **Surrounding Land Uses and Setting:** The project site is a vacant lot located on 3rd Avenue in the unincorporated Miramar area of San Mateo County, within a general area of developed parcels. The subject site is mildly sloped (approximately 10 percent) in topography with vegetation consisting of non-native invasive plant species, ruderal and disturbed vegetation, and areas of riparian vegetation. An intermittent stream, Arroyo de en Medio, runs along the southern boundary of the site, 3rd Avenue westward and developed parcels to the north, south and west bound this parcel.
- 13. Other Public Agencies Whose Approval is Required: None
- 14. Have California Native American tribes traditionally and culturally affiliated with the project area requested consultation pursuant to Public Resources Code Section 21080.3.1? If so, is there a plan for consultation that includes, for example, the determination of significance of impacts to tribal cultural resources, procedures

regarding confidentiality, etc.?: (NOTE: Conducting consultation early in the CEQA process allows tribal governments, lead agencies, and project proponents to discuss the level of environmental review, identify and address potential adverse impacts to tribal cultural resources, and reduce the potential for delay and conflict in the environmental review process (see Public Resources Code Section 21080.3.2.). Information may also be available from the California Native American Heritage Commission's Sacred Lands File per Public Resources Code section 5097.96 and the California Historical Resources Information System administered by the California Office of Historic Preservation. Please also note that Public Resources Code section 21082.3(c) contains provisions specific to confidentiality).

ENVIRONMENTAL FACTORS POTENTIALLY AFFECTED

The environmental factors checked below would be potentially affected by this project, involving at least one impact that is a "Potentially Significant Impact" or "Significant Unless Mitigated" as indicated by the checklist on the following pages.

	Aesthetics		Energy	Public Services
	Agricultural and Forest Resources		Hazards and Hazardous Materials	Recreation
Х	Air Quality	Х	Hydrology/Water Quality	Transportation
Х	Biological Resources		Land Use/Planning	Tribal Cultural Resources
Х	Climate Change		Mineral Resources	Utilities/Service Systems
Х	Cultural Resources		Noise	Wildfire
х	Geology/Soils		Population/Housing	Mandatory Findings of Significance

EVALUATION OF ENVIRONMENTAL IMPACTS

- 1. A brief explanation is required for all answers except "No Impact" answers that are adequately supported by the information sources a lead agency cites. A "No Impact" answer is adequately supported if the referenced information sources show that the impact simply does not apply to projects like the one involved (e.g., the project falls outside a fault rupture zone). A "No Impact" answer should be explained where it is based on project-specific factors as well as general standards (e.g., the project will not expose sensitive receptors to pollutants, based on a project-specific screening analysis).
- 2. All answers must take account of the whole action involved, including off-site as well as onsite, cumulative as well as project-level, indirect as well as direct, and construction as well as operational impacts.
- 3. Once the lead agency has determined that a particular physical impact may occur, then the checklist answers must indicate whether the impact is potentially significant, less than significant with mitigation, or less than significant. "Potentially Significant Impact" is appropriate if there is substantial evidence that an effect may be significant. If there are one or more

"Potentially Significant Impact" entries when the determination is made, an Environmental Impact Report (EIR) is required.

- 4. "Negative Declaration: Less Than Significant with Mitigation Incorporated" applies where the incorporation of mitigation measures has reduced an effect from "Potentially Significant Impact" to a "Less Than Significant Impact." The lead agency must describe the mitigation measures, and briefly explain how they reduce the effect to a less than significant level (mitigation measures from "Earlier Analyses," as described in 5. below, may be cross-referenced).
- 5. Earlier analyses may be used where, pursuant to the tiering, program EIR, or other California Environmental Quality Act (CEQA) process, an effect has been adequately analyzed in an earlier EIR or negative declaration (Section 15063(c)(3)(D)). In this case, a brief discussion should identify the following:
 - a. Earlier Analysis Used. Identify and state where they are available for review.
 - b. Impacts Adequately Addressed. Identify which effects from the above checklist were within the scope of and adequately analyzed in an earlier document pursuant to applicable legal standards, and state whether such effects were addressed by mitigation measures based on the earlier analysis.
 - c. Mitigation Measures. For effects that are "Less Than Significant with Mitigation Measures Incorporated," describe the mitigation measures which were incorporated or refined from the earlier document and the extent to which they address site-specific conditions for the project.
- 6. Lead agencies are encouraged to incorporate into the checklist references to information sources for potential impacts (e.g., general plans, zoning ordinances). Reference to a previously prepared or outside document should, where appropriate, include a reference to the page or pages where the statement is substantiated.
- 7. Supporting Information Sources. Sources used or individuals contacted should be cited in the discussion.

1.

	project:			,	
		Potentially Significant Impacts	Significant Unless Mitigated	Less Than Significant Impact	No Impact
1.a.	Have a substantial adverse effect on a scenic vista, views from existing residen- tial areas, public lands, water bodies, or roads?				х

AESTHETICS. Except as provided in Public Resources Code Section 21099, would the

Discussion: The project site is located in a developed residential neighborhood. The subject site is mildly sloped (approximately 10 percent) in topography with vegetation consisting of non-native invasive plant species, ruderal and disturbed vegetation, and areas of riparian vegetation. An intermittent stream, Arroyo de en Medio, runs along the southern boundary of the site. The proposed single-family residence includes the provision of a 30-foot buffer from the edge of the

riparian vegetation to avoid impacts to the riparian corridor. The project is minimally visible from Cabrillo Highway due to the presence of existing mature vegetation and existing development.

Source: Project Location; Project Plans.

Х

Discussion: The proposed project site is located within the Cabrillo Highway County Scenic Corridor but is minimally visible due to existing mature vegetation and existing development. The proposed project does not include the removal of trees. The project site does not have any rock outcroppings or historic buildings.

Source: Project Location; Project Plans.

1.c. In no	on-urbanized areas, substantially		Х
deara	ade the existing visual character or		
Ų	ity of public views of the site and its		
	oundings, such as significant change		
	pography or ground surface relief		
featu	ures, and/or development on a		
ridae	eline? (Public views are those that		
	experienced from publicly accessible		
	age point.) If the project is in an		
	nized area, would the project		
	lict with applicable zoning and other		
regul	lations governing scenic quality?		
0			

Discussion: The project site is located in an urbanized residentially zoned area. The project complies with the applicable zoning regulations. The project site is located in a Design Review zoning district and has been reviewed by the County's Coastside Design Review Committee. The Coastside Design Review Committee found the project to be consistent with the design review standards and recommended approval of the project.

Source: Project Location; Project Plans.

1.d.	Create a new source of substantial light		Х	
	or glare that would adversely affect day			
	or nighttime views in the area?			

Discussion: The proposed project does not include colors or materials that would result in light or glare to affect day or nighttime views in the area. The project does include exterior lighting. However, as required by the design review standards, the proposed fixtures are downward directed and dark sky compliant. No significant impacts to daytime or nighttime views in the area are expected.

Source: Project Plans; Project Location; San Mateo County Zoning Regulations.

1.e. Be adjacent to a designated Scenic Highway or within a State or County Scenic Corridor?			Х				
 Discussion: The project site is located within the Cabrillo Highway County Scenic Corridor. However, as mentioned previously the project site is only minimally visible due to the presence of mature vegetation and existing development. Source: Project Location; Project Plans. 							
1.f. If within a Design Review District, conflict with applicable General Plan or Zoning Ordinance provisions?			Х				
Discussion: The subject parcel is zoned R-1/S-17/DR/CD (Single-Family Residential District/S-17 Combining District with 5,000 sq. ft. minimum parcel size/Design Review/Coastal Development). The project is subject to the approval of a Coastal Development Permit and Design Review Permit, pursuant to Sections 6328.4, and 6565.3 of the San Mateo County Zoning Regulations. The project, as proposed, is generally consistent with these regulations. The proposed development conforms to the use requirements of the R-1 Zoning District and the development standards of the S-17 Zoning District.							
Source: Project Plans; Project Location; San Ma	teo County Zo	ning Regulatio	ons.				
1.g. Visually intrude into an area having natural scenic qualities?			Х				
Discussion: The project site is the middle parcel of three parcels accessed via a private easement from 3rd Avenue. The properties to the north, east, and west are developed. The proposed development is consistent with the use, scale, and character of homes found within the neighborhood.							
Source: Project Plans; Project Location.							

2. AGRICULTURAL AND FOREST RESOURCES. In determining whether impacts to agricultural resources are significant environmental effects, lead agencies may refer to the California Agricultural Land Evaluation and Site Assessment Model (1997) prepared by the California Department of Conservation as an optional model to use in assessing impacts on agriculture and farmland. In determining whether impacts to forest resources, including timberland, are significant environmental effects, lead agencies may refer to information compiled by the California Department of Forestry and Fire Protection regarding the state's inventory of forest land, including the Forest and Range Assessment Project and the Forest Legacy Assessment project; and forest carbon measurement methodology provided in Forest Protocols adopted by the California Air Resources Board. Would the project:

		Potentially Significant Impacts	Significant Unless Mitigated	Less Than Significant Impact	No Impact
2.a.	For lands outside the Coastal Zone, convert Prime Farmland, Unique Farmland, or Farmland of Statewide Importance (Farmland) as shown on the maps prepared pursuant to the Farmland Mapping and Monitoring Program of the California Resources Agency, to non- agricultural use?				X
Discu	ssion: The project parcel is located within t	the Coastal Zo	one.		
Sourc	ce: Project Location.	1	1	1	
2.b.	Conflict with existing zoning for agricultural use, an existing Open Space Easement, or a Williamson Act contract?				Х
distric and is	Ission: The project site does not contain far t, nor is it adjacent to such lands. The proje not subject to a Williamson Act contract. ce: Project Location.				
2.c.	Involve other changes in the existing environment which, due to their location or nature, could result in conversion of Farmland to non-agricultural use or conversion of forestland to non-forest use?				Х
Discu	ssion: See discussion under questions 2.a	. and 2.b., abo	ove.	I	L
Sourc	ce: Project Location.				
2.d.	For lands within the Coastal Zone, convert or divide lands identified as Class I or Class II Agriculture Soils and Class III Soils rated good or very good for artichokes or Brussels sprouts?				Х
develo	Ission: The project parcel is located within to opment. The parcel has not been identified			zoned for resi	idential
	ce: Project Location.				
2.e.	Result in damage to soil capability or loss of agricultural land?				Х

Discussion: See discussion under 2.d., above.

Source: Project Location.

2.f.	Conflict with existing zoning for, or cause rezoning of, forestland (as defined in Public Resources Code Section 12220(g)), timberland (as defined by Public Resources Code Section 4526), or timberland zoned Timberland Production (as defined by Government Code Section 51104(g))?	X
	Note to reader: This question seeks to address the economic impact of converting forestland to a non- timber harvesting use.	

Discussion: The project site does not support forestland or timberlands and is not located in an area containing these types of resources.

Source: Project Location.

3. AIR QUALITY. Where available, the significance criteria established by the applicable air quality management district or air pollution control district may be relied upon to make the following determinations. Would the project:

		Potentially Significant Impacts	Significant Unless Mitigated	Less Than Significant Impact	No Impact
3.a.	Conflict with or obstruct implementation of the applicable air quality plan?			Х	

Discussion: The construction of the new residence may result in temporary generation of pollutants related to construction and minor earthwork (120 cubic yards). However, the proposed single-family residential use would not result in the regular generation of air pollutants. Section 7 2-1-113 (Exemption, Sources and Operations) of the General Requirements of the Bay Area Air Quality Management District exempts sources of air pollution associated with construction of a single-family dwelling used solely for residential purposes, as well as road construction. No mitigation measures are necessary.

Source: Bay Area Air Quality Management District (BAAQMD) Regulation 2, Rule 1: General Requirements.

3.b.	Result in a cumulatively considerable net increase of any criteria pollutant for which the project region is non- attainment under an applicable Federal or State ambient air quality standard?	Х	

Discussion: The San Francisco Bay Area is in non-attainment for ozone and particulate matter (PM), including PM 10 (state status) and PM 2.5 (state status), including the 24-hour PM 2.5 national standard. Given the proposed project is for the construction of a single-family residence, the project would only generate minor temporary pollutant emissions, which would be addressed with the implementation of Mitigation Measure 1. Therefore, construction related emissions would not result in a cumulatively considerable increase of any criteria pollutant for which the project region is in non-attainment under an applicable Federal or State ambient air quality standard.

<u>Mitigation Measure 1</u>: The applicant shall submit a plan to the Planning and Building Department prior to the issuance of any building permit that, at a minimum, includes the "Basic Construction Mitigations Measures" as listed in Table 8-2 of the BAAQMD CEQA Guidelines (May 2017). These measures shall be implemented prior to beginning any ground disturbance and shall be maintained for the duration of the project activities:

- a. All exposed surfaces (e.g., parking areas, staging areas, soil piles, graded areas, and unpaved access road) shall be watered two times per day.
- b. All haul trucks transporting soil, sand, or other loose material off-site shall be covered.
- c. All visible mud or dirt track-out onto adjacent paved roads shall be removed using wet power vacuum street sweepers at least once per day. The use of dry power sweeping is prohibited.
- d. All vehicle speeds on unpaved roads shall be limited to 15 mph.
- e. Idling times shall be minimized either by shutting equipment or vehicles off when not in use or reducing the maximum idling time to 5 minutes (as required by the California Airborne Toxics Control Measure Title 13, Section 2485 of California Code of Regulations [CCR]). Clear signage shall be provided for construction workers at all access points.
- f. All construction equipment shall be maintained and properly tuned in accordance with manufacturer's specifications. All equipment shall be checked by a certified mechanic and determined to be running in proper condition prior to operation.
- g. Post a publicly visible sign with the telephone number and person to contact at the County regarding dust complaints. This person shall respond and take corrective action within 48 hours. The Bay Area Air Quality Management District's phone number shall also be visible to ensure compliance with applicable regulations.

Source: BAAQMD CEQA Guidelines, May 2017; BAAQMD 2017 Clean Air Plan; Project Plans.

3.c.	Expose sensitive receptors to substantial pollutant concentrations, as defined by the Bay Area Air Quality Management District?		Х	

Discussion: While residential areas are considered sensitive receptors by BAAQMD, the project does not involve elements which would result in substantial pollutant concentrations. The San Francisco Bay Area is in non-attainment for ozone and particulate matter (PM), including PM 10 (state status) and PM 2.5 (state status), including the 24-hour PM 2.5 national standard. Given

the project scope the project would only generate minor temporary criteria pollutant emissions, which would be addressed with the implementation of Mitigation Measure 1. Therefore, construction related emissions would not result in a cumulatively considerable increase of any criteria pollutant for which the project region is in non-attainment under an applicable Federal or State ambient air quality standard.

Source: Project Plans; Project Location.

3.d.	Result in other emissions (such as		Х	
	those leading to odors) adversely affecting a substantial number of			
	people?			

Discussion: The project would result in short-term grading related emissions, such as fugitive dust and exhaust from construction vehicles. However, compliance with Mitigation Measure 1 will ensure that these temporary impacts do not result in a significant impact.

Source: Project Location; Project Plans.

4.	BIOLOGICAL RESOURCES. Would the	project:			
		Potentially Significant Impacts	Significant Unless Mitigated	Less Than Significant Impact	No Impact
4.a.	Have a substantial adverse effect, either directly or through habitat modifications, on any species identified as a candidate, sensitive, or special status species in local or regional plans, policies, or regulations, or by the California Depart- ment of Fish and Wildlife or U.S. Fish and Wildlife Service or National Marine Fisheries Service?		X		
(Biolog (Biolog well as study locate arroyo Medio extend the pro status biolog potent to be p which	ssion: A Biological Constraints and Enviror gical Report), dated January 25, 2016, was p gical Report), included as Attachment B. The s well as areas around it within a designated area consists of undeveloped ruderal upland d southeasterly of the site. The Biological R o willow scrub, which is considered riparian of the willow scrub, which is considered riparian of o Creek in the study area does not contain rip ded 30-feet from the midpoint of the creek. oject site is shown in Figure 2 of Attachment and several non-special-status bird species ist found no special-status plant species dur tial to be present. The report found that no r present at the project site. However, the bio are recommendations of the Biological Report al-status and non-special-status bird species	prepared by W e Biological R I "study area." ds and Arroyo eport also ind corridor. Howe barian vegetat The 30-feet rip B. The Biolog have potentia ing visits to th are, endanger logist included ort, help to en	VRA Environm eport examine The Biologica de en Medio, icates that the ever, a majorit ion and in thes parian setback gical report not al to nest within e site and four red, or unique d the following sure that pote	ental Consulta es the project s al Report finds an intermitten study area in y of Arroyo de se areas the b for developm tes that one sp n the stud area nd that there is species have mitigation me ntial impacts to	ants site as that the t stream cludes en uffer is ent on becial- a. The s a low potential asures, o both

Mitigation Measure 2: Any proposed construction or project related activities shall occur outside of the 30-foot buffer zone setback as required by the Local Coastal Program (LCP). Prior to the issuance of a building permit, the edge of the 30-feet buffer zone shall be surveyed in consultation with the biologist and added to the project survey and site plan for submittal and review by the Current Planning Section. Exclusion construction fencing shall be installed under supervision of the biologist which matches the established buffer zone to ensure construction related activities occur outside of the established buffer zone.

<u>Mitigation Measure 3</u>: Any initiation of project grading or construction or proposed trimming or removal of trees or shrubs shall occur only during bird non-nesting season (September 1 - February 14), unless performed in compliance with Mitigation Measure 4.

<u>Mitigation Measure 4</u>: In the event of initiation of project grading or construction or trimming or removal of trees or shrubs during the nesting season (February 15 - August 31), the applicant shall submit a pre-construction nesting bird survey prepared by a biologist.

<u>Mitigation Measure 5</u>: In the event that active nests are observed within the project site, suitable buffers shall be established, as determined by a qualified biologist, depending on the types of species observed, location of nests, and project construction activities conducted and may range from 25 to 75-foot buffers for passerine birds and up to 250-foot buffers for raptors.

Source: Biological Constraints and Environmentally Sensitive Habitat Areas Assessment (Biological Report), dated January 25, 2016, by WRA Environmental Consultants; San Mateo County General Plan Sensitive Habitats and GIS Resource Maps.

4.b. Have a substantial adverse effect on any riparian habitat or other sensitive natural community identified in local or regional plans, policies, and regulations or by the California Department of Fish and Wildlife or U.S. Fish and Wildlife Service or National Marine Fisheries Service?	X		
---	---	--	--

Discussion: See discussion provided under 4.a., above.

Source: Biological Constraints and Environmentally Sensitive Habitat Areas Assessment (Biological Report), dated January 25, 2016, by WRA Environmental Consultants; San Mateo County General Plan Sensitive Habitats and GIS Resource Maps.

state or (includi	substantial adverse effect on federally protected wetlands ng, but not limited to, marsh, bool, coastal, etc.) through direct		Х
remova	I, filling, hydrological interruption,		

Discussion: The project site does not support any wetlands. The proposed project includes the required setback from the intermittent stream and does not propose to alter its pattern or flow.

Source: Biological Constraints and Environmentally Sensitive Habitat Areas Assessment (Biological Report), dated January 25, 2016, by WRA Environmental Consultants; San Mateo County General Plan Sensitive Habitats and GIS Resource Maps.

4.d. Interfere substantially with the movement of any native resident or migratory fish or wildlife species or with established native resident migratory wildlife corridors, or impede the use of native wildlife nursery sites?			Х						
Discussion: See discussion under 4.a., above.	Discussion: See discussion under 4.a., above.								
Source: Biological Constraints and Environment (Biological Report), dated January 25, 2016, by V County General Plan Sensitive Habitats and GIS	/RA Environmental Cons		20						

4.e.	Conflict with any local policies or ordi- nances protecting biological resources,		Х
	such as a tree preservation policy or		
	ordinance (including the County Heritage and Significant Tree Ordinances)?		

Discussion: The project site does not contain any live heritage or significant trees. Three dead pine trees are located on the property and will be removed as part of the project scope. As the San Mateo County Tree Ordinances are applicable to only live trees, no permits and or approvals are required to remove the dead trees. However, adherence to Mitigation Measure 3 will ensure that the removal of the dead trees does not impact any birds that may be nesting in the trees.

Source: Project Plans; Project Location; San Mateo County Significant Tree Removal Ordinance.

4.f. Conflict with the provisions of an adopted Habitat Conservation Plan, Natural Conservation Community Plan, other approved local, regional, or state habitat conservation plan?		х	
conservation plan?			

Discussion: As proposed and mitigated, the residence would be located a minimum of 30 feet from riparian vegetation and in areas of no riparian vegetation 30 feet from the centerline of the creek, as required by the Local Coastal Program. The project does not involve the removal of riparian vegetation or associated sensitive habitat and therefore would not conflict with any adopted Habitat Conservation Plan, Natural Conservation Community Plan, other approved local, regional, or State habitat conservation plan.

Source: San Mateo County General Plan Sensitive Habitats and GIS Resource Maps.

4.g.	Be located inside or within 200 feet of a		Х	ĺ
	marine or wildlife reserve?			

Discussion: The project site is located within a single-family residential neighborhood. The parcel is not located inside or within 200 feet of a marine or wildlife reserve.

Source: Project Location.

4.h.	Result in loss of oak woodlands or other		Х
	non-timber woodlands?		

Discussion: The project parcel does not support oak woodland or other non-timber woodlands. **Source:** Project Location; Project Plans.

5.	CULTURAL RESOURCES. Would the project:				
		Potentially Significant Impacts	Significant Unless Mitigated	Less Than Significant Impact	No Impact
5.a.	Cause a substantial adverse change in the significance of a historical resource pursuant to Section 15064.5?		Х		

Discussion: A project referral was sent to California Historical Resources Information System (CHRIS), File No: NWIC 21-0789. The CHRIS responses noted that a previous cultural resources study had been conducted on the property. This report, completed by Michael Newland, Staff Archaeologist, Anthropological Studies Center, Sonoma State University, dated August 2016. While the background research indicates sensitivity for prehistoric archeological resources within the Project Area, no evidence of archeological deposits were found on the surface in the pedestrian survey, in the sidewalls of a trench bordering the northwestern edge of the Project Area, in a cleared natural cut within the Project Area, or in any of the auger-testing units. The entire parcel appears to consist of alluvial deposits mixed with local fill. The Archaeological Report states that, in sum, while the corridor on either side of the Arroyo de en Medio in general should be considered sensitive for archeological resources, the current Project Area does not appear to contain any. Local geomorphology suggests that buried archeological resources are unlikely to be present in the upper portions of the deposits in these parcels.

The Archaeological Report states that there is a low possibility that unrecognized surficial resources or subsurface archeological deposits are present within the Project Area. Prehistoric and historicera resources may be obscured by colluvium, alluvium, vegetation, or other factors.

The report did not identify the presence of any cultural resources (archaeological sites or historic buildings and/or structures) on the project site and did not recommend that additional studies be conducted. However, it was recommended that the Native American Heritage Commission be contacted regarding traditional, cultural, and religious heritage values.

A Native American Heritage Commission Sacred Lands search was completed, and the results were positive. The Commission provided the contact information for several Native American tribes to contact who could have knowledge of cultural resources in the project area. Staff has reached out to these tribes but to date has received no response.

In order to address the possibility of encountering resources during project construction the following mitigation measure has been added:

<u>Mitigation Measure 6</u>: If concentrations of prehistoric or historic-era materials are encountered during project activities, all work in the immediate vicinity shall cease until a qualified archaeologist can evaluate the finds and make recommendations.

<u>Mitigation Measure 7</u>: The project applicant or archaeologist shall immediately notify the Current Planning Section of any discoveries made and shall provide the Current Planning Section with a

copy of the archaeologist's report and recommendations prior to any further grading or construction activity in the vicinity.

<u>Mitigation Measure 8</u>: In the event of a discovery of a paleontological specimen, during any phase of the project, all work associated with the project shall cease until it can be evaluated by a professional paleontologist. Should loss or damage be detected, additional protective measures or further action (e.g., resource removal), as determined by a professional paleontologist, shall be implemented to mitigate the impact.

<u>Mitigation Measure 9</u>: In the event that prehistoric traces (human remains, artifacts, concentrations of shell/bone/rock/ash, etc.) are encountered, all construction activities within a fifty-meter radius of the find shall be stopped, the County Planning Department notified, and an archaeologist retained to examine the find and make appropriate recommendations. All contractors and sub-contractors shall be made aware of these requirements and shall adhere to all applicable laws including State Cultural Preservation laws.

Source: Project Location; California Historical Resource Information System (File No.: 21-0789); State of California Native American Heritage Commission; Newland (August 2016).

 Cause a substantial adverse change in the significance of an archaeological resource pursuant to CEQA Section 15064.5? 			х		
--	--	--	---	--	--

Discussion: See discussion under 5.b., above.

Source: Project Location; California Historical Resource Information System (File No.: 21- 0789); State of California Native American Heritage Commission; Newland (August 2016).

5.c.	Disturb any human remains, including	Х	
	those interred outside of formal		
	cemeteries?		

Discussion: Although there have been no identified human remains found within the project area, the following mitigation measure has been recommended to ensure that potential impacts are mitigated to a less than significant level in the event that they are discovered:

Mitigation Measure 10: The property owner, applicant, and contractors must be prepared to carry out the requirements of California State law with regard to the discovery of human remains during construction, whether historic or prehistoric. In the event that any human remains are encountered during site disturbance, all ground-disturbing work shall cease immediately, and the County coroner shall be notified immediately, along with a qualified archaeologist. If the remains are of Native American origin, the Coroner must notify the Native American Heritage Commission (NAHC) within 24 hours. The NAHC then shall notify the Most Likely Descendent, who has 48 hours to make recommendations to the landowner for the disposition of the remains.

Source: Project Location; California Historical Resource Information System (File No.: 21-0789); State of California Native American Heritage Commission; Newland (August 2016).

6.	ENERGY. Would the project:				
		Potentially Significant Impacts	Significant Unless Mitigated	Less Than Significant Impact	No Impact
6.a.	Result in potentially significant environmental impact due to wasteful, inefficient, or unnecessary consumption of energy resources, during project construction or operation?				Х
ineffici	ssion: The project does not involve develo ient, or unnecessary consumption of energy :e: Project Plans.		vould consum	e or result in w	vasteful,
6.b.	Conflict with or obstruct a state or local plan for renewable energy or energy efficiency.				Х
	ssion: The project does not involve elemer or renewable energy or energy efficiency.	nts which woul	d conflict or ol	ostruct a state	or local
Sourc	e: Project Plans.				

7.	GEOLOGY AND SOILS. Would the project:				
		Potentially Significant Impacts	Significant Unless Mitigated	Less Than Significant Impact	No Impact
7.a.	Directly or indirectly cause potential substantial adverse effects, including the risk of loss, injury, or death involving the following, or create a situation that results in:				
	 Rupture of a known earthquake fault, as delineated on the most recent Alquist-Priolo Earthquake Fault Zoning Map issued by the State Geologist for the area or based on other substantial evidence of a known fault? Note: Refer to Division of Mines and Geology Special Publication 42 and the County Geotechnical Hazards Synthesis Map. 		Х		

Discussion: A Geotechnical Study prepared by Sigma Prime Geosciences, Inc., dated April 21, 2010 (Geotechnical Study), submitted for the project, determined the following:

"Fault Rupture - The site is not located in the Alquist-Priolo special studies area or zone where fault rupture is considered likely (California Division of Mines and Geology, 1974). Therefore, active faults are not believed to exist beneath the site, and the potential for fault rupture to occur at the site is low, in our opinion."

To incorporate the full recommendations of the Geotechnical Study the following mitigation measure has been added:

<u>Mitigation Measure 11</u>: Prior to Planning approval of the building permit for the project, the applicant shall demonstrate compliance with the recommendations of the Geotechnical Study prepared by Sigma Prime Geosciences, Inc., dated April 21, 2010 (Geotechnical Study).

Source: San Mateo County Geotechnical Hazards Synthesis Map, California Geological Survey -Alquist-Priolo Earthquake Fault Zones, Project Plans, Field Observation, County GIS Resource Maps, and Geotechnical Study prepared by Sigma Prime Geosciences, Inc., dated April 21, 2010.

ii.	Strong seismic ground shaking?		Х	
ii.	Strong seismic ground shaking?		Х	

Discussion: The submitted Geotechnical Report noted that the project site cited is located within an active seismic area. Given the location moderate to large earthquakes are probable along several active faults in the greater Bay Area over a 30- to 50-year design life. Strong ground shaking should therefore be expected several times during the design life of the structure, as is typical for sites throughout the Bay Area. The report recommends that site improvements should be designed and constructed in accordance with current earthquake resistance standards.

Mitigation Measure 11 has been added to require the project to comply with the full recommendations of the Geotechnical Study.

Source: San Mateo County Geotechnical Hazards Synthesis Map, California Geological Survey -Alquist-Priolo Earthquake Fault Zones, Project Plans, Field Observation, County GIS Resource Maps, and Geotechnical Study prepared by Sigma Prime Geosciences, Inc., dated April 21, 2010.

iii. Seismic-related ground failure,	Х	
including liquefaction and differential		
settling?		

Discussion: The submitted geotechnical report notes that differential compaction occurs during moderate and large earthquakes when soft or loose, natural or fill soils are densified and settle, often unevenly across a site. Due to the upper 11 feet of loose sand, differential compaction is likely to occur during an earthquake, with about 1 to 2 inches of differential settlement estimated. The report found that the likelihood of significant structural damage to the structure from differential compaction is low, however, precautions should be made to prevent expensive cosmetic damage.

The report also discussed the potential for liquefaction at the project site. The report notes that liquefaction occurs when loose, saturated sandy soils lose strength and flow like a liquid during earthquake shaking. Ground settlement often accompanies liquefaction. Soils most susceptible to liquefaction are saturated, loose, silty sands, and uniformly graded sands. Loose sands were found below the water table. The report finds that the likelihood of liquefaction occurring at this site is high. Liquefaction is estimated to result in as much as 2 inches of vertical settlement, based on Idriss and

Boulanger (2008). Lateral spreading toward the nearby creek is difficult to quantify. The maximum amount that may be expected adjacent to the creek is about 21 inches (Idriss and Boulanger, 2008). At the house location, this value is likely to be lower. It was the engineer's opinion that about 5 to 10 inches of lateral spreading may be possible. Therefore, the following mitigation measure was included to address the issue of liquefaction:

Mitigation Measure 12: Resistance to lateral loads may be provided by passive pressure acting against the sides of foundation, neglecting the upper 1-foot of the soil, and by base friction below the foundations. An equivalent fluid weight of 300 pcf shall be used in design to calculate the passive pressure. Although the upper 1 foot of soil should be neglected for passive resistance, the passive pressure should be calculated from the ground surface. A base friction coefficient of 0.30, multiplied by the vertical dead load shall be used to calculate the base friction lateral resistance. Compliance with this mitigation measure shall be demonstrated prior to building permit issuance.

Source: San Mateo County Geotechnical Hazards Synthesis Map, California Geological Survey -Alquist-Priolo Earthquake Fault Zones, Project Plans, Field Observation, County GIS Resource Maps, and Geotechnical Study prepared by Sigma Prime Geosciences, Inc., dated April 21, 2010.

iv. Landslides?			Х	
-----------------	--	--	---	--

Discussion: The parcel has been designated as an area with Landslide Susceptibility I based on information gathered from the U.S. Geological Survey. Such areas have the lowest susceptibility to soil instability and a decreased potential for occurrences of a landslide.

Mitigation Measure 11 has been added to require the project to comply with the full recommendations of the Geotechnical Study.

Source: State of California Seismic Hazard Zone Map/San Mateo County Landslide Susceptibility Map and Geotechnical Study prepared by Sigma Prime Geosciences, Inc., dated April 21, 2010.

v. Coastal cliff/bluff instability or erosion?		Х
Note to reader: This question is looking at instability under current conditions. Future, potential instability is looked at in Section 7 (Climate Change).		

Discussion: The project site is not located adjacent to a Coastal cliff/bluff.

Source: Project Location.

7.b.	Result in substantial soil erosion or the	Х		
	loss of topsoil?			

Discussion: The project involves approximately 120 cubic yards of earthwork. While the proposed grading is relatively minor given the presence of sensitive habitats on the parcel, the following mitigation measure has been included to ensure that there are no significant impacts:

Mitigation Measure 13: Prior to commencement of the project, the applicant shall submit to the Planning Department for review and approval an erosion and drainage control plan that shows how the transport and discharge of soil and pollutants from and within the project site shall be minimized. The plan shall be designed to minimize potential sources of sediment, control the amount of runoff and its ability to carry sediment by diverting incoming flows and impeding internally generated flows,

and retain sediment that is picked up on the project site through the use of sediment-capturing devices. The plan shall also limit application, generation, and migration of toxic substances, ensure the proper storage and disposal of toxic materials, and apply nutrients at rates necessary to establish and maintain vegetation without causing significant nutrient runoff to surface waters. Said plan shall adhere to the San Mateo County Wide Stormwater Pollution Prevention Program "General Construction and Site Supervision Guidelines," including:

- a. Sequence construction to install sediment-capturing devices first, followed by runoff control measures and runoff conveyances. No construction activities shall begin until after all proposed measures are in place.
- b. Minimize the area of bare soil exposed at one time (phased grading).
- c. Clear only areas essential for project activities.
- d. Within five days of clearing or inactivity, stabilize bare soils through either non-vegetative BMPs, such as mulching, or vegetative erosion control methods such as seeding. Vegetative erosion control shall be established within two weeks of seeding/planting.
- e. Project site entrances shall be stabilized immediately after grading and frequently maintained to prevent erosion and control dust.
- f. Control wind-born dust through the installation of wind barriers such as hay bales and/or sprinkling.
- g. Soil and/or other construction-related material stockpiled on-site shall be placed a minimum of 200 feet from all wetlands and drain courses. Stockpiled soils shall be covered with tarps at all times of the year.
- h. Intercept runoff above disturbed slopes and convey it to a permanent channel or storm drains by using earth dikes, perimeter dikes or swales, or diversions. Use check dams where appropriate.
- i. Provide protection for runoff conveyance outlets by reducing flow velocity and dissipating flow energy.
- j. Install storm drain inlet protection that traps sediment before it enters any adjacent storm sewer systems. This barrier shall consist of filter fabric, straw bales, gravel, or sandbags.
- k. Install sediment traps/basins at outlets of diversions, channels, slope drains, or other runoff conveyances that discharge sediment-laden water. Sediment traps/ basins shall be cleaned out when 50 percent full (by volume).
- I. Use silt fence and/or vegetated filter strips to trap sediment contained in sheet flow. The maximum drainage area to the fence should be 0.5-acre or less per 100 feet of fence. Silt fences shall be inspected regularly, and sediment removed when it reaches 1/3 the fence height. Vegetated filter strips should have relatively flat slopes and be vegetated with erosion resistant species.
- m. Utilize coir fabric/netting on sloped graded areas to provide a reduction in water velocity, erosive areas, habitat protection, and topsoil stabilization.

n. Throughout the construction period, the applicant shall conduct regular inspections of the condition and operational status of all structural BMPs required by the approved Erosion Control Plan.

Source: Project Location; Project Plans.

7.c.	Be located on a geologic unit or soil that is unstable, or that would become unstable as a result of the project, and potentially result in on- or off-site landslide, lateral spreading, subsidence,		Х	
	severe erosion, liquefaction or collapse?			

Discussion: See discussion under 7.a. and 7.b., above.

Source: Project Location; State of California Seismic Hazard Zone Map/San Mateo County Landslide Susceptibility Map; Geotechnical Study prepared by Sigma Prime Geosciences, Inc., dated April 21, 2010.

7.d.	Be located on expansive soil, as defined		Х
	in Table 18-1-B of Uniform Building		
	Code, creating substantial direct or		
	indirect risks to life or property?		

Discussion: The Geotechnical Study does not identify expansive soils as a significant concern at the property.

Source: Project Location; San Mateo County Geotechnical Hazards Synthesis Map; California Geological Survey -Alquist-Priolo Earthquake Fault Zones; County GIS Resource Maps; Geotechnical Study prepared by Sigma Prime Geosciences, Inc., dated April 21, 2010.

7.e. Have soils incapable of adequately supporting the use of septic tanks or alternative wastewater disposal syste where sewers are not available for the disposal of wastewater?	X
--	---

Discussion: The project site does not require a septic tank or alternative wastewater disposal system. The project site is served by a municipal sewer service provider and there is an available connection to service this property.

Source: Project location.

7.f. Directly or indirectly destroy a unique paleontological resource or site or unique geologic feature?			Х	
---	--	--	---	--

Discussion: See the discussion under Section 5 of this report.

Source: Project Plans; Project Location.

8.	CLIMATE CHANGE. Would the project:					
		Potentially Significant Impacts	Significant Unless Mitigated	Less Than Significant Impact	No Impact	
8.a.	Generate greenhouse gas (GHG) emissions (including methane), either directly or indirectly, that may have a significant impact on the environment?		Х			
phas Califo	Discussion: A minor temporary increase in greenhouse gasses may occur during the construction phase. Vehicles and equipment associated with the construction phase of the project are subject to California Air Resources Board emission standards. Although the project scope is not likely to significantly generate greenhouse gases, the following mitigation measure is recommended.					
<u>Mitig</u> all tin	ation Measure 14 : The applicant shall implenes:	ement the follo	wing basic co	nstruction me	asures at	
a.	Idling times shall be minimized either by shu the maximum idling time to 5 minutes (as re Measure Title13, Section 2485 of California be provided for construction workers at all a	quired by the (Code of Regu	California Airbo	orne Toxic Co	ntrol	
b.	All construction equipment shall be maintain manufacturer's specifications. All equipment evaluator.				issions	
C.	Post a publicly visible sign with the telephon agency regarding dust complaints. This pers corrective action within 48 hours. The Air Dis ensure compliance with applicable regulatio	son, or his/her strict's phone r	designee, sha	II respond and	d take	
Sour	ce: California Air Resources Board, San Mat	teo County End	ergy Efficiency	/ Climate Actio	on Plan.	
8.b.	Conflict with an applicable plan (including a local climate action plan), policy or regulation adopted for the purpose of reducing the emissions of greenhouse gases?				Х	
Actio the b Stand	ussion: The project does not conflict with th n Plan provided that the mitigation measure uilding permit stage, the project is also requir dards Code, which includes requirements for	outlined in Sec red to comply v energy saving	tion 8.a, abov with the Califo measures.	e is implemen	ted. At	
8.c.	ce: San Mateo County Energy Efficiency Clin Result in the loss of forestland or conversion of forestland to non-forest use, such that it would release signifi- cant amounts of GHG emissions, or significantly reduce GHG sequestering?		<u>a11.</u>		Х	

Discussion: The project site is not located in an area identified as forestland.

Source: Project Location.

8.d.	Expose new or existing structures and/or		Х
	infrastructure (e.g., leach fields) to		
	accelerated coastal cliff/bluff erosion due		
	to rising sea levels?		

Discussion: The project location is not located on a coastal cliff/bluff. The project site is located approximately 1,100 feet from the nearest coastal bluff. While the areas closest to the bluff are noted as being susceptible to erosion due to rising sea levels. The project site is located outside of these areas.

Source: Project Location; County of San Mateo Office of Sustainability, Sea Change, Sea Level Rise Vulnerability Assessment.

8.e.	Expose people or structures to a		Х
	significant risk of loss, injury or death		
	involving sea level rise?		

Discussion: See discussion under question 8.d., above.

Source: Project Location; County of San Mateo Office of Sustainability, Sea Change, Sea Level Rise Vulnerability Assessment.

8.f.	Place structures within an anticipated 100-year flood hazard area as mapped on a Federal Flood Hazard Boundary or Flood Insurance Rate Map or other flood		x
	Flood Insurance Rate Map or other flood		
	hazard delineation map?		

Discussion: The project site is located in Flood Zone X designated as an area of minimal flood hazard, usually depicted on FIRMS as above the 500-year flood level

Source: FEMA Flood Insurance Rate Map Community Panel No. 06081C 252F, map revised August 2, 2017).

8.g.	Place within an anticipated 100-year flood hazard area structures that would		Х	
	impede or redirect flood flows?			
				l

Discussion: See discussion under question 8.f., above.

Source: FEMA Flood Insurance Rate Map (Community Panel No. 06081C 252F, map revised August 2, 2017).

9.	HAZARDS AND HAZARDOUS MATERIA	LS. Would th	e project:		
		Potentially Significant Impacts	Significant Unless Mitigated	Less Than Significant Impact	No Impact
9.a.	Create a significant hazard to the public or the environment through the routine transport, use, or disposal of hazardous materials (e.g., pesticides, herbicides, other toxic substances, or radioactive material)?				Х
propo neigh public	ission: The proposed project is for the consistent residence is consistent with the type and borhood. The project does not involve element or environment through the routine transpose. Project Location; Project Plans.	d scope of devents that would	velopment pre d result in a si	sent in the sur gnificant haza	rounding rd to the
9.b.	Create a significant hazard to the public or the environment through reasonably foreseeable upset and accident condi- tions involving the release of hazardous materials into the environment?				х
propo neigh public releas	Ission: The proposed project is for the consistent residence is consistent with the type and borhood. The project does not involve element or environment through reasonably foresees of hazardous materials into the environment	d scope of dev ents that woul able upset and	velopment pre d result in a si	sent in the sur gnificant haza	rounding rd to the
9.c.	ce: Project Plans; Project Location. Emit hazardous emissions or handle hazardous or acutely hazardous materials, substances, or waste within one-quarter mile of an existing or proposed school?				Х
handl locate	Ission: The project does not include element e hazardous or acutely hazardous materials, ed within one-quarter mile of an existing or pr ce: Project Plans; Project Location.	, substances, o	or waste. The		
9.d.	Be located on a site which is included on a list of hazardous materials sites compiled pursuant to Government Code Section 65962.5 and, as a result, would it create a significant hazard to the public or the environment?				Х

Discussion: The project site is not included on a list of hazardous materials sites.

Source: California Department of Toxic Substances Control, Hazardous Waste and Substances Site List.

9.e.	For a project located within an airport land use plan or, where such a plan has not been adopted, within 2 miles of a public airport or public use airport, result in a safety hazard or excessive noise for people residing or working in the project		Х	
	people residing or working in the project area?			

Discussion: Based on the Half Moon Bay Airport Land Use Compatibility Plan, as adopted on October 9, 2014, the project site is located outside Zone 7 - Airport Influence Area (AIA). Aircraft accident level is considered to be low at the site.

Source: Project Application/Plans, San Mateo County GIS Resource Maps; Half Moon Bay ALUCP.

9.f.	Impair implementation of or physically		>
	interfere with an adopted emergency response plan or emergency evacuation		
	plan?		

Discussion: The project will not physically interfere with an adopted emergency plan. The project site is located in a developed coastal area and is served by emergency response agencies such as the Coastside Fire Protection District and the San Mateo County Sheriff's Department.

Source: Project Application/Plans and San Mateo County GIS Resource Maps.

9.g.	Expose people or structures, either directly or indirectly, to a significant risk		X
	of loss, injury or death involving wildland fires?		

Discussion: The project site is not located within a wildland urban interface area nor is the project site within a designated moderate, high, or very high fire severity zone.

Source: Project Application/Plans and San Mateo County GIS Resource Maps.

9.h.	Place housing within an existing 100-year flood hazard area as mapped on a Federal Flood Hazard Boundary or		Х
	Flood Insurance Rate Map or other flood hazard delineation map?		

Discussion: See discussion under Section 8.f., above.

Source: FEMA Flood Insurance Rate Map (Community Panel No. 06081C 252F, map revised August 2, 2017).

9.i.	Place within an existing 100-year flood hazard area structures that would impede or redirect flood flows?		Х

Discussion: See discussion under Section 8.f., above.

Source: FEMA Flood Insurance Rate Map (Community Panel No. 06081C 252F, map revised August 2, 2017).

9.j.	Expose people or structures to a signifi-		х
	cant risk of loss, injury or death involving		
	flooding, including flooding as a result of		
	the failure of a levee or dam?		

Discussion: The Biological Report identified the presence of a dam located 1.5 miles upstream from the project site. The project consultant Geologist, Sigma Prime Geosciences, Inc., (Consultant) estimated the potential runoff resulting from a dam break and determined that a 3.6 percent increase in the runoff for this watershed area would potentially occur. Based on this increase, the potential impact on the areas located downstream has been determined by the Consultant to be less than significant. Also reference response to Section.

As part of the review of the neighboring development (immediately to the West of the project site) the Coastal Commission (CCC), expressed concern that the site is likely to be flooded because it is in a flood plain of a creek. However, FEMA does not designate the area as a flood plain. The site is in an area designated as "Zone X", which is an area at low risk for flooding. The creek is seasonal, draining a watershed of about 720 acres. The consultants constructed a typical cross section of the creek, which found it is incised to a depth of about 5 feet, and with tops of banks about 20 feet apart. The cross-sectional area of the creek is about 60 square feet. Upstream of the site, there are two concrete culverts under Highway 1, each 5 feet in diameter, for a total area of 39.3 square feet. The consultants performed a hydrologic analysis of the watershed, and found that the depth of water in the cross is estimated to be about 2.5 feet during a 100-year storm. Therefore, it was determined that flood water would not leave the incised creek bed.

While there was concern that the channel of the creek is likely to migrate over the lifetime of the proposed house and possibly threaten the house. The Consultants disagreed noting that the property lines were established approximately 110 years ago and were defined by the centerline of the creek. The property lines are still in the centerline of the creek, suggesting that the creek has not significantly migrated over time.

The Consultant provided the following additional detail at that time:

• "The reservoir is located 7,500 feet upstream of the subject property. It covers an area of about 30,000 square feet. An aerial photograph of the reservoir when it was nearly dry shows a maximum depth of about 5 to 7 feet. Based on an average depth of the entire reservoir of 5 feet, the volume of the reservoir is about 3.4 acre-feet. The watershed area is about 720 acres.

• Based on the method of Froehlich (1995), we estimated that the volume of flow at the subject site due to a dam break would be 212 cubic feet per second (cfs). The attached spreadsheet outlines the procedure with the equation. The estimate is based on a very conservative reservoir volume and the assumption that the entire dam would be removed instantly. In reality, the dam would breach over a period of time, and the breach is unlikely to be as wide as the whole dam. We had already estimated 20a peak flow during a 100-year storm of 119 cfs. In the somewhat unlikely event that the two peak flows coincided, a total flow of volume of 331 cfs would result. Our earlier estimate of flow heights within the creek channel yields an estimated peak elevation within the creek bed of about 48.5 feet.

The ground elevation of the property where the lower portion of the house is to be located ranges from 49.7 feet to 51.0 feet. Therefore, the house would not be flooded."

Source: FEMA Flood Insurance Rate Map, Sigma Prime response letters dated May 3, September 12, and October 25, 2016.

9.k. Inundation by seiche, tsunami, or mudflow?				Х	
---	--	--	--	---	--

Discussion: The project site is not in a mapped hazard zone for seiche, tsunami, and/or mudflows. **Source:** Project Location.

10.	HYDROLOGY AND WATER QUALITY.	Vould the proj	ect:		
		Potentially Significant Impacts	Significant Unless Mitigated	Less Than Significant Impact	No Impact
10.a.	Violate any water quality standards or waste discharge requirements or otherwise substantially degrade surface or ground water quality (consider water quality parameters such as temperature, dissolved oxygen, turbidity and other typical stormwater pollutants (e.g., heavy metals, pathogens, petroleum derivatives, synthetic organics, sediment, nutrients, oxygen-demanding substances, and trash))?		Х		
issuar less th comm <u>Mitiga</u> begini	and Best Management Practices (BMPs), as the of the required building permit. The projution man significant impacts. The following addition tunicate timing and responsibility requirement ation Measure 15: The applicant shall im ning of grading or construction operations. ciated building permit for the project has be	ect, as propos onal measures its: plement erosi Such activiti	ed and condit are included on control me	ioned, would r to clearly easures prior	esult in to the
opera Devel appro	ation Measure 16 : The project shall inclu tion and maintenance of the project for the opment Director. The project shall identify priate to the uses conducted on-site to effe water runoff and other water runoff produc	e review and a / best manage ectively prohit	approval by th ement practic bit the dischar	e Community es (BMPs)	/
Sourc	ce: Project Application/Plans.				
10.b.	Substantially decrease groundwater supplies or interfere substantially with groundwater recharge such that the project may impede sustainable groundwater management of the basin?				x

Discussion: The project will not involve direct use of groundwater as a domestic water source as the project site is located in a developed residential zone already serviced by Coastside County Water District (CCWD). Coastside County Water District has verified the ability to provide domestic water service to this project.

Source: Project Location; Project Plans.

10.c.	Substantially alter the existing drainage pattern of the site or area, including through the alteration of the course of a stream or river or through the addition of impervious surfaces, in a manner that would:		
	i. Result in substantial erosion or siltation on- or off-site;		x

Discussion: The project involves only minor grading (approximately 120 cubic yards) and would not involve significant change in existing site topography. The project would not significantly alter site topography and would not impact the creek southeast of the parcel due to the proposed 30-foot creek setback. The project's impervious areas will increase but proposed new drainage facilities (as shown on the site plan) would capture and filter increased site runoff flow and volume in compliance with the County's Guidelines for Drainage Review.

Source: Project Location; Project Plans.

ii.	Substantially increase the rate or		Х
	amount of surface runoff in a manner		
	which would result in flooding on- or		
	off-site;		

Discussion: The project proposes to introduce 2,388 sq. ft. of new impervious surface to the project site. The project is subject to compliance with the County's Drainage Policy and Provision C.3.i. of the San Francisco Bay Region Municipal Regional Permit which requires that the design of a project include measures to maintain the surface runoff at its current levels.

Source: Project Plans.

 iii. Create or contribute runoff water which would exceed the capacity of existing or planned stormwater drainage systems or provide substantial additional sources of polluted runoff; or 			Х		
Discussion: See discussion under Question 10()(ii).				
Source: Project Plans.					
iv. Impede or redirect flood flows?			х		
Discussion: The project site is not located within an area mapped for flooding. See additional discussion under Question 10(c)(ii).					

Source: Project Plans.

10.d.	In flood hazard, tsunami, or seiche zones, risk release of pollutants due to project inundation?				X
Discu	ission: The project parcel is not located in a	a mapped flo	ood hazard, tsu	nami, or seiche	e zones.
Sourc	ce: Project Location.				
10.e.	Conflict with or obstruct implementation of a water quality control plan or sustainable groundwater management plan?				X
Water excep Water	ication, or an alternative sustainability plan". Board is required for anyone that extracts g tion of small domestic well users, must file a Board each year and pay associated fees.	groundwater a groundwate	from an unmar er extraction re by has been de	naged area, wil port with the Si esignated by th	h the ate State
includ State's projec Basin compl waste Basin Sourc Regio	rtment of Water Resources as a "very low" p le a well or other groundwater draw, no grou s Sustainable Groundwater Management Ac t site lies within the San Mateo Coastal Sub Water Quality Control Plan (Basin Plan). A ly with the Basin Plan, as was discussed und discharge permit requirements will ensure t	ndwater ma ct. With rega Basin as ide s such, any der Questior hat the proje ater Quality (nagement plan ard to water qua ntified within th potential discha 10(a). Complia ect will not conf Control Plan (B	is required un ality control pla be San Francis arge from a site ance with the S lict with the add asin Plan), Cal	der the ns, the co Bay must SWRCB opted
includ State's projec Basin compl waste Basin Sourc Regio	rtment of Water Resources as a "very low" p le a well or other groundwater draw, no grou s Sustainable Groundwater Management Ac et site lies within the San Mateo Coastal Sub Water Quality Control Plan (Basin Plan). Ac ly with the Basin Plan, as was discussed und discharge permit requirements will ensure t Plan. ce: San Francisco Bay Basin (Region 2) Wa nal Water Quality Control Board (San Franc	ndwater ma ct. With rega Basin as ide s such, any der Questior hat the proje ater Quality (nagement plan ard to water qua ntified within th potential discha 10(a). Complia ect will not conf Control Plan (B	is required un ality control pla be San Francis arge from a site ance with the S lict with the add asin Plan), Cal	der the ns, the co Bay must SWRCB opted
includ State's projec Basin compl waste Basin Sourc Regio Map, 0 10.f.	rtment of Water Resources as a "very low" p le a well or other groundwater draw, no grou s Sustainable Groundwater Management Ac et site lies within the San Mateo Coastal Sub Water Quality Control Plan (Basin Plan). Ac ly with the Basin Plan, as was discussed und discharge permit requirements will ensure t Plan. ce: San Francisco Bay Basin (Region 2) Wa nal Water Quality Control Board (San Franc California Department of Water Resources. Significantly degrade surface or ground-	ndwater ma ct. With rega Basin as ide s such, any der Questior hat the proje ater Quality (isco Bay Re	nagement plan ard to water qua ntified within th potential discha 10(a). Complia ect will not conf Control Plan (B	is required un ality control pla be San Francis arge from a site ance with the S lict with the add asin Plan), Cal	der the ns, the co Bay e must SWRCB opted ifornia ritization
includ State's projec Basin compl waste Basin Sourc Regio Map, 0 10.f. Discu	rtment of Water Resources as a "very low" p le a well or other groundwater draw, no grou s Sustainable Groundwater Management Ac et site lies within the San Mateo Coastal Sub Water Quality Control Plan (Basin Plan). Ac ly with the Basin Plan, as was discussed und discharge permit requirements will ensure t Plan. ce: San Francisco Bay Basin (Region 2) Wa nal Water Quality Control Board (San Franc California Department of Water Resources. Significantly degrade surface or ground- water water quality?	ndwater ma ct. With rega Basin as ide s such, any der Questior hat the proje ater Quality (isco Bay Re	nagement plan ard to water qua entified within th potential discha 10(a). Complia ect will not conf Control Plan (B gion); 2019 SG	is required una ality control pla be San Francis arge from a site ance with the S lict with the add asin Plan), Cal MA Basin Prio	der the ns, the co Bay e must SWRCB opted ifornia ritization
includ State's projec Basin compl waste Basin Sourc Regio Map, 0 10.f. Discu	 Attempt of Water Resources as a "very low" ple a well or other groundwater draw, no group is Sustainable Groundwater Management Actes ite lies within the San Mateo Coastal Sub Water Quality Control Plan (Basin Plan). At ly with the Basin Plan, as was discussed under discharge permit requirements will ensure the Plan. Ce: San Francisco Bay Basin (Region 2) Water Quality Control Board (San Franc California Department of Water Resources. Significantly degrade surface or groundwater water quality? Ission: See discussion under 10.a. and 10. 	ndwater ma ct. With rega Basin as ide s such, any der Questior hat the proje ater Quality (isco Bay Re	nagement plan ard to water qua entified within th potential discha 10(a). Complia ect will not conf Control Plan (B gion); 2019 SG	is required una ality control pla be San Francis arge from a site ance with the S lict with the add asin Plan), Cal MA Basin Prio	der the ns, the co Bay e must SWRCB opted ifornia ritization
includ State's projec Basin compl waste Basin Sourc 10.f. Discu Sourc 10.g.	 rtment of Water Resources as a "very low" ple a well or other groundwater draw, no groups Sustainable Groundwater Management Act site lies within the San Mateo Coastal Sub Water Quality Control Plan (Basin Plan). At ly with the Basin Plan, as was discussed under discharge permit requirements will ensure the Plan. ce: San Francisco Bay Basin (Region 2) Water Quality Control Board (San Francic California Department of Water Resources. Significantly degrade surface or groundwater water quality? resion: See discussion under 10.a. and 10. ce: Project Plans; County of San Mateo Drama Result in increased impervious surfaces 	ndwater ma ct. With rega Basin as ide s such, any der Questior hat the proje ater Quality (isco Bay Re b., above. inage Policy	nagement plan ard to water qua entified within th potential discha 10(a). Complia ect will not conf Control Plan (B gion); 2019 SG	is required una ality control pla be San Francis arge from a site ance with the S lict with the add asin Plan), Cal MA Basin Prio	der the ns, the co Bay must SWRCB opted ifornia ritization

	11. LAND USE AND PLANNING. Would the project:					
	Potentially Significant Impacts	Significant Unless Mitigated	Less Than Significant Impact	No Impact		
11.a. Physically divide an established community?				Х		
Discussion: The project involves development of a vacant parcel, or infilling, of an existing developed residential neighborhood that will not divide the established community. Source: Project Location; Project Plans.						
 11.b. Cause a significant environmental impact due to a conflict with any land use plan, policy or regulation adopted for the purpose of avoiding or mitigating an environmental effect? 				X		
 Discussion: The proposed project does not confirregulation adopted for the purpose of avoiding or reproject use is consistent with the applicable Zoning General Plan Policies. Source: Project Plans; Project Location; San Mate General Plan, San Mateo County Local Coastal Programmers Project Location; San Mateo County Local Coastal Programmers Project Plans; Project Location; San Mateo County Local Coastal Programmers Plan, San Mateo County Local Coastal Programmers Plans; Project Location; San Mateo County Local Coastal Plans; Plans	nitigating an e g Regulations, eo County Zo	nvironmental Local Coasta	effect. The pr I Program, an	oposed d		
11.c. Serve to encourage off-site development of presently undeveloped areas or increase development intensity of already developed areas (examples include the introduction of new or expanded public utilities, new industry, commercial facilities or recreation activities)?				X		
of presently undeveloped areas or increase development intensity of already developed areas (examples include the introduction of new or expanded public utilities, new industry, commercial facilities or recreation	ject, including ct would be se	proposed utili erved by wate	ties, will result r and sewer se	al use in ervices		

12. MINERAL RESOURCES. Would the project:							
		Potentially Significant Impacts	Significant Unless Mitigated	Less Than Significant Impact	No Impact		
12.a.	Result in the loss of availability of a known mineral resource that would be of value to the region or the residents of the State?				Х		
projec Sourc	Discussion: The project site is not located in an area known for mineral resources nor does the project involve mineral extraction. Source: Project Location; San Mateo County General Plan; San Mateo County GIS Resource Maps.						
12.b.	Result in the loss of availability of a locally important mineral resource recovery site delineated on a local general plan, specific plan or other land use plan?				Х		
	Discussion: See discussion under 12.a., above. Source: Project Location; San Mateo County General Plan; San Mateo County GIS Resource						
Maps.							

13.	NOISE. Would the project result in:				
		Potentially Significant Impacts	Significant Unless Mitigated	Less Than Significant Impact	No Impact
13.a.	Generation of a substantial temporary or permanent increase in ambient noise levels in the vicinity of the project in excess of standards established in the local general plan or noise ordinance, or applicable standards of other agencies?				Х

Discussion: During project construction, excessive noise could be generated, particularly during grading and excavation activities. However, the project is subject to the County's Noise Ordinance which limits the days and hours of construction related activities. Once construction is complete, the project site is not expected to generate noise which would violate the San Mateo County Noise Ordinance.

Source: Project Plans, San Mateo County Noise Ordinance.

13.b.	Generation of excessive ground-borne vibration or ground-borne noise levels?				Х	
Discussion: There are no aspects of the project that would include generation of excessive ground borne vibration or ground-borne noise levels. Source: Project Plans.						
13.c.	For a project located within the vicinity of a private airstrip or an airport land use plan or, where such a plan has not been adopted, within 2 miles of a public airport or public use airport, exposure to people residing or working in the project area to excessive noise levels?			Х		

airport noise exposure contours identified in the Half Moon Bay Airport Land Use Plan and is therefore not exposed to significant levels of aircraft noise. The project is not located in the vicinity of a private airstrip.

Source: Project Application/Plans, San Mateo County Noise Ordinance and Airport Land Use Compatibility Plan (ALUCP).

14.	POPULATION AND HOUSING. Would the project:					
		Potentially Significant Impacts	Significant Unless Mitigated	Less Than Significant Impact	No Impact	
14.a.	Induce substantial unplanned population growth in an area, either directly (for example, by proposing new homes and businesses) or indirectly (for example, through extension of roads or other infrastructure)?				х	
not inv drivew	Discussion: The project involves the construction of one new home on a vacant parcel and does not involve the establishment of a business. The project involves pavement of a small portion of the driveway through the parcel to connect the property to the existing paved portion 3rd Avenue and does not involve extension of a road.					
Sourc	e: Project Application/Plans.					
14.b.	Displace substantial numbers of existing people or housing, necessitating the construction of replacement housing elsewhere?				x	
	ssion: The project property is currently unc t result in displacement of substantial numb				e parcel	

Source: Project Location; Project Plans.

15. PUBLIC SERVICES. Would the project result in substantial adverse physical impacts associated with the provision of new or physically altered government facilities, the need for new or physically altered governmental facilities, the construction of which could cause significant environmental impacts, in order to maintain acceptable service ratios, response times or other performance objectives for any of the public services:

		Potentially Significant Impacts	Significant Unless Mitigated	Less Than Significant Impact	No Impact	
15.a.	Fire protection?			Х		
15.b.	Police protection?			Х		
15.c.	Schools?			Х		
15.d.	Parks?			Х		
15.e.	Other public facilities or utilities (e.g., hospitals, or electrical/natural gas supply systems)?			Х		
Discussion: The current level of public services will not be significantly affected by the addition of one new single-family residence in the neighborhood.						

Source: Project Location; Project Plans.

16.	RECREATION . Would the project:				
		Potentially Significant Impacts	Significant Unless Mitigated	Less Than Significant Impact	No Impact
16.a.	Increase the use of existing neighborhood or regional parks or other recreational facilities such that substantial physical deterioration of the facility would occur or be accelerated?				Х

Discussion: The proposed development of the single vacant parcel with a single-family residence will not generate an increase in the use of existing recreational facilities beyond the service levels anticipated for the area.

Source: Project Location; Project Plans.

16.b. Include recreational facilities or require the construction or expansion of recreational facilities which might have an adverse physical effect on the environment?		Х
---	--	---

Discussion: The project does not include any recreational facilities. As described in Section 15.a., new or expanded recreational facilities will not be required by this project.

Source: Project Location; Project Plans.

17.	TRANSPORTATION. Would the project:				
		Potentially Significant Impacts	Significant Unless Mitigated	Less Than Significant Impact	No Impact
17.a.	Conflict with a program plan, ordinance or policy addressing the circulation system, including transit, roadway, bicycle and pedestrian facilities, and parking?				х
	ssion: The proposed single-family residend trian traffic nor change their patterns in the a				
Sourc	e: Project Plans; Project Location.				
17.b.	Would the project conflict or be inconsistent with CEQA Guidelines Section 15064.3, Subdivision (b) <i>Criteria</i> <i>for Analyzing Transportation Impacts</i> ?				х
	Note to reader: Section 15064.3 refers to land use and transportation projects, qualitative analysis, and methodology.				
Discussion: The project involves the development of a single vacant parcel with a single-family residence located in a residentially zoned neighborhood. The parcel is approximately 170 feet (as the crow flies) from Highway 1 (Cabrillo Highway) and is located within one-half mile of an existing bus stop. The proposed project is infill development and not of a scope/scale that would exceed a threshold of significance and/or result in significant impacts.					
Sourc	e: Project Plans; Project Location.	[[
17.c.	Substantially increase hazards due to a geometric design feature (e.g., sharp curves or dangerous intersections) or incompatible uses (e.g., farm equipment)?				Х

Discussion: The project does not include any changes to the publicly used accessed roads. The property is located on a private driveway which serves two other developed parcels. The private driveway is accessed from 3rd Avenue and no proposed alterations to this street are proposed at this time. The area surrounding the parcel is a residential neighborhood and the proposed development is compliant in both its scope and use.

Source: Project Location; Project Plans.

17	.d.	Result in inadequate emergency access?		Х

Discussion: The project does not impact existing emergency access. As mentioned previously, the project is accessed from an improved road and does not propose to alter the existing condition.

Source: Project Plans; Project Location.

18.	TRIBAL CULTURAL RESOURCES . Would the project:				
		Potentially Significant Impacts	Significant Unless Mitigated	Less Than Significant Impact	No Impact
18.a.	Cause a substantial adverse change in the significance of a tribal cultural resource, defined in Public Resources Code Section 21074 as either a site, feature, place or cultural landscape that is geographically defined in terms of the size and scope of the landscape, sacred place, or object with cultural value to a California Native American tribe, and that is:				
	 Listed or eligible for listing in the California Register of Historical Resources, or in a local register of historical resources as defined in Public Resources Code section 5020.1(k) 				Х
	ssion: See discussion under question 5.a., e: Project Location.	above.	I	I	l

 ii. A resource determined by the lead agency, in its discretion and supported by substantial evidence, to be significant pursuant to criteria set forth in Subdivision (c) of Public Resources Code Section 5024.1. (In applying the criteria set forth in Subdivision (c) of Public Resource Code Section 5024.1, the lead agency shall consider the significance of the resource to a California Native American tribe.) 	X					
Discussion: See discussion under question 5.a., above.						
Source: Project Location.						

19. UTILITIES AND SERVICE SYSTEMS. Would the project:							
		Potentially Significant Impacts	Significant Unless Mitigated	Less Than Significant Impact	No Impact		
19.a.	Require or result in the relocation or construction of new or expanded water, wastewater treatment or stormwater drainage, electric power, natural gas, or telecommunications facilities, the con- struction or relocation of which could cause significant environmental effects?				Х		
sanita to serv	Discussion: The project site will be serviced by Granada Community Services District (GCSD) for sanitary sewer service. Granada Community Services District has confirmed that it has the capacity to serve the project at the subject property. Any increase in the total wastewater treatment by GCSD would be minimal associated with one new single-family dwelling and associated residents.						
servic	roperty is served by Coastside County Wate e district. Coastside County Water District h t at the subject property.						
	sed new on-site drainage facilities as require cluded in the project and would minimize the						
	The infrastructure exists to serve this property and where necessary involves only minor improvements to extend service.						
Sourc	e: Project Plans; Project Location.						
19.b.	Have sufficient water supplies available to serve the project and reasonably foreseeable future development during normal, dry and multiple dry years?				Х		

	ssion: Discussion: See discussion under ce: Project Plans; Project Location.	19.a., above.				
19.c.	Result in a determination by the waste- water treatment provider which serves or may serve the project that it has adequate capacity to serve the project's projected demand in addition to the provider's existing commitments?				x	
	ssion: See discussion under 19.a., above. e: Project Plans; Project Location.					
19.d.	Generate solid waste in excess of State or local standards, or in excess of the capacity of local infrastructure, or otherwise impair the attainment of solid waste reduction goals?				Х	
Discussion: The project site is in a developed residential area already adequately serviced by GCSD, provides solid waste disposal service via an exclusive franchise agreement with Recology of the Coast. Any increase in the total solid waste would be minimal associated with one new single-family residence.						
Sourc	ce: Project Application/Plans; GCSD websit	e.				
	Commission Fordered State and local				V	

19.e. Comply with Federal, State, and local management and reduction statutes and regulations related to solid waste?				Х	
Discussion: Reference response to Section 17.f., above.					

Source: Project Plans; Project Location.

20.	WILDFIRE . If located in or near state responsibility areas or lands classified as very high fire hazard severity zones, would the project:				
		Potentially Significant Impacts	Significant Unless Mitigated	Less Than Significant Impact	No Impact
20.a.	Substantially impair an adopted emergency response plan or emergency evacuation plan?				х

Discussion: The project is not located in an area or lands classified as very high fire hazard severity zones. The area to the east of Highway 1 has areas of moderate and high fire severity zones and are designated state responsibility areas. However, the project is infill development

where all improvements are limited to the project site. The development of the project site will not impair or impact an adopted emergency response plan or emergency evacuation plan.

Source: Project Location; CAL-Fire Fire Hazard Severity Zone Maps.

20.b.	Due to slope, prevailing winds, and other factors, exacerbate wildfire risks, and thereby expose project occupants to, pollutant concentrations from a wildfire or the uncontrolled spread of a wildfire?		Х	
	the uncontrolled spread of a wildfire?			

Discussion: The project site is in an area which is not mapped for being at moderate risk for fire danger. As discussed, the project is infill development within a developed residential neighborhood, and the proposed project includes elements to improve fire safety. In the event there was a wildfire in the area the occupants would likely be exposed to pollutant concentrations and/or uncontrolled spread as would the other surrounding development.

Source: Project Location.

20.c.	Require the installation or maintenance of associated infrastructure (such as roads, fuel breaks, emergency water sources, power lines or other utilities) that may exacerbate fire risk or that may result in temporary or ongoing impacts to the environment?		X	
	the environment?			

Discussion: The project does not involve the installation or maintenance of associated infrastructure that may exacerbate fire risk or that may result in temporary on ongoing impacts to the environment. The project will be required to be fire sprinklered and constructed utilizing materials which are rated for the fire severity of the area, as required by the applicable building and fire codes.

Source: Project Location; Project Plans.

20.d. Expose people or structures to significant risks, including downslope or downstream flooding or landslides, as a result of runoff, post-fire slope instability, or drainage changes?	Х	
--	---	--

Discussion: The project location is relatively flat. However, the areas located on the east side of Highway 1 (opposite the project site) do have a moderate slope. These areas are not identified as areas which are at risk for landslides. Neither the project site nor the sloped portions to the east are in a mapped flood zone.

Source: Project Location, San Mateo County Hazard Maps.

21.	MANDATORY FINDINGS OF SIGNIFICA	NCE.			
		Potentially Significant Impacts	Significant Unless Mitigated	Less Than Significant Impact	No Impact
21.a.	Does the project have the potential to substantially degrade the quality of the environment, substantially reduce the habitat of a fish or wildlife species, cause a fish or wildlife population to drop below self-sustaining levels, threaten to eliminate a plant or animal community, substantially reduce the number or restrict the range of a rare or endangered plant or animal or eliminate important examples of the major periods of California history or prehistory?		X		
measu	ssion: While the project could result in sign ures have been included to reduce those imp ee: Project Location; Project Plans.	•		•	ation
21.b.	Does the project have impacts that are individually limited, but cumulatively considerable? ("Cumulatively consider- able" means that the incremental effects of a project are considerable when viewed in connection with the effects of past projects, the effects of other current projects, and the effects of probable future projects.)				x
of a sin projec consid for this	ssion: The property immediately to the wesngle-family residence and is close to complets. Therefore, the project would not have imlerable. Also, reference response to 16.f., as project.	etion. There a pacts that are bove. No cun	re no other pe individually lii	nding adjacer mited, but cun	nt nulatively
Sourc	e: Project Application/Plans; Project Location	on.			
21.c.	Does the project have environmental effects which will cause substantial adverse effects on human beings, either directly or indirectly?		X		
	ssion: See discussion of 21.a. and 21.b. e: Project Plans; Project Location.				

RESPONSIBLE AGENCIES. Check what agency has permit authority or other approval for the project.

AGENCY	YES	NO	TYPE OF APPROVAL
Bay Area Air Quality Management District			
Caltrans			
City			
California Coastal Commission	Х		Appealable Coastal Development Permit
County Airport Land Use Commission (ALUC)			
Other:			
National Marine Fisheries Service			
Regional Water Quality Control Board			
San Francisco Bay Conservation and Development Commission (BCDC)			
Sewer/Water District:			
State Department of Fish and Wildlife			
State Department of Public Health			
State Water Resources Control Board			
U.S. Army Corps of Engineers (CE)			
U.S. Environmental Protection Agency (EPA)			
U.S. Fish and Wildlife Service			

MITIGATION MEASURES		
	Yes	<u>No</u>
Mitigation measures have been proposed in project application.	Х	
Other mitigation measures are needed.		Х

The following measures are included in the project plans or proposals pursuant to Section 15070(b)(1) of the State CEQA Guidelines:

<u>Mitigation Measure 1</u>: The applicant shall submit a plan to the Planning and Building Department prior to the issuance of any building permit that, at a minimum, includes the "Basic Construction Mitigations Measures" as listed in Table 8-2 of the BAAQMD CEQA Guidelines (May 2017). These measures shall be implemented prior to beginning any ground disturbance and shall be maintained for the duration of the project activities:

- a. All exposed surfaces (e.g., parking areas, staging areas, soil piles, graded areas, and unpaved access road) shall be watered two times per day.
- b. All haul trucks transporting soil, sand, or other loose material off-site shall be covered.
- c. All visible mud or dirt track-out onto adjacent paved roads shall be removed using wet power vacuum street sweepers at least once per day. The use of dry power sweeping is prohibited.
- d. All vehicle speeds on unpaved roads shall be limited to 15 mph.
- e. Idling times shall be minimized either by shutting equipment or vehicles off when not in use or reducing the maximum idling time to 5 minutes (as required by the California Airborne Toxics Control Measure Title 13, Section 2485 of California Code of Regulations [CCR]). Clear signage shall be provided for construction workers at all access points.
- f. All construction equipment shall be maintained and properly tuned in accordance with manufacturer's specifications. All equipment shall be checked by a certified mechanic and determined to be running in proper condition prior to operation.
- g. Post a publicly visible sign with the telephone number and person to contact at the County regarding dust complaints. This person shall respond and take corrective action within 48 hours. The Bay Area Air Quality Management District's phone number shall also be visible to ensure compliance with applicable regulations.

Mitigation Measure 2: Any proposed construction or project related activities shall occur outside of the 30-foot buffer zone setback as required by the Local Coastal Program (LCP). Prior to the issuance of a building permit, the edge of the 30-feet buffer zone shall be surveyed in consultation with the biologist and added to the project survey and site plan for submittal and review by the Current Planning Section. Exclusion construction fencing shall be installed under supervision of the biologist which matches the established buffer zone to ensure construction related activities occur outside of the established buffer zone.

<u>Mitigation Measure 3</u>: Any initiation of project grading or construction or proposed trimming or removal of trees or shrubs shall occur only during bird non-nesting season (September 1 - February 14), unless performed in compliance with Mitigation Measure 4.

<u>Mitigation Measure 4</u>: In the event of initiation of project grading or construction or trimming or removal of trees or shrubs during the nesting season (February 15 - August 31), the applicant shall submit a pre-construction nesting bird survey prepared by a biologist.

<u>Mitigation Measure 5</u>: In the event that active nests are observed within the project site, suitable buffers shall be established, as determined by a qualified biologist, depending on the types of species observed, location of nests, and project construction activities conducted and may range from 25 to 75-foot buffers for passerine birds and up to 250-foot buffers for raptors.

Mitigation Measure 6: If concentrations of prehistoric or historic-era materials are encountered during project activities, all work in the immediate vicinity shall cease until a qualified archaeologist can evaluate the finds and make recommendations.

<u>Mitigation Measure 7</u>: The project applicant or archaeologist shall immediately notify the Current Planning Section of any discoveries made and shall provide the Current Planning Section with a copy of the archaeologist's report and recommendations prior to any further grading or construction activity in the vicinity.

Mitigation Measure 8: In the event of a discovery of a paleontological specimen, during any phase of the project, all work associated with the project shall cease until it can be evaluated by a professional paleontologist. Should loss or damage be detected, additional protective measures or further action (e.g., resource removal), as determined by a professional paleontologist, shall be implemented to mitigate the impact.

<u>Mitigation Measure 9</u>: In the event that prehistoric traces (human remains, artifacts, concentrations of shell/bone/rock/ash, etc.) are encountered, all construction activities within a fifty-meter radius of the find shall be stopped, the County Planning Department notified, and an archaeologist retained to examine the find and make appropriate recommendations. All contractors and sub-contractors shall be made aware of these requirements and shall adhere to all applicable laws including State Cultural Preservation laws.

Mitigation Measure 10: The property owner, applicant, and contractors must be prepared to carry out the requirements of California State law with regard to the discovery of human remains during construction, whether historic or prehistoric. In the event that any human remains are encountered during site disturbance, all ground-disturbing work shall cease immediately, and the County coroner shall be notified immediately, along with a qualified archaeologist. If the remains are of Native American origin, the Coroner must notify the Native American Heritage Commission (NAHC) within 24 hours. The NAHC then shall notify the Most Likely Descendent, who has 48 hours to make recommendations to the landowner for the disposition of the remains.

<u>Mitigation Measure 11</u>: Prior to Planning approval of the building permit for the project, the applicant shall demonstrate compliance with the recommendations of the Geotechnical Study prepared by Sigma Prime Geosciences, Inc., dated April 21, 2010 (Geotechnical Study).

Mitigation Measure 12: Resistance to lateral loads may be provided by passive pressure acting against the sides of foundation, neglecting the upper 1 foot of the soil, and by base friction below the foundations. An equivalent fluid weight of 300 pcf shall be used in design to calculate the passive pressure. Although the upper 1 foot of soil should be neglected for passive resistance, the passive pressure should be calculated from the ground surface. A base friction coefficient of 0.30, multiplied by the vertical dead load shall be used to calculate the base friction lateral resistance. Compliance with this mitigation measure shall be demonstrated prior to building permit issuance.

Mitigation Measure 13: Prior to commencement of the project, the applicant shall submit to the Planning Department for review and approval an erosion and drainage control plan that shows how the transport and discharge of soil and pollutants from and within the project site shall be minimized. The plan shall be designed to minimize potential sources of sediment, control the amount of runoff and its ability to carry sediment by diverting incoming flows and impeding internally generated flows, and retain sediment that is picked up on the project site through the use of sediment-capturing devices. The plan shall also limit application, generation, and migration of toxic substances, ensure the proper storage and disposal of toxic materials, and apply nutrients

at rates necessary to establish and maintain vegetation without causing significant nutrient runoff to surface waters. Said plan shall adhere to the San Mateo County Wide Stormwater Pollution Prevention Program "General Construction and Site Supervision Guidelines," including:

- a. Sequence construction to install sediment-capturing devices first, followed by runoff control measures and runoff conveyances. No construction activities shall begin until after all proposed measures are in place.
- b. Minimize the area of bare soil exposed at one time (phased grading).
- c. Clear only areas essential for project activities.
- d. Within five days of clearing or inactivity, stabilize bare soils through either non-vegetative BMPs, such as mulching, or vegetative erosion control methods such as seeding. Vegetative erosion control shall be established within two weeks of seeding/planting.
- e. Project site entrances shall be stabilized immediately after grading and frequently maintained to prevent erosion and control dust.
- f. Control wind-born dust through the installation of wind barriers such as hay bales and/or sprinkling.
- g. Soil and/or other construction-related material stockpiled on-site shall be placed a minimum of 200 feet from all wetlands and drain courses. Stockpiled soils shall be covered with tarps at all times of the year.
- h. Intercept runoff above disturbed slopes and convey it to a permanent channel or storm drains by using earth dikes, perimeter dikes or swales, or diversions. Use check dams where appropriate.
- i. Provide protection for runoff conveyance outlets by reducing flow velocity and dissipating flow energy.
- j. Install storm drain inlet protection that traps sediment before it enters any adjacent storm sewer systems. This barrier shall consist of filter fabric, straw bales, gravel, or sandbags.
- k. Install sediment traps/basins at outlets of diversions, channels, slope drains, or other runoff conveyances that discharge sediment-laden water. Sediment traps/ basins shall be cleaned out when 50 percent full (by volume).
- Use silt fence and/or vegetated filter strips to trap sediment contained in sheet flow. The maximum drainage area to the fence should be 0.5-acre or less per 100 feet of fence. Silt fences shall be inspected regularly, and sediment removed when it reaches 1/3 the fence height. Vegetated filter strips should have relatively flat slopes and be vegetated with erosion resistant species.
- m. Utilize coir fabric/netting on sloped graded areas to provide a reduction in water velocity, erosive areas, habitat protection, and topsoil stabilization.
- n. Throughout the construction period, the applicant shall conduct regular inspections of the condition and operational status of all structural BMPs required by the approved Erosion Control Plan.

<u>Mitigation Measure 14</u>: The applicant shall implement the following basic construction measures at all times:

- a. Idling times shall be minimized either by shutting equipment off when not in use or reducing the maximum idling time to 5 minutes (as required by the California Airborne Toxic Control Measure Title13, Section 2485 of California Code of Regulations [CCR]). Clear signage shall be provided for construction workers at all access points.
- b. All construction equipment shall be maintained and properly tuned in accordance with manufacturer's specifications. All equipment shall be checked by a certified visible emissions evaluator.
- c. Post a publicly visible sign with the telephone number and person to contact at the lead agency regarding dust complaints. This person, or his/her designee, shall respond and take corrective action within 48 hours. The Air District's phone number shall also be visible to ensure compliance with applicable regulations.

<u>Mitigation Measure 15</u>: The applicant shall implement erosion control measures prior to the beginning of grading or construction operations. Such activities shall not commence until the associated building permit for the project has been issued.

Mitigation Measure 16: The project shall include water runoff prevention measures for the operation and maintenance of the project for the review and approval by the Community Development Director. The project shall identify best management practices (BMPs) appropriate to the uses conducted on-site to effectively prohibit the discharge of pollutants with stormwater runoff and other water runoff produced from the project.

DETERMINATION (to be completed by the Lead Agency).

On the basis of this initial evaluation:

I find the proposed project COULD NOT have a significant effect on the environment, and a NEGATIVE DECLARATION will be prepared by the Planning Department.

I find that although the proposed project could have a significant effect on the environment, there WILL NOT be a significant effect in this case because of the mitigation measures in the discussion have been included as part of the proposed project. A MITIGATED NEGATIVE DECLARATION will be prepared.

I find that the proposed project MAY have a significant effect on the environment, and an ENVIRONMENTAL IMPACT REPORT is required.

ngling

(Signature)

Senior Planner

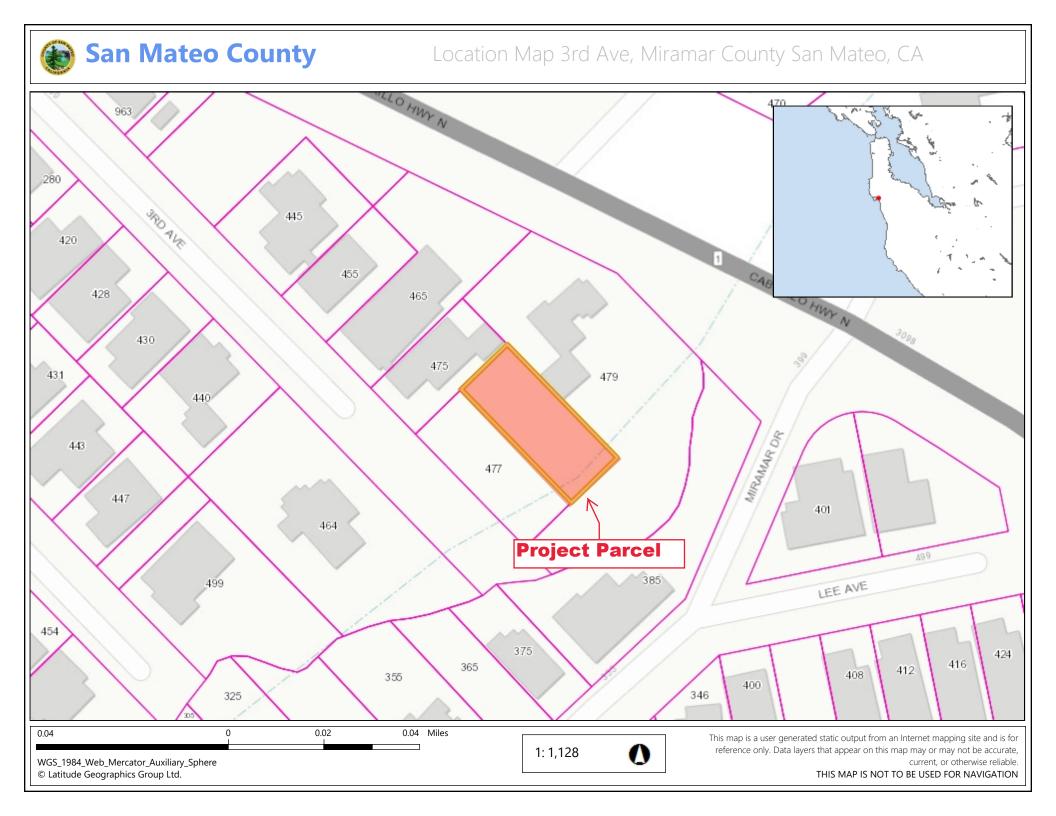
2/8/2022

Date

Х

(Title)

ACC:cmc – ACCFF0915 WCH.DOCX







<u>SITE DATA</u>:

APN: 048-042-290 ZONING: R-1/S-17/DR/CD OCCUPANCY GROUP:R-3/U TYPE OF CONSTRUCTION: V-B PRE-APP: 2020-00028 PLN: 2020-00201 BLD:

APPLICABLE CODES: SAN MATEO COUNTY

SAN MATEO COUNTY ZONING ∉ BUILDING ORDINANCES 2019 CALIFORNIA RESIDENTIAL CODE 2019 CALIFORNIA BUILDING CODE 2019 CALIFORNIA MECHANICAL CODE 2019 CALIFORNIA PLUMBING CODE 2019 CALIFORNIA ELECTRICAL CODE 2019 CALIFORNIA ENERGY CODE 2019 CALIFORNIA FIRE CODE 2019 CALIFORNIA GREEN BUILDING STANDARDS CODE

	[1			1
	EXISTING		PROPOSED		TOTAL		ALLOWED	
	AREA (SQFT)	%	AREA (SQFT)	%	AREA (SQFT)	%	AREA (SQFT)	%
LOT AREA	5150							
LOT COVERAGE	0	0.0	1614	31.3	1614	31.3	1802	35.0
FLOOR AREA			FIRST FLR 78G SECOND FLR 958 GARAGE 431 ADU 55C		FIRST FLR786SECOND FLR929GARAGE431ADU550			
	Total O	0.0	Total 2732	53	Total 2725	52.9	Total 2730	53.0

OWNER: STEPHEN ∉ RITA SEMPREVIVO 245 MEDIO AVE HALF MOON BAY, CA 94019

ARCHITECT : EDWARD C LOVE, ARCHITECT 720 MILL ST HALF MOON BAY, CA 94019

STRUCTURAL ENGINEER: BRIAN DOTSON, CE POBOX 371022 MONTARA, CA 94037

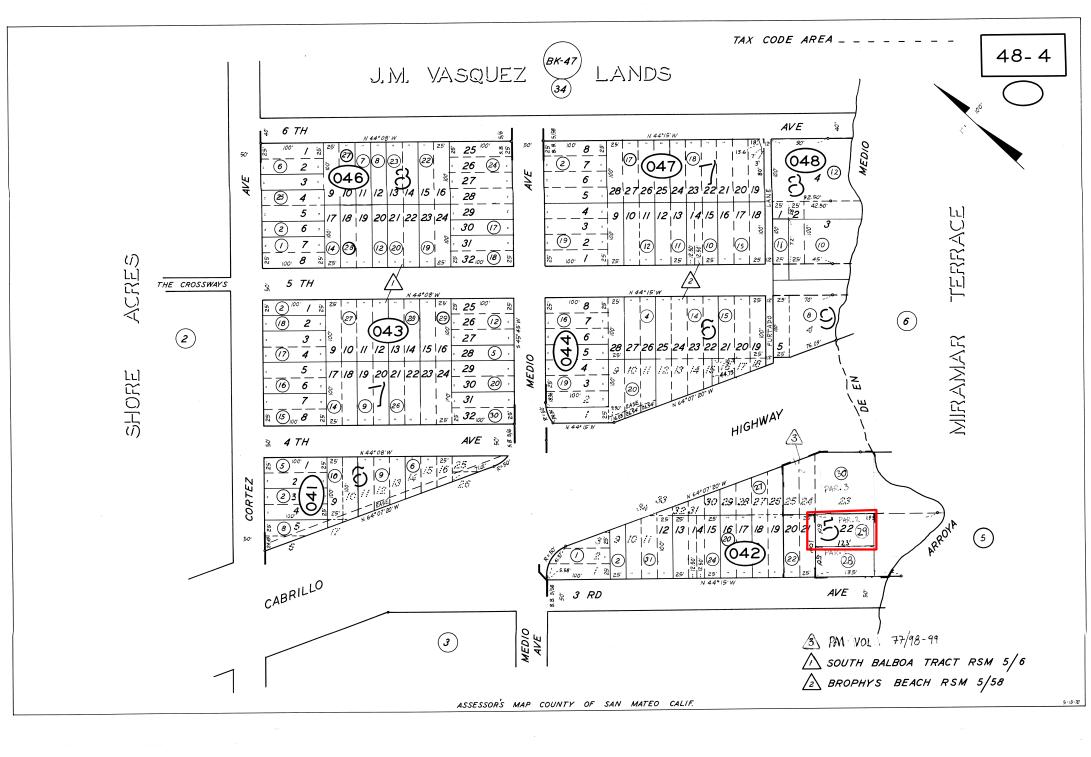
GEOTECHNICAL ENGINEER: SIGMA PRIME GEOSCIENCES, INC 332 PRINCETON AVE HALF MOON BAY, CA 94019

TITLE 24: ENERGY CALC COMPANY 45 MITCHELL BLVD, STE 16 SAN RAPHAEL, CA 94903

GENERAL CONTRACTOR: DREAMHOUSE CONSTRUCTION 758 VASQUEZ DR HALF MOON BAY, CA 94019



CONSTRUCTION OF NEW SINGLE FAMILY DWELLING W/ ATTACHED GARAGE WITH ADU OVER GARAGE





S	Sheet List - DD				
Sheet Number	Sheet Name				
A0.01	Cover Sheet				
A0.02	Additional Notes				
SU.I	Survey				
A0.03	Site Plan				
C. I	Grading & Drainage				
C.2	Erosion Control Plan				
C.3	Best Management Practices				
A1.01	Fırst Floor Plan				
A1.02	Second Floor Plan				
A1.03	ADU Floor Plan				
A1.04	Roof Plan				
A1.05	Floor Area Ratio				
A2.01	Elevation - North & West				
A2.02	Elevation - South & East				
A3.01	Section Views				
A5.01	Details - Products				
LI.OI	Landscape Plans				



HERS INSPECTION ITEMS

Smoke Detectors

<u>Windows</u>

Address Markers

<u>Roofing</u>

Fire Access Roads

Fire Hydrant

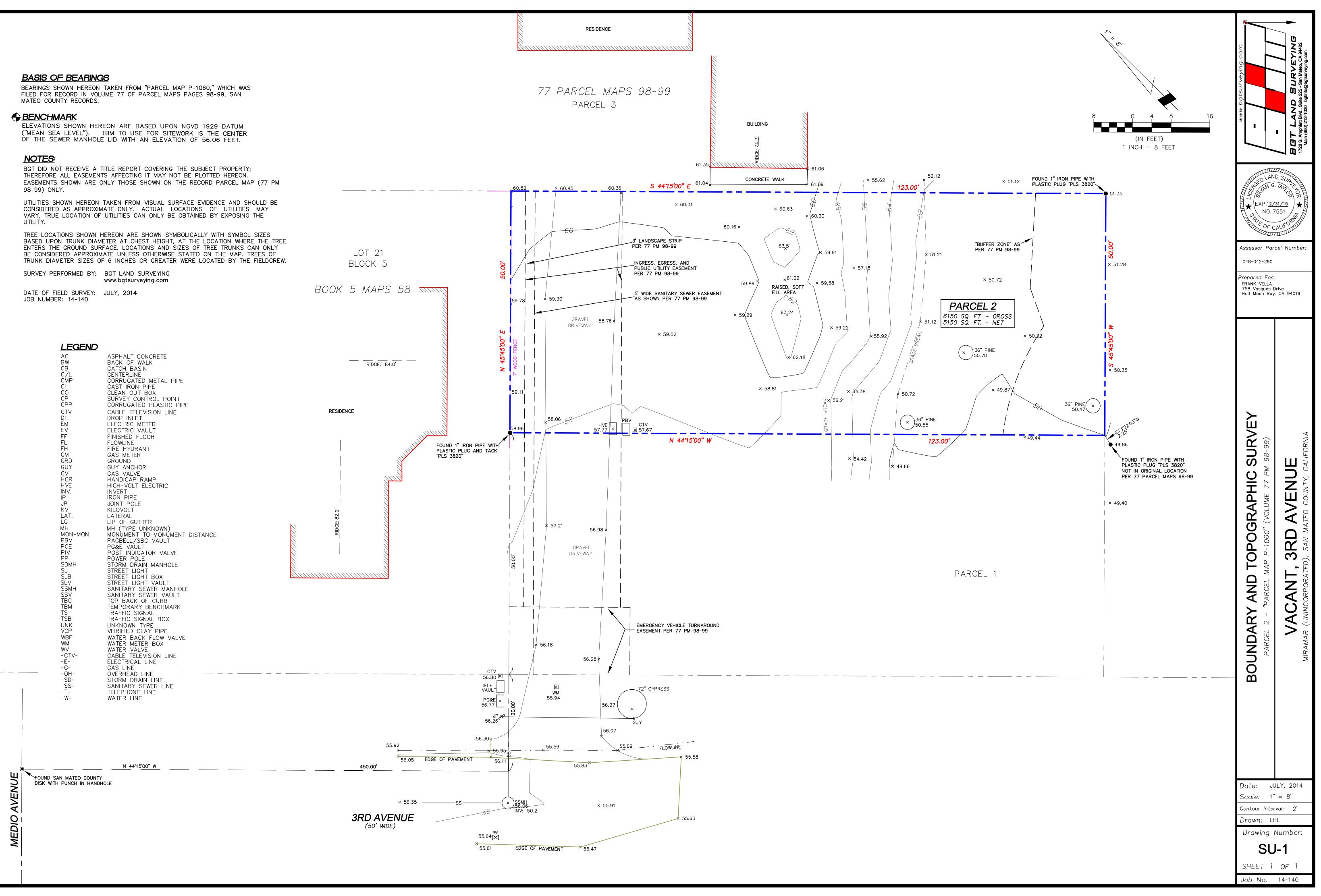
Automatic Fire Sprinkler System (Fire Sprinkler plans will require a separate permit)

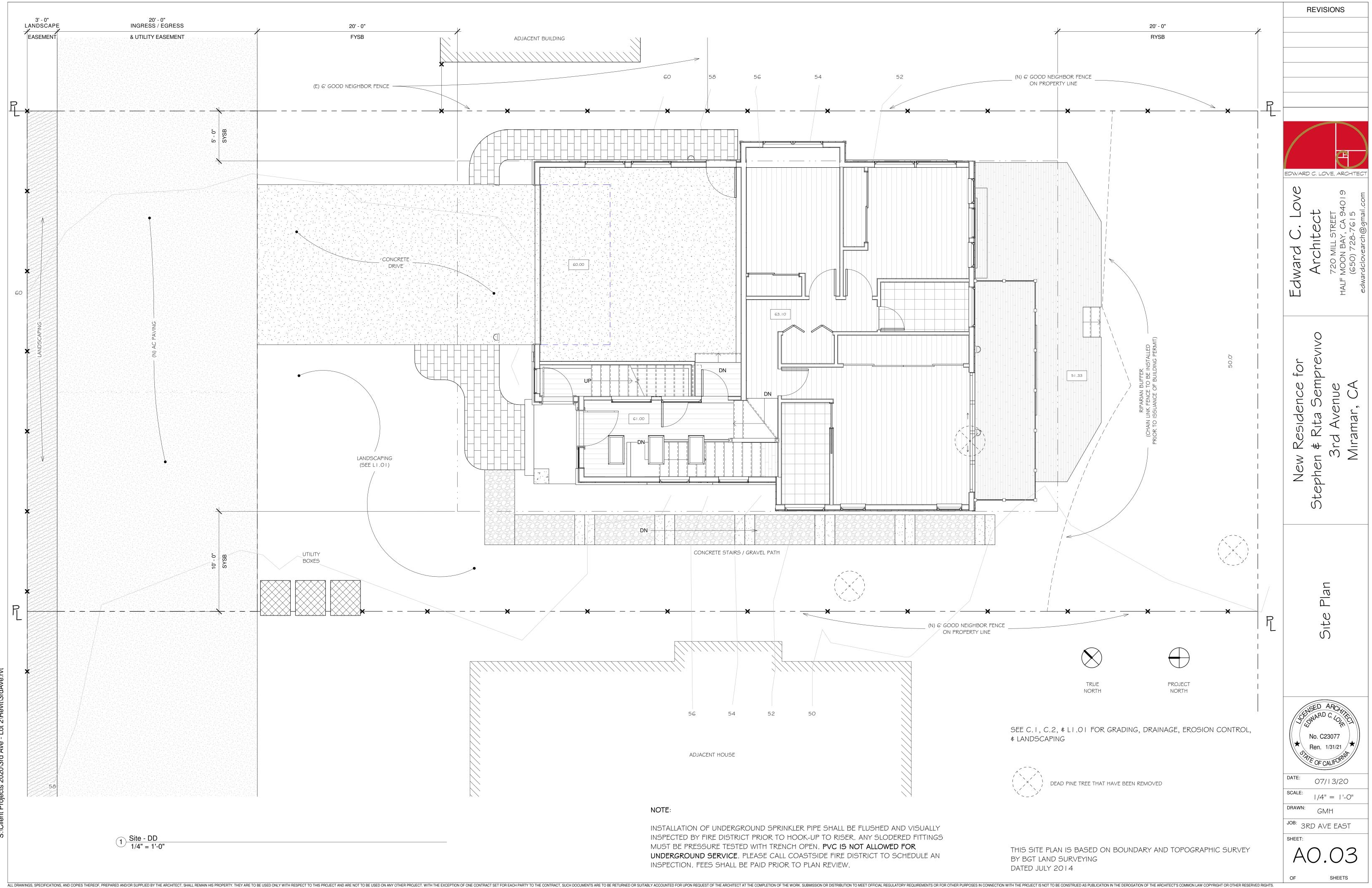
Solar Photovoltaic Systems

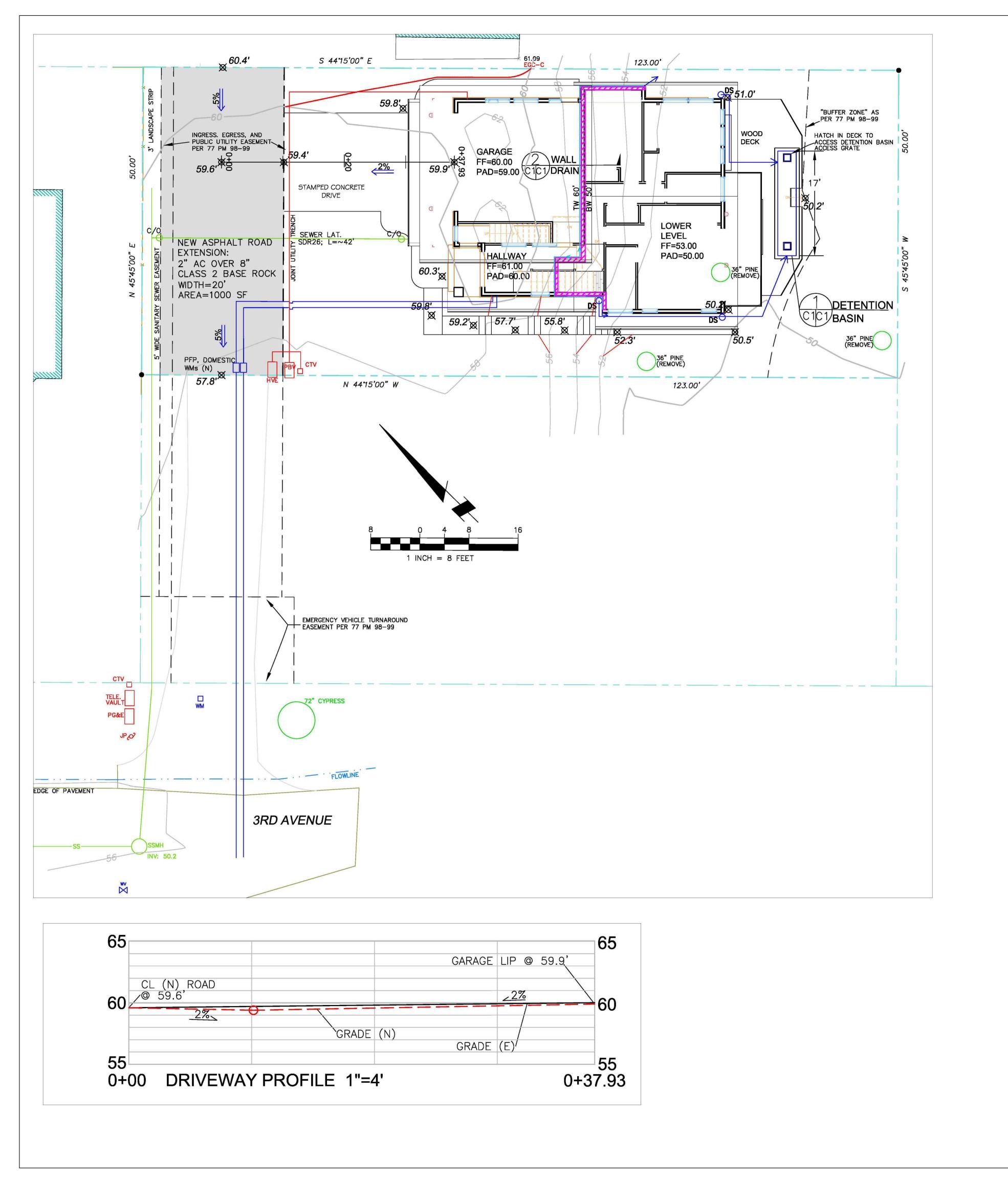
IERAL NOTES BEFORE SUBMITTING A PROPOSAL FOR THIS WORK, THE BIDDER SHALL VISIT THE SITE AND LEARN THE	16. CONSTRUCTION WASTE MANAGEMENT PLAN SHALL BE SUBMITTED PER CALGREEN 4.408.2 (OR	Smoke Detectors	
STING CONDITIONS. HE SHALL EXAMINE THE PLANS AND SPECIFICATIONS AND BASE HIS BID ON THEM. RING CONSTRUCTION, NO CHANGES FROM PLANS AND SPECIFICATIONS SHALL BE MADE WITHOUT WRITTEN ISENT OF THE ARCHITECT AND OWNER. STRUCTURAL CHANGES MUST BE APPROVED BY THE ARCHITECT	IN ACCORDANCE WITH LOCAL ORDINANCE). MINIMUM OF 65% OF CONSTRUCTION WASTE SHALL BE DIVERTED FOR RECYCLING OR SALVAGE PER CALGREEN 4.408.1	As per the California Building Code, State Fire Marshal regulations, and Coastside Fire District Ordinance 2019-03, the applicant is required to install State Fire Marshal approved and listed smoke detectors which are hard wired, interconnected, and have battery backup. These detectors are required to be placed in each new and	
STRUCTURAL ENGINEER.	17. OPERATIONS & MAINTENANCE MANUALS SHALL BE PROVIDED TO BUILDING OWNER ADDRESSING ITEMS 1 - 10 IN CALGREEN 4.410.1	reconditioned sleeping room and at a point centrally located in the corridor or area giving access to each separate sleeping area. In existing sleeping rooms, areas may have battery powered smoke alarms. A minimum of one detector shall be placed on each floor. Smoke detectors shall be tested and approved prior to the building final.	
THE GENERAL CONTRACTOR (G.C.) SHALL OBTAIN AND PAY FOR ALL PERMITS (EXCEPT THOSE PAID FOR BY OWNER) AND LICENSES AND SHALL GIVE ALL NOTICES. THE G.C. IS REQUIRED TO COMPLY WITH ALL RENT CODES, ORDINANCES, & REGULATIONS RELATED TO THIS PROJECT. ANY CONFLICT BETWEEN WINGS, SPECIFICATIONS AND ORDINANCES SHALL BE IMMEDIATELY REFERRED TO THE ARCHITECT IN	18. DUCT SYSTEMS SHALL BE SIZED, DESIGNED, AND EQUIPED PER CALGREEN 4.507.2. HVAC SYSYTEM INSTALLERS MUST BE TRAINED AND CERTIFIED AND SPECIAL INSPECTORS EMPLOYED BY THE ENFORCING AGENCY MUST BE QUALIFIED.	Date of installation must be added to exterior of the smoke alarm and will be checked at final. Smoke alarm/detector are to be hard wired, interconnected, or with battery back up. Smoke alarms to be installed per manufacturers instruction and NFPA 72.	
TING. THE G.C. FOR THIS WORK SHALL BE CURRENTLY LICENSED BY THE STATE OF CALIFORNIA. THE LOYEES AND SUBCONTRACTORS USED BY THE G.C. TO CONSTRUCT AND FINISH THE WORK SHOWN ON THE NS MUST ALL BE SKILLED WORKMEN UNDER THE DIRECTIONS OF A COMPETENT FOREMAN. THE G.C. SHALL TINUOUSLY MAINTAIN ADEQUATE PROTECTION OF ALL WORK FROM DAMAGE AND SHALL PROTECT THE	19. BATHROOM EXHAUST FANS SHALL COMPLY WITH CALGREEN 4.506.1. EACH BATHROOM SHALL BE MECHANICALLY VENTILATED WITH AN ENERGY STAR EXHAUST FAN AND MUST BE CONTROLLED BY A HUMIDITY SENSOR.	<u>Windows</u>	
ER'S PROPERTY AND ADJACENT PROPERTY FROM INJURY, DAMAGE, OR LOSS ARISING FROM THIS TRACT. SALES TAX SHALL BE PAID BY THE G.C. AND INCLUDED IN THE BID.	20. PROTECT ANNULAR SPACES AROUND PIPES, ELECTRICAL CABLES, CONDUITS OR OTHER OPENINGS AT EXTERIOR WALLS AGAINST THE PASSAGE OF RODENTS (CALGREEN 4.406.1)	Escape or rescue windows shall have a minimum net clear openable area of 5.7 square ft (sqft), 5.0 sqft allowed at grade. The minimum net clear openable height dimension shall be 24 inches. The net clear openable width	EDWARD
THE G.C. SHALL, AT ALL TIMES, KEEP THE PREMISES AND STREETS FREE OF WASTE AND RUBBISH CAUSED HE WORK, AND AT COMPLETION, SHALL REMOVE ALL RUBBISH, SURPLUS MATERIALS AND EQUIPMENT AND /E THE WORK 'BROOM CLEAN'. THE G.C. SHALL VERIFY THE LOCATION OF ALL EXISTING UNDERGROUND	21. COVER DUCT OPENINGS AND OTHER RELATED AIR DISTRIBUTION COMPONENT OPENINGS DURING CONSTRUCTION (CALGREEN 4.504.1)	dimension shall be 20 inches. Finished sill height shall not be more than 44 inches above the finished floor (CFC 1030).	OV6
TIES PRIOR TO EXCAVATION AND SHALL MAINTAIN, KEEP IN SERVICE, AND PROTECT AGAINST DAMAGE, ALL TING UTILITIES AND CITY SERVICES DURING CONSTRUCTION. ANY EXISTING UTILITIES TO BE ABANDONED L BE PROPERLY DISCONNECTED, PLUGGED, OR CAPPED AS REQUIRED BY CODE AND/OR SOUND	22. ADHESIVES, SEALANTS, AND CAULKS SHALL BE COMPLIANT WITH VOC AND OTHER TOXIC COMPOUND LIMITS (CALGREEN 4.504.2.1)	Address Markers	
STRUCTION PRACTICES. G.C. TO PROVIDE AN OPERATION AND MAINTENANCE MANUAL WILL BE PROVIDED TO UPANT OR OWNER PER SECTION 4.410.1.	23. PAINTS, STAINS, AND OTHER COATINGS SHALL BE COMPLIANT WITH VOC LIMITS (CALGREEN 4.504.2.2)	New residential buildings shall have internally illuminated address numbers contrasting with the background so as to be seen from the public way fronting the building. The letters/numerals for permanent address signs shall be 4 inches in height with a minimum of 1/2 inch stroke. Residential address numbers shall be at least six feet above	0 + 0 9 - 9
THE OWNER MAY ORDER EXTRA WORK OR MAKE CHANGES BY ALTERING, ADDING TO, OR DEDUCTING M THE WORK. THE CONTRACT SUM SHALL BE ADJUSTED ACCORDINGLY AND ADEQUATE RECORDS SHALL BE I BY THE G.C. TO SUBSTANTIATE ANY ADDITIONAL CHARGES. ALL SUCH WORK SHALL BE EXECUTED UNDER CONDITIONS OF THE ORIGINAL CONTRACT DOCUMENTS.	4.304.2.2) 24. AEROSOL PAINTS AND COATINGS SHALL BE COMPLIANT WITH PRODUCT WEIGHTED MIR LIMITS FOR ROC AND TOXIC COMPOUNDS (CALGREEN 4.504.2.3). VERIFICATION OF COMPLIANCE SHALL BE PROVIDED.	the finished surface of the driveway. Where buildings are located remotely to the public roadway, an additional signage at the driveway/roadway entrance leading to the building and/or on each individual building shall be required by the Coastside Fire District. This remote signage shall consist of a 6 inch by 18 inch green reflective metal sign with 3 inch reflective numbers/letters similar to Hy-Ko 911 or equivalent. (TEMPORARY ADDRESS	dwar
THE OWNER SHALL NOT BE LIABLE OR RESPONSIBLE FOR ANY ACCIDENT, LOSS, INJURY, OR DAMAGES PENING OR ACCRUING DURING THE TERM OF THE PERFORMANCE OF THE WORK AND IN CONNECTION	25. CARPET AND CARPET SYSTEMS SHALL BE COMPLIANT WITH VOC LIMITS (CALGREEN 4.504.3)	NUMBERS SHALL BE POSTED PRIOR TO COMBUSTIBLES BEING PLACED ON SITE).	
REWITH, TO PERSONS AND/OR PROPERTY. THE G.C. SHALL HAVE IN FULL FORCE AND EFFECT DURING THE OF THIS CONTRACT, FULL COVERAGE LIABILITY AND WORKMEN'S COMPENSATION INSURANCE, WHICH L COMPLY WITH CALIFORNIA LAWS AND WILL NOT BE CANCELED OR CHANGED DURING THE TERM OF THIS	26. MINIMUM OF 80" FLOOR AREA RECEIVING RESILIENT FLOORING SHALL COMPLY WITH CALGREEN 4.504.4	Roofing As per Coastside Fire District Ordinance 2019-03, the roof covering of every new building or structure, and	
TRACT WITHOUT NOTICE BEING GIVEN TO THE OWNER, AND SHALL REQUIRE ALL INTERMEDIATE AND CONTRACTORS TO TAKE OUT AND MAINTAIN SIMILAR POLICIES OF INSURANCE. ALL SUCH POLICIES SHALL /ITH INSURANCE COMPANIES ACCEPTABLE TO THE OWNER. UNLESS EXPRESSLY STATED OTHERWISE, THE	27. PARTICLEBOARD, MEDIUM DENSITY FIBERBOARD (MDF), AND HARDWOOD PLYWOOD USED IN INTERIOR FINISH SYSTEMS SHALL COMPLY WITH LOW FORMALDEHYDE EMISSION STANDARDS (CALGREEN 4.504.5)	materials applied as part of a roof covering assembly, shall have a minimum fire rating of Class "B" or higher as defined in the current addition of the California Building Code.	<u> </u>
ER WILL TAKE OUT AND CARRY A COMPREHENSIVE INSURANCE POLICY INCLUDING FIRE, EXTENDED ERAGE, VANDALISM AND MALICIOUS MISCHIEF PROTECTING BOTH HIS INTEREST AND THAT OF THE G.C.	28. INSTALL CAPILLARY BREAK AND VAPOR RETARDER AT SLAB ON GRADE FOUNDATIONS (CALLGREEN 4.505.2)	<u>Vegetation Management (LRA)</u> The Coastside Fire District Ordinance 2019-03, the 2019 California Fire Code 304.1.2:	fo
IN ADDITION TO GUARANTEES CALLED FOR ELSEWHERE IN THESE SPECIFICATIONS, THE G.C. SHALL RANTEE ALL WORK FOR A PERIOD OF ONE (1) YEAR AFTER NOTICE OF COMPLETION IS FILED, AGAINST CTIVE MATERIALS OR FAULTY WORKMANSHIP, THAT IS DISCOVERED AND REPORTED WITHIN THAT PERIOD.	29. CHECK MOISTURE CONTENT OF BUILDING MATERIALS USED IN WALL AND FLOOR FRAMING BEFORE ENCLOSURE (CALGREEN 4.505.3)	A fuel break of defensible space shall is required around the perimeter of all structures to a distance of not less than 30 feet and may be required to a distance of 100 feet or to the property line. this is neither a requirement nor	ence ence
IN GENERAL THE DRAWINGS WILL INDICATE DIMENSIONS, POSITION, TYPE OF CONSTRUCTION, CIFICATIONS, QUALITIES AND METHODS. ANY WORK INDICATED ON THE DRAWINGS, AND NOT MENTIONED IN SPECIFICATIONS, OR VICE VERSA, SHALL BE FURNISHED AS THOUGH FULLY SET FORTH IN BOTH. WORK NOT FICULARLY DETAILED, MARKED, OR SPECIFIED SHALL BE THE SAME AS SIMILAR PARTS THAT ARE DETAILED,		an authorization for the removal of living trees. Trees located within the defensible space shall be pruned to remove dead and dying portions, and limbed up 6 feet above the ground. New trees planted in the defensible space shall be located no closer than 10 feet to adjacent trees when fully grown or at maturity.	Resid
KED OR SPECIFIED. THE LARGER THE SCALE OF THE DRAWING, THE MORE PRECEDENT, I.E.: 3 INCHES PER T SCALE GOVERNS 1/4 INCH PER FOOT SCALE. WRITTEN DIMENSIONS ON THESE DRAWINGS SHALL HAVE CEDENCE OVER SCALED DIMENSIONS. WRITTEN DIMENSIONS ARE APPROXIMATE AND MUST BE VERIFIED BY THE G.C. SHALL VERIFY, AND BE RESPONSIBLE FOR ALL EXISTING CONDITIONS AND DIMENSIONS PRIOR TO, DURING. ALL PHASES OF WORK.		Remove that portion of any existing trees, which extends within 10 feet of the outlet of a chimney or stovepipe or is within 5 feet of any structure. Maintain any tree adjacent to or overhanging a building free of dead or dying wood.	New
IF ANY SUBCONTRACTOR FINDS ANY LACK OF INFORMATION, DISCREPANCY, AND/OR OMISSIONS IN THESE WINGS, OR IF THE SUBCONTRACTOR IS UNCLEAR AS TO THE DRAWINGS' MEANING AND/OR INTENT, THE		Fire Access Roads	
CONTRACTOR SHALL CONTACT THE G.C., WHO SHALL THEN CONTACT THE ARCHITECT AT ONCE FOR RPRETATION AND/OR CLARIFICATION BEFORE PROCEEDING WITH THAT PORTION OF THE WORK.		The applicant must have a maintained asphalt surface road for ingress and egress of fire apparatus. The city of Half Moon Bay Department of Public Works, San Mateo County Department of Public Works, the Coastside Fire District Ordinance 2019-03, and the California Fire Code shall set road standards. As per the 2019 CFC, Dead-	
THE G.C. SHALL PROVIDE ADEQUATE CONCEALED BLOCKING AND ANCHORING FOR ALL CEILING- AND WALL- NTED EQUIPMENT, HARDWARE, FIXTURES, AND ACCESSORIES.		end roads exceeding 150 feet shall be provided with a turnaround in accordance with Coastside Fire District specifications. As per the 2019 CFC, Section Appendix D, road width shall not be less than 20 feet. Fire access roads shall be installed and made serviceable prior to combustibles being placed of the project site and	
ALL PRODUCTS LISTED IN THESE DRAWINGS BY ICBO/NER NUMBER SHALL BE INSTALLED PER THE REPORT MANUFACTURER'S WRITTEN INSTRUCTIONS. PRODUCT SUBSTITUTION FOR PRODUCTS LISTED SHALL ALSO AN ICBO/NER-APPROVED WRITTEN EVALUATION REPORT AND BE APPROVED AND LISTED BY OTHER ONALLY-RECOGNIZED TESTING AGENCIES.		maintained during construction. Approved signs and painted curbs or lines shall be provided and maintained to identify fire access roads and state the prohibition of their obstruction. If the road width does not allow parking on the street (20 foot road) and on-street parking is desired, an additional improved area shall be developed for that use.	
EXTERIOR OPENABLE WINDOWS AND DOORS SHALL BE WEATHERSTRIPPED. ALL OPEN JOINTS, ETRATIONS, AND OTHER OPENINGS IN THE BUILDING ENVELOPE SHALL BE SEALED, CAULKED, GASKETED,		Fire Hydrant	
OR WEATHERSTRIPPED TO LIMIT, OR ELIMINATE, AIR LEAKAGE.		As per 2019 CFC, Appendix B and C, a fire district approved fire hydrant (Clow 960) must be located within 500 feet of the proposed single-family dwelling unit measured by way of drivable access. As per 2019 CFC, Appendix	
SEE ATTACHED TITLE 24 FORMS AND/OR CALCULATION FOR PROJECT ENERGY EFFICIENCY		B the hydrant must produce a minimum fire flow of 500 gallons per minute at 20 pounds per square inch residual pressure for 2 hours. Contact the local water purveyor for water flow details.	
JIREMENTS. A CAPILLARY BREAK SHALL BE INSTALLED IF A SLAB ON GRADE FOUNDATION SYSTEM IS USED. THE USE OF		Automatic Fire Sprinkler System (Fire Sprinkler plans will require a separate permit)	
THICK BAS OF 1/2" OR LARGER CLEAN AGGREGATE UNDER A 6 MIL VAPOR RETARDER WITH JOINT LAPPED LESS THAN 6" WILL BE PROVIDED PER SECTION 4.505.2 AND R506.2.3.	HERS INSPECTION ITEMS	As per San Mateo County Building Standards and Coastside Fire District Ordinance 2019-03, the applicant is required to install an automatic fire sprinkler system throughout the proposed or improved dwelling and garage. All	
UPON REQUEST, VERIFICATION OF COMPLIANCE WITH THE RELEVANT CODES MAY INCLUDE STRUCTION DOCUMENTS, PLANS, SPECIFICATIONS, BUILDER OR INSTALLER CERTIFICATION, INSPECTION ORTS, OR OTHER METHODS ACCEPTABLE TO THE BUILDING OFFICIAL WHICH SHOW SUBSTANTIAL FORMANCE.	The following is a summary of the features that must be field-verified by a certified HERS Rater as a condition for meeting the modeled energy performance for this computer analysis. Additional detail is provided in the building components tables below.	attic access locations will be provided with a pilot head on metal upright. Sprinkler coverage shall be provided throughout the residence to include all bathrooms, garages, and any area used for storage. The only exception is small linen closets less than 24 square feet with full depth shelving. The plans for this system must be submitted to the San Mateo County Planning and Building Division or the City of HMB. A building permit will not be issued	J.CENS
	Building-level Verifications: • High quality insulation installation (QII)	until plans are received, reviewed, and approved. Upon submission of plans, the County or City will forward a complete set to the Coastside Fire District for review.	
	IAQ mechanical ventilation Cooling System Verifications:	Installation of underground sprinkler pipe shall be flushed and visually inspected by Fire District prior to hook-up to riser. Any soldered fittings must be pressure tested with trench open. Please call Coastside Fire District to schedule an inspection. Fees shall be paid prior to plan review.	STATE
	None HVAC Distribution System Verifications:	An exterior bell and interior horn/strobe are required to be wired into the required flow switch on your fire sprinkler system. The bell, horn/strobe, and flow switch, along with the garage door opener, are to be wired into a separate	DATE: SCALE:
	Duct Sealing Domestic Hot Water System Verifications:	circuit breaker at the main electrical panel and labeled.	DRAWN:
	• None	Solar Photovoltaic Systems These systems shall meet the requirements of the 2019 CFC Section 605.11.	JOB: 3RD
		THESE SYSTEMS SHAIL MEET THE REQUIREMENTS OF THE ZUTY GEG SECTION 603.11.	SHEET:

LOT 21

DATE OF FIELD SURVEY: JOB NUMBER: 14-140	JULY, 2014	<i>B00</i>
COB NOMBER 11 110		







TAMPED SOILS.

LEGEND

- EXISTING CONTOURS
- /// PRPOSED CONTOURS
- 57.9' PROPOSED SPOT ELEVATION
- DS DOWNSPOUT DIRECTION OF SURFACE DRAINAGE
- 4" MIN. SOLID PLASTIC DRAIN PIPE, SDR 35 @ 2% MINIMUM SLOPE.
- 4" PERFORATED PLASTIC DRAIN PIPE
- PROPOSED RETAINING WALL

GENERAL NOTES

1. PLANS PREPARED AT THE REQUEST OF: **RITA SEMPREVIVO, OWNER** 2. SURVEY AND TOPOGRAPHY BY BGT LAND SURVEYING, JULY, 2014 3. ELEVATION DATUM NGVD 1929. 4. THIS IS NOT A BOUNDARY SURVEY.

GRADING NOTES CUT VOLUME: 120 CY FILL VOLUME: 0 CY

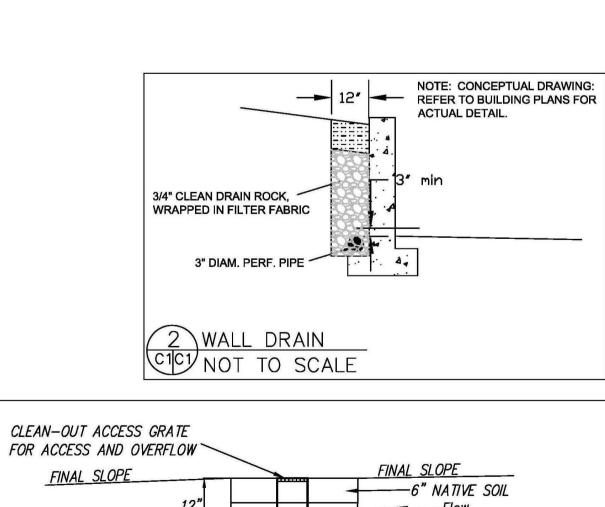
1. ABOVE VOLUMES ARE APPROXIMATE.

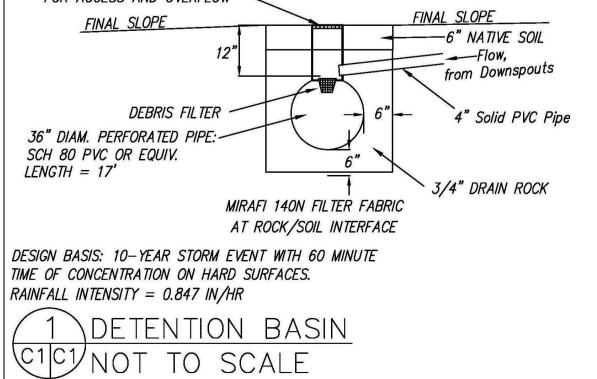
2. MAXIMUM GRADIENT OF ANY MODIFIED SLOPES SHALL BE 2:1 (H:V). 3. ALL GRADING SHALL CONFORM TO LOCAL CODES AND ORDINANCES. 4. ALL TRENCHES IN PROPOSED LANDSCAPE AREAS SHALL BE BACKFILLED WITH COMPACTED APPROVED GRANULAR MATERIAL TO WITHIN ONE FOOT OF FINISHED GRADE, AND THEN FILLED WITH HAND

DRAINAGE NOTES

1. DRAINAGE INTENT: IT IS THE INTENT OF THE DRAINAGE SYSTEM TO CONVEY ROOF RUNOFF TO A SAFE LOCATION, AND TO MINIMIZE EXCESSIVE MOISTURE AROUND FOUNDATIONS.

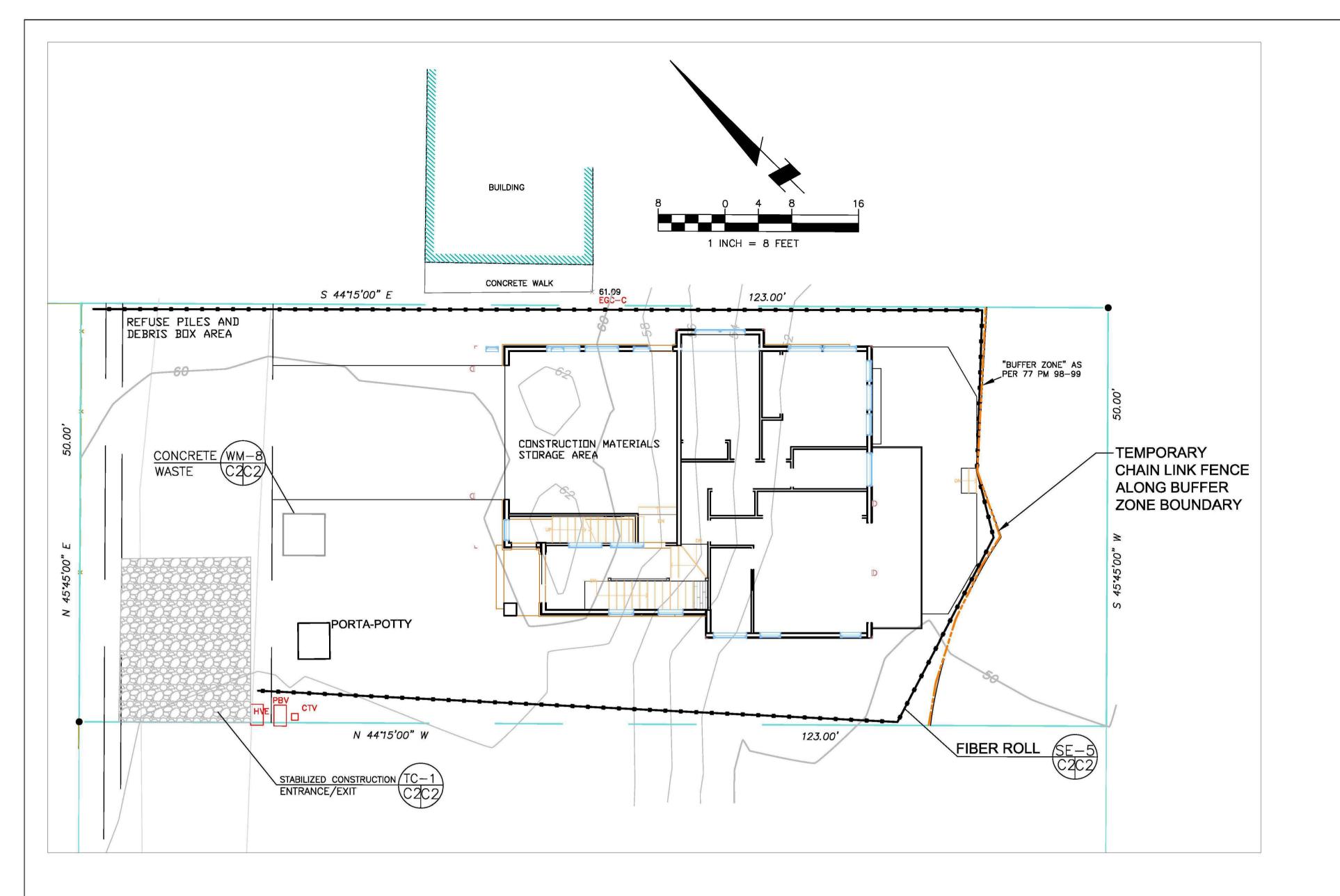
- 2. ALL ROOF DRAIN LINES SHALL LEAD TO DETENTION BASIN, AS SHOWN. 3. ALL SOLID DRAINAGE PIPES SHALL BE MINIMUM 4" DIAMETER SOLID PIPE, SLOPED AT 2% MINIMUM.
- 4. IT IS THE RESPONSIBILITY OF THE OWNER TO MAINTAIN THE DRAINAGE SYSTEM. THE DETENTION BASINS SHALL BE CHECKED EVERY FALL AND CLEARED OF DEBRIS.





SECTION AND DETAIL CONVENTION REFERENCE SHEET No. ON WHICH SECTION OR DETAIL IS SHOWN REFERENCE SHEET No. FROM WHICH SECTION OR DETAIL IS TAKEN No. 62264 9-30-21 EXPIRES SIGMA PRIME GEOSCIENC 332 PRINCETON AVENUE HALF MOON BAY, CA 9401((650) 728-3590 FAX 728-3593 ß AZG AZG DATE: a DRA DRA REV. AND DRAINAGE PLAN SEMPREVIVO PROPERT 3RD AVENUE, MIRAMAF APN 048-042-290 GRADING SHEET \cup —

SECTION OR DETAIL -IDENTIFICATION



GENERAL	EROSION	AND	SEI
	FIBER ROLE INSTALL AT AFIX AS SHI	LOCATI	

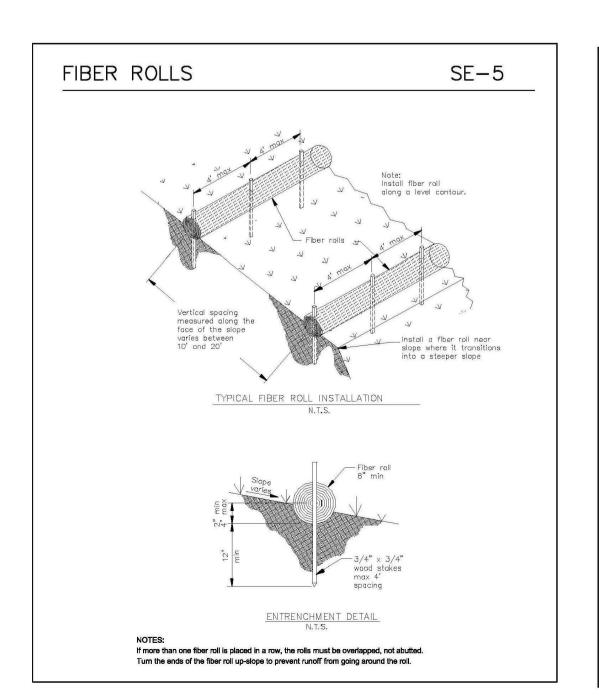
• There will be no stockpiling of soil. All excavated soil will be hauled off-site as it is excavated.

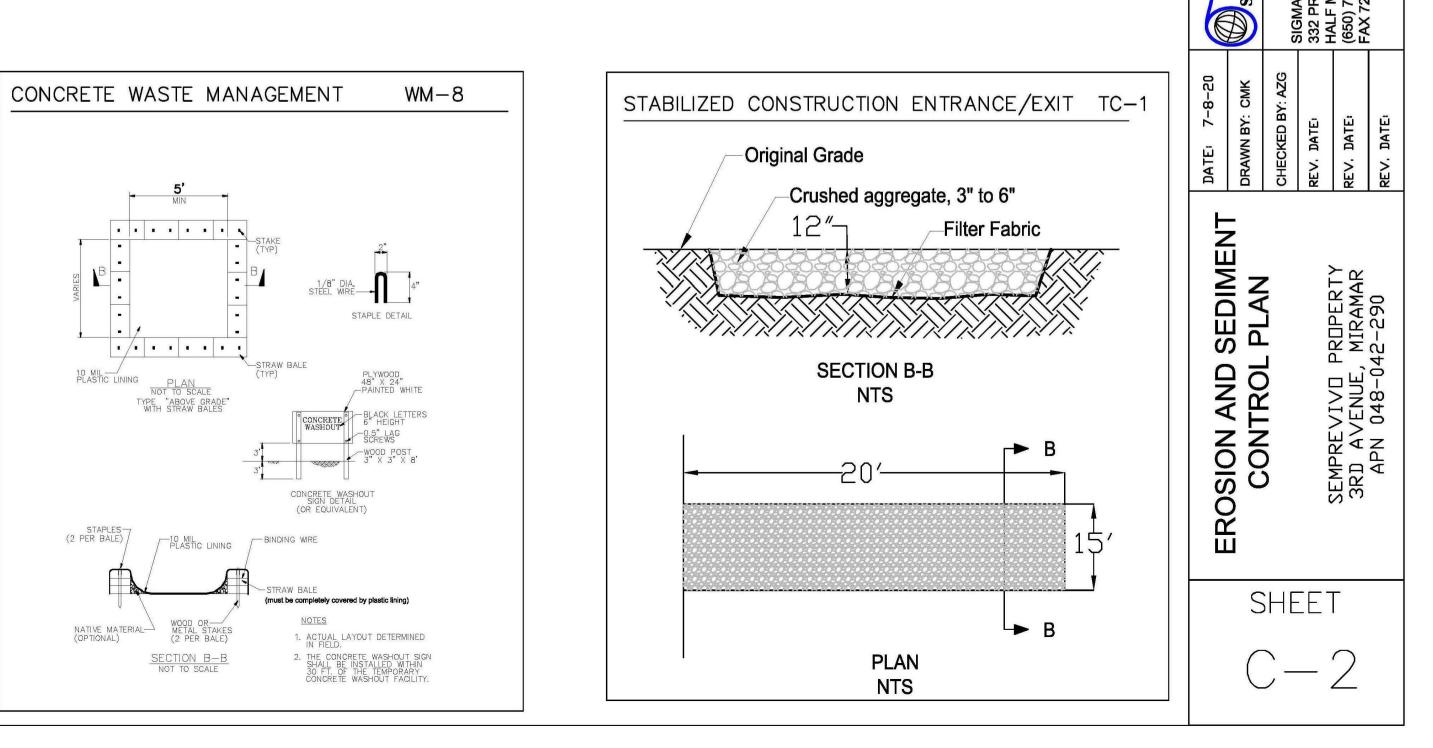
- · Perform clearing and earth-moving activities only during dry weather. Measures to activities and construction.
- Erosion control materials to be on-site during off-season.
- October 1 and April 30.
- Store, handle, and dispose of construction materials and wastes properly, so as to prevent their contact with stormwater.
- · Control and prevent the discharge of all potential pollutants, including pavement and non-stormwater discharges to storm drains and watercourses.
- · Avoid cleaning, fueling, or maintaining vehicles on-site, except in a designated area where wash water is contained and treated.
- · Limit construction access routes to stabilized, designated access points
- using dry sweeping methods.
- Protection Maintenance Standards and construction Best Management Practices.
- Placement of erosion materials is required on weekends and during rain events.
- enlarged or "run over."
- Dust control is required year-round.
- · Erosion control materials shall be stored on-site

EROSION CONTROL POINT OF CONTACT

THIS PERSON WILL BE RESPONSIBLE FOR EROSION CONTROL AT THE SITE AND WILL BE THE COUNTY'S MAIN POINT OF CONTACT IF CORRECTIONS ARE REQUIRED.

NAME:	FRANK VELL	Α	_
TITLE/QUAI	LIFICATION:	BUILDER	_
PHONE:	650-50	4-0733	
PHONE:			
E-MAIL:	frankvel	la@sbcglobal.net	_





No. 62264

9-30-19 EXPIRES

DIMENT CONTROL NOTES

SHOWN. TAIL SE-5

ensure adequate erosion and sediment control shall be installed prior to earth-moving

· Measures to ensure adequate erosion and sediment control are required year-round. Stabilize all denuded areas and maintain erosion control measures continuously between

cutting wastes, paints, concrete, petroleum products, chemicals, wash water or sediments,

· Limit and time applications of pesticides and fertilizers to prevent polluted runoff.

· Avoid tracking dirt or other materials off-site; clean off-site paved areas and sidewalks


· Train and provide instruction to all employees and subcontractors regarding the Watershed • The areas delineated on the plans for parking, grubbing, storage etc., shall not be

• The tree protection shall be in place before any grading, excavating or grubbing is started.



Water Pollution **Prevention Program** Clean Water. Healthy Community

Materials & Waste Management



Non-Hazardous Materials

Berm and cover stockpiles of sand, dirt or other construction material with tarps when rain is forecast or if not actively being used within 14 days. Use (but don't overuse) reclaimed water for dust control.

Hazardous Materials

- Label all hazardous materials and hazardous wastes (such as
- pesticides, paints, thinners, solvents, fuel, oil, and antifreeze) in accordance with city, county, state and federal regulations.
- □ Store hazardous materials and wastes in water tight containers, store in appropriate secondary containment, and cover them at the end of every work day or during wet weather or when rain is forecast.
- □ Follow manufacturer's application instructions for hazardous materials and be careful not to use more than necessary. Do not
- apply chemicals outdoors when rain is forecast within 24 hours. Arrange for appropriate disposal of all hazardous wastes.

Waste Management

- Cover waste disposal containers securely with tarps at the end of every work day and during wet weather.
- Check waste disposal containers frequently for leaks and to make sure they are not overfilled. Never hose down a dumpster on the construction site.
- Clean or replace portable toilets, and inspect them frequently for leaks and spills.
- Dispose of all wastes and debris properly. Recycle materials and wastes that can be recycled (such as asphalt, concrete, aggregate base materials, wood, gyp board, pipe, etc.)
- Dispose of liquid residues from paints, thinners, solvents, glues, and cleaning fluids as hazardous waste.

Construction Entrances and Perimeter

- Establish and maintain effective perimeter controls and stabilize all construction entrances and exits to sufficiently control erosion and
- sediment discharges from site and tracking off site. Sweep or vacuum any street tracking immediately and secure sediment source to prevent further tracking. Never hose down streets to clean up tracking.

Construction projects are required to implement the stormwater best management practices (BMP) on this page, as they apply to your project, all year long.

Equipment Management & **Spill Control**



Maintenance and Parking

- Designate an area, fitted with appropriate BMPs, for vehicle and equipment parking and storage. Perform major maintenance, repair jobs, and vehicle
- and equipment washing off site. □ If refueling or vehicle maintenance must be done onsite, work in a bermed area away from storm drains
- and over a drip pan or drop cloths big enough to collect fluids. Recycle or dispose of fluids as hazardous waste. If vehicle or equipment cleaning must be done onsite, clean with water only in a bermed area that will not
- allow rinse water to run into gutters, streets, storm drains, or surface waters. Do not clean vehicle or equipment onsite using soaps,
- solvents, degreasers, or steam cleaning equipment.

Spill Prevention and Control □ Keep spill cleanup materials (e.g., rags, absorbents and

- cat litter) available at the construction site at all times. □ Inspect vehicles and equipment frequently for and repair leaks promptly. Use drip pans to catch leaks
- until repairs are made. Clean up spills or leaks immediately and dispose of cleanup materials properly.
- Do not hose down surfaces where fluids have spilled. Use dry cleanup methods (absorbent materials, cat
- litter, and/or rags). Sweep up spilled dry materials immediately. Do not
- try to wash them away with water, or bury them. □ Clean up spills on dirt areas by digging up and
- properly disposing of contaminated soil. Report significant spills immediately. You are required by law to report all significant releases of hazardous materials, including oil. To report a spill: 1) Dial 911 or your local emergency response number, 2) Call the Governor's Office of Emergency Services Warning Center, (800) 852-7550 (24 hours).

Earthmoving



- □ Schedule grading and excavation work during dry weather. □ Stabilize all denuded areas, install and
- maintain temporary erosion controls (such as erosion control fabric or bonded fiber matrix) until vegetation is established. □ Remove existing vegetation only when absolutely necessary, and seed or plant vegetation for erosion control on slopes
- or where construction is not immediately planned. □ Prevent sediment from migrating offsite and protect storm drain inlets, gutters,
- ditches, and drainage courses by installing and maintaining appropriate BMPs, such as fiber rolls, silt fences, sediment basins, gravel bags, berms, etc.
- Keep excavated soil on site and transfer it to dump trucks on site, not in the streets.
- **Contaminated Soils** □ If any of the following conditions are
- observed, test for contamination and contact the Regional Water Quality Control Board: - Unusual soil conditions, discoloration,
- or odor. - Abandoned underground tanks.
- Abandoned wells - Buried barrels, debris, or trash.
- Storm drain polluters may be liable for fines of up to \$10,000 per day!

Construction Best Management Practices (BMPs)


Paving/Asphalt Work



- Avoid paving and seal coating in wet weather or when rain is forecast, to prevent materials that have not cured from contacting stormwater runoff. Cover storm drain inlets and manholes
- when applying seal coat, tack coat, slurry seal, fog seal, etc. Collect and recycle or appropriately dispose of excess abrasive gravel or sand. Do NOT sweep or wash it into gutters.
- Do not use water to wash down fresh asphalt concrete pavement.
- Sawcutting & Asphalt/Concrete Removal Protect nearby storm drain inlets when saw cutting. Use filter fabric, catch basin inlet filters, or gravel bags to keep slurry
- out of the storm drain system. □ Shovel, abosorb, or vacuum saw-cut slurry and dispose of all waste as soon as you are finished in one location or at
- the end of each work day (whichever is sooner!). □ If sawcut slurry enters a catch basin, clean

it up immediately.

Concrete, Grout & Mortar Application



- □ Store concrete, grout, and mortar away from storm drains or waterways, and on pallets under cover to protect them from rain, runoff, and wind.
- □ Wash out concrete equipment/trucks offsite or in a designated washout area, where the water will flow into a temporary waste pit, and in a manner that will prevent leaching into the underlying soil or onto surrounding areas. Let concrete harden and dispose of as garbage
- □ When washing exposed aggregate, prevent washwater from entering storm drains. Block any inlets and vacuum gutters, hose washwater onto dirt areas, or drain onto a bermed surface to be pumped and disposed of properly.



- Protect stockpiled landscaping materials from wind and rain by storing them under tarps all year-round. Stack bagged material on pallets and
- under cover. Discontinue application of any erodible landscape material within 2 days before a forecast rain event or during wet weather.

L ALL DRAWINGS, SPECIFICATIONS, AND COPIES THEREOF, PREPARED AND/OR SUPPLIED BY THE ARCHITECT, SHALL REMAIN HIS PROPERTY. THEY ARE TO BE USED ON LAW COPYRIGHT OR OTHER RESERVED RIGHTS. OR FOR OTHER PROJECT IS NOT TO BE USED ON LY WITH RESPECT TO THIS PROJECT. WITH THE EXCEPTION OF THE ARCHITECT'S COMMON LAW COPYRIGHT OR OTHER RESERVED RIGHTS.

Painting & Paint Removal

- Painting Cleanup and Removal Never clean brushes or rinse paint containers into a street, gutter, storm drain, or stream.
- General For water-based paints, paint out brushes to the extent possible, and rinse into a drain that goes to the sanitary sewer.
- Never pour paint down a storm drain. □ For oil-based paints, paint out brushes to the extent possible and clean with thinner or solvent in a proper container. Filter and reuse thinners and solvents. Dispose of excess liquids as hazardous waste.
- Paint chips and dust from non-hazardous dry stripping and sand blasting may be swept up or collected in plastic drop cloths and disposed of as trash.
- Chemical paint stripping residue and chips and dust from marine paints or paints containing lead, mercury, or tributyltin must be disposed of as hazardous waste. Lead based paint removal requires a statecertified contractor.

Dewatering

- Discharges of groundwater or captured runoff from dewatering operations must be properly managed and disposed. When possible send dewatering discharge to landscaped area or sanitary sewer. If discharging to the sanitary sewer call your local wastewater treatment plant.
- Divert run-on water from offsite away from all disturbed areas. □ When dewatering, notify and obtain approval from the local municipality
- before discharging water to a street gutter or storm drain. Filtration or diversion through a basin, tank, or sediment trap may be required.
- In areas of known or suspected contamination, call your local agency to determine whether the ground water must be tested. Pumped groundwater may need to be collected and hauled off-site for treatment and proper disposal.



Protect water quality during installation, cleaning, treating, and washing!

Copper from Buildings May Harm Aquatic Life Copper can harm aquatic life in San Francisco Bay. Water that comes into contact with architectural copper may contribute to impacts, especially during installation, cleaning, treating, or washing. Patination solutions that are used to obtain the desired shade of green or brown typically contain acids. After treatment, when the copper is rinsed to remove these acids, the rinse water is a source of pollutants.

During Installation

- discharging to the sanitary sewer.
- proper disposal.
- less maintenance.

During Maintenance

Block storm drain inlets as needed to prevent runoff from entering storm drains.

Protect the Bay/Ocean and yourself!

If you are responsible for a discharge to the storm drain of nonstormwater generated by installing, cleaning, treating or washing copper architectural features, you are in violation of the municipal stormwater ordinance and may be subject to a fine.

Contact Information

Requirements for Architectural Copper

Municipalities prohibit discharges to the storm drain of water used in the installation, cleaning, treating and washing of architectural copper.



Use Best Management Practices (BMPs)

The following Best Management Practices (BMPs) must be implemented to prevent prohibited discharges to storm drains.

• If possible, purchase copper materials that have been pre-patinated at the factory.

• If patination is done on-site, implement one or more of the following BMPs:

 Discharge the rinse water to landscaping. Ensure that the rinse water does not flow to the street or storm drain. Block off storm drain inlet if needed.

• Collect rinse water in a tank and pump to the sanitary sewer. Contact your local sanitary sewer agency before

• Collect the rinse water in a tank and haul off-site for

• Consider coating the copper materials with an impervious coating that prevents further corrosion and runoff. This will Storm drain inlet is blocked to prevent also maintain the desired color for a longer time, requiring prohibited discharge. The water must be



pumped and disposed of properly.

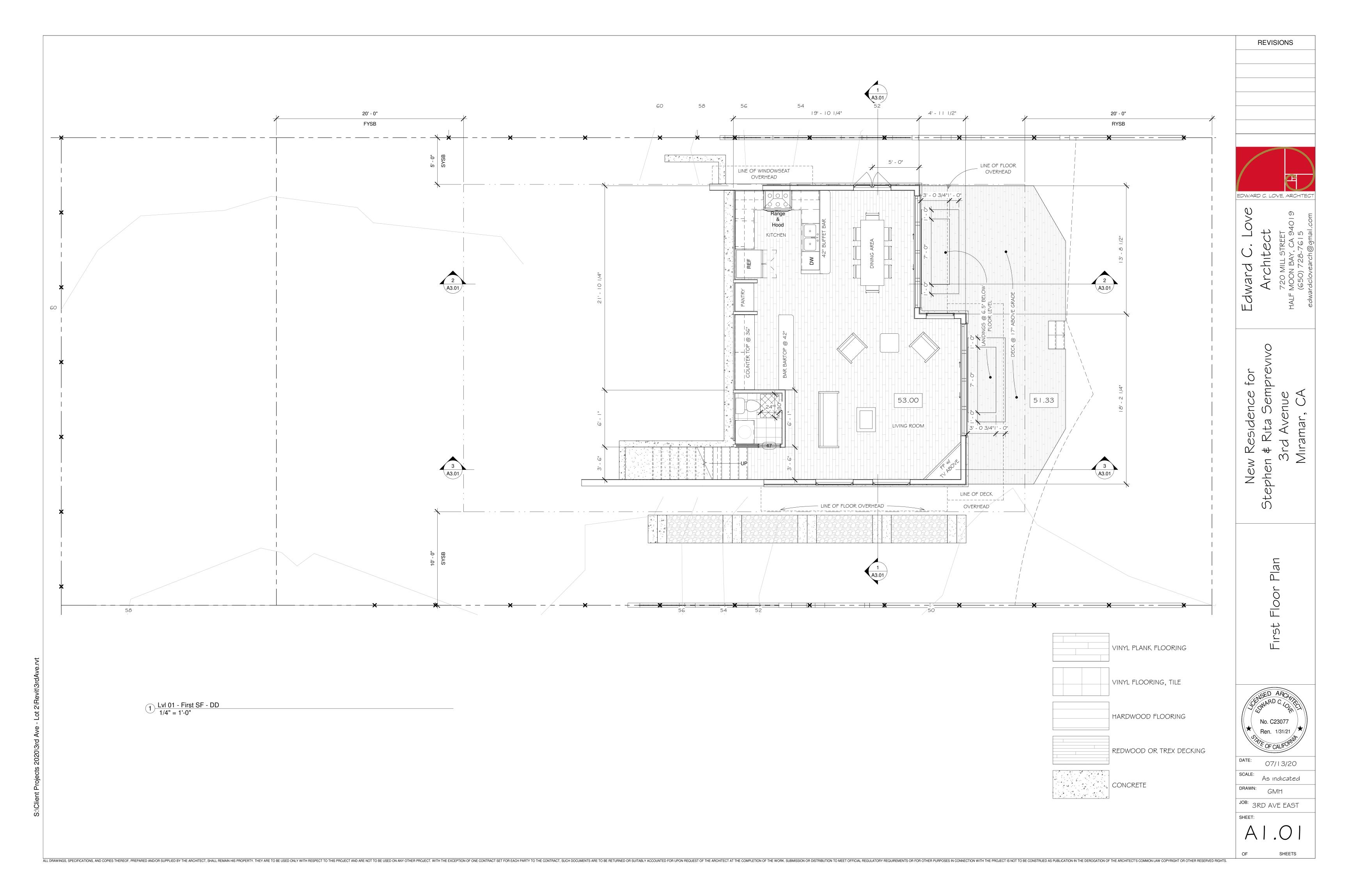
Implement the following BMPs during routine maintenance activities, such as power washing the roof, re-patination or re-application of impervious coating:

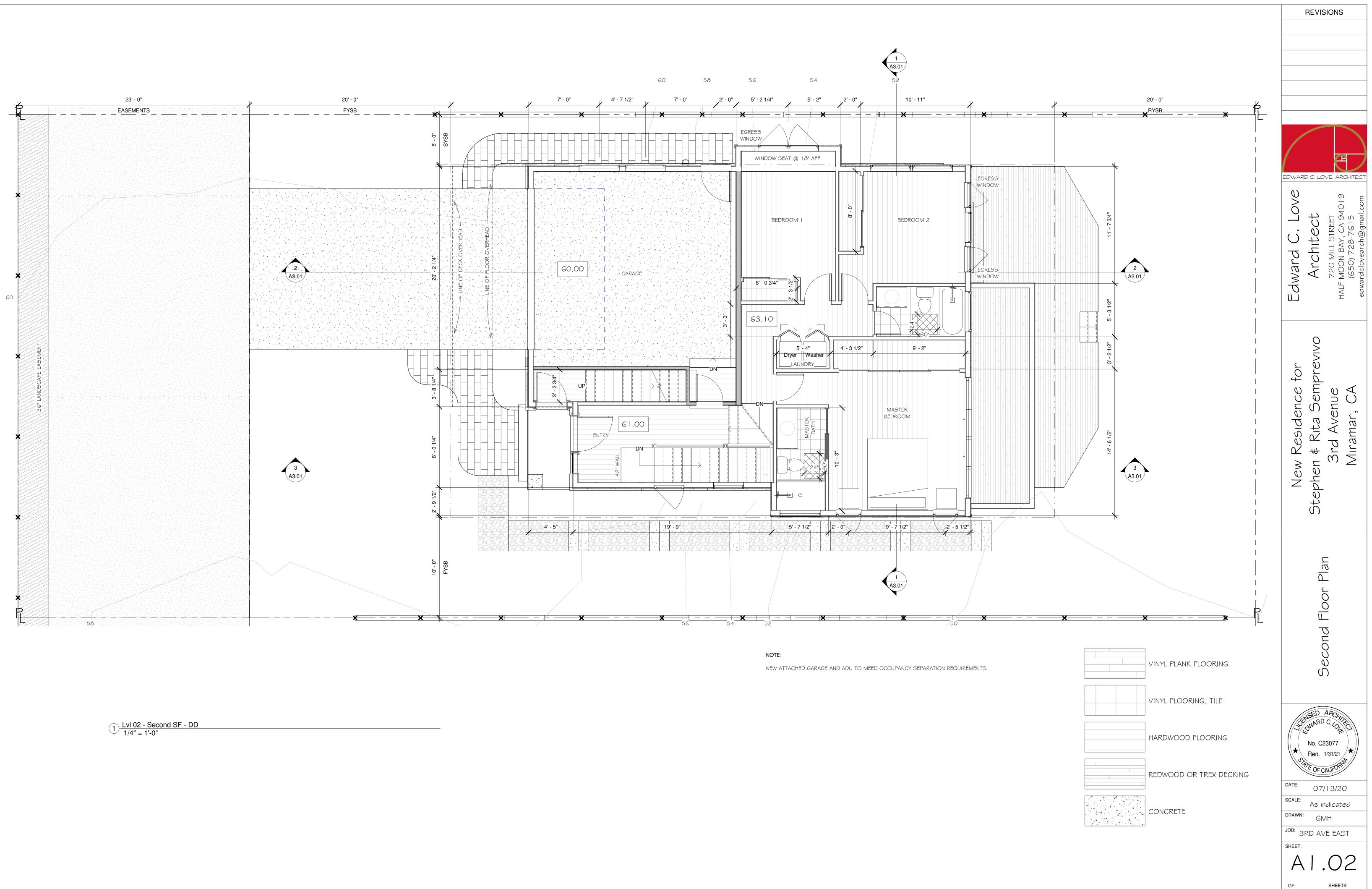
• Discharge the wash water to landscaping or to the sanitary sewer (with permission from the local sanitary sewer agency). If this is not an option, haul the wash water off-site for proper disposal.



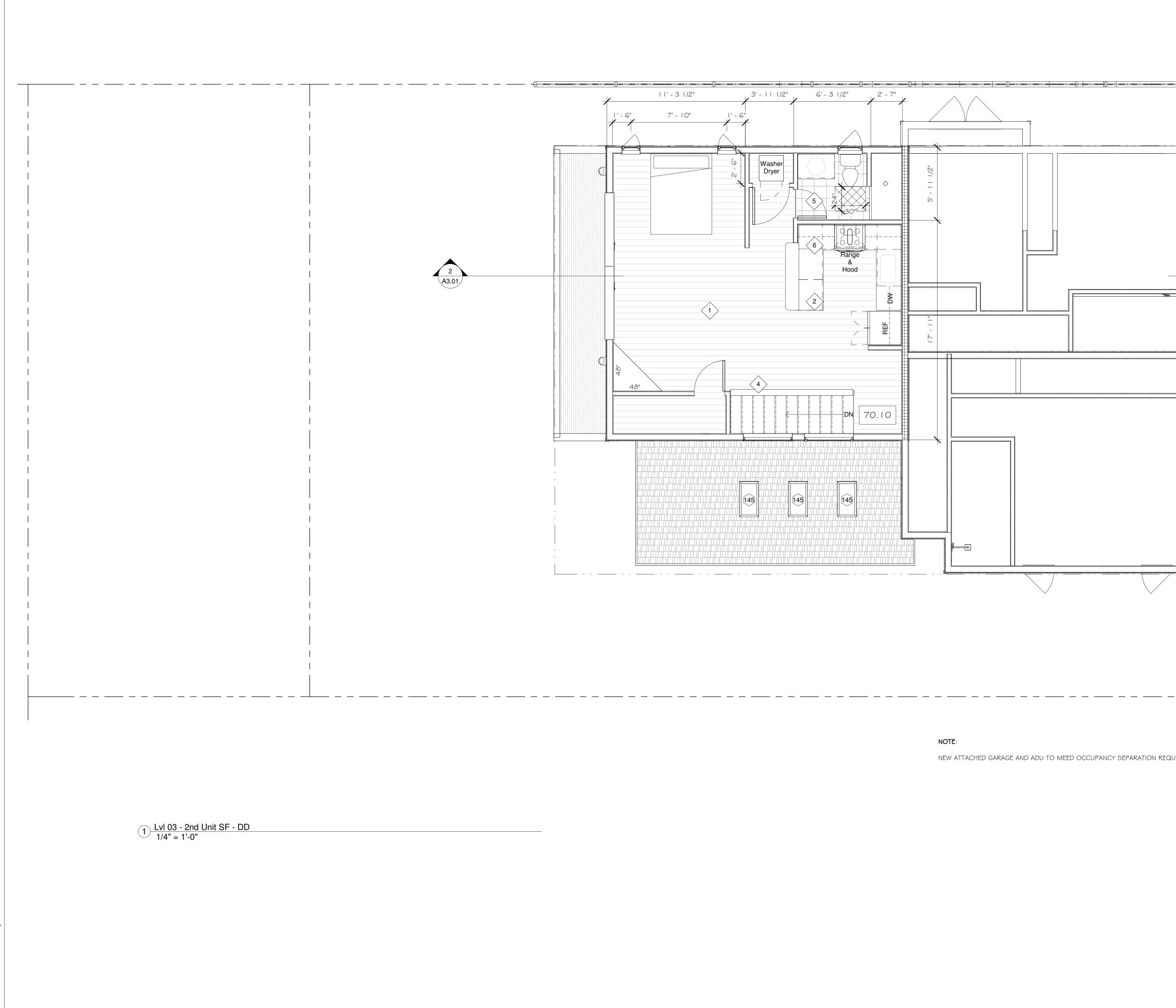
The San Mateo Countywide Water Pollution Prevention Program lists municipal stormwater contacts at www.flowstobay.org (click on "Business", then "New Development", then "local permitting agency"). FINAL February 29, 2012

C. Love Intect L STREET SAY, CA 94019 28-7615	New Residence for tephen ≰ Rita Semprevivo 3rd Avenue Miramar, CA	New Residence for Edward C. Love Stephen & Rita Semprevivo Architect 3rd Avenue 720 MIL STREET Miramar, CA (650) 728-7615		REVIS	SIONS	
New Residence for Edward C. Love tephen & Rita Semprevivo Architect 3rd Avenue 720 MILL STREET Miramar, CA (650) 728-7615 Advardovearch@amal.com	New Residence for Edward C. Love Stephen & Rita Semprevivo Architect 3rd Avenue 720 MILL STREET Miramar, CA (650) 728-7615	New Residence for New Residence for New Residence for Architect Stephen & Rita Semprevivo Architect Nor C52001 3rd Avenue Miramar, CA (650) 728-7615 Nor Stephen & Rita Semprevivo (650) 728-7615				
New Residence for Edward C. Love tephen & Rita Semprevivo Architect 3rd Avenue 720 MILL STREET Miramar, CA (650) 728-7615 Advardovearch@amal.com	New Residence for Edward C. Love Stephen & Rita Semprevivo Architect 3rd Avenue 720 MILL STREET Miramar, CA (650) 728-7615	New Residence for New Residence for New Residence for Architect Stephen & Rita Semprevivo Architect Nor C52001 3rd Avenue Miramar, CA (650) 728-7615 Nor Stephen & Rita Semprevivo (650) 728-7615				
New Residence for tephen ≰ Rita Semprevivo 3rd Avenue Miramar, CA	New Residence for Stephen ≰ Rita Semprevivo 3rd Avenue Miramar, CA	DATE: OT/13/20 Best Management Best Management Best Management Best Management Dreces Miramar, CA Miramar, CA Miramar, CA	EDWARI	D C. LC	R IVE, AR	
	ۍ ا	S S S S S S S S S S S S S S	<u>.</u>	Architect	720 MILL STREET HALF MOON BAY CA 94019	(650) 728-7615 edwardclovearch@amail.com
	Best Management Practices	DATE: 07/13/20 SCALE: DRAWN: GMH JOB: 3RD AVE EAST	New Residence for		3rd Avenue	Mıramar, CA
No. C23077 Ren. 1/31/21 DATE: OF CALIFORNIA DATE: O7/13/20 SCALE: DRAWN: GMH	3RD VILE EVOL				.3	



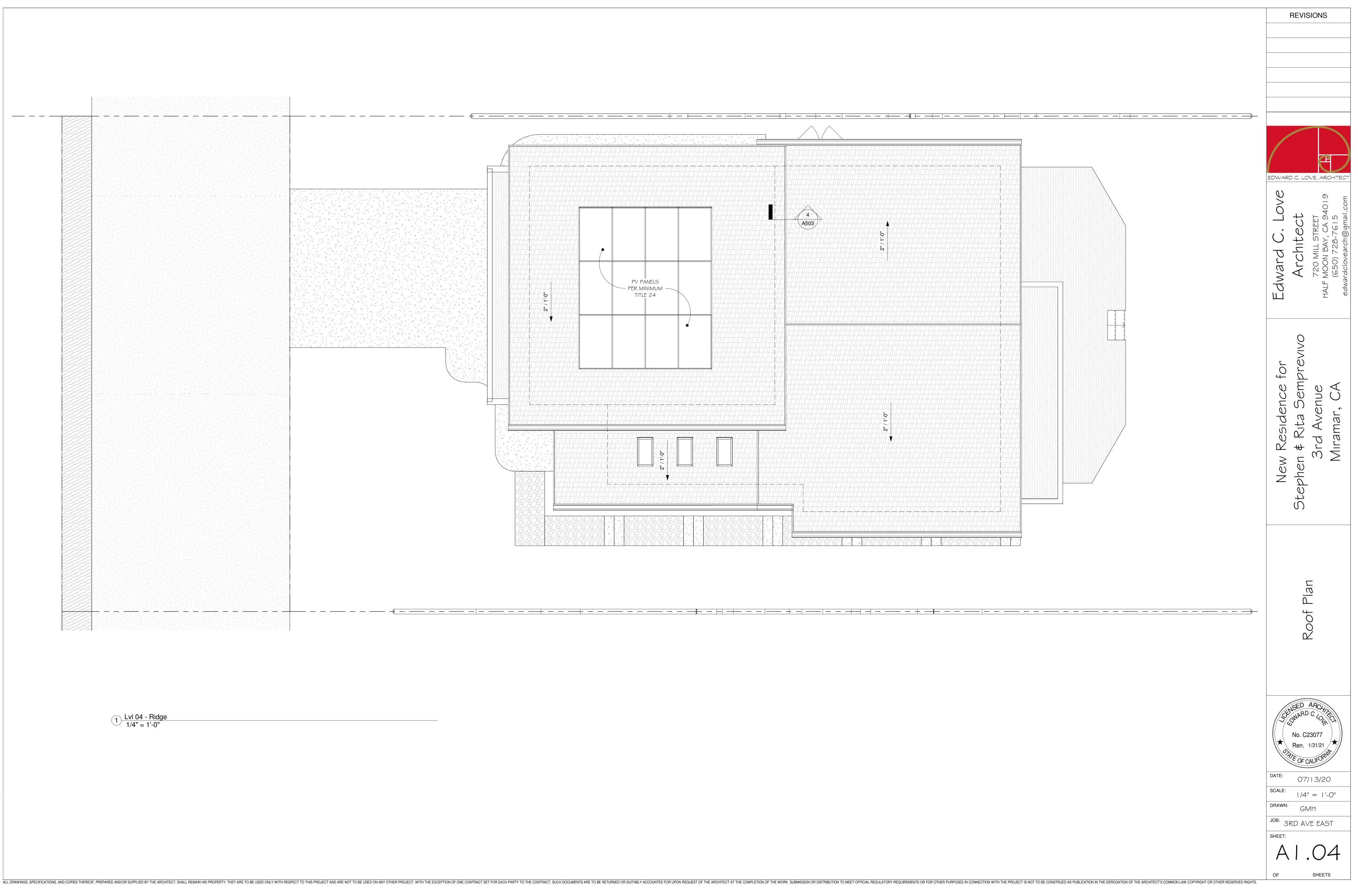


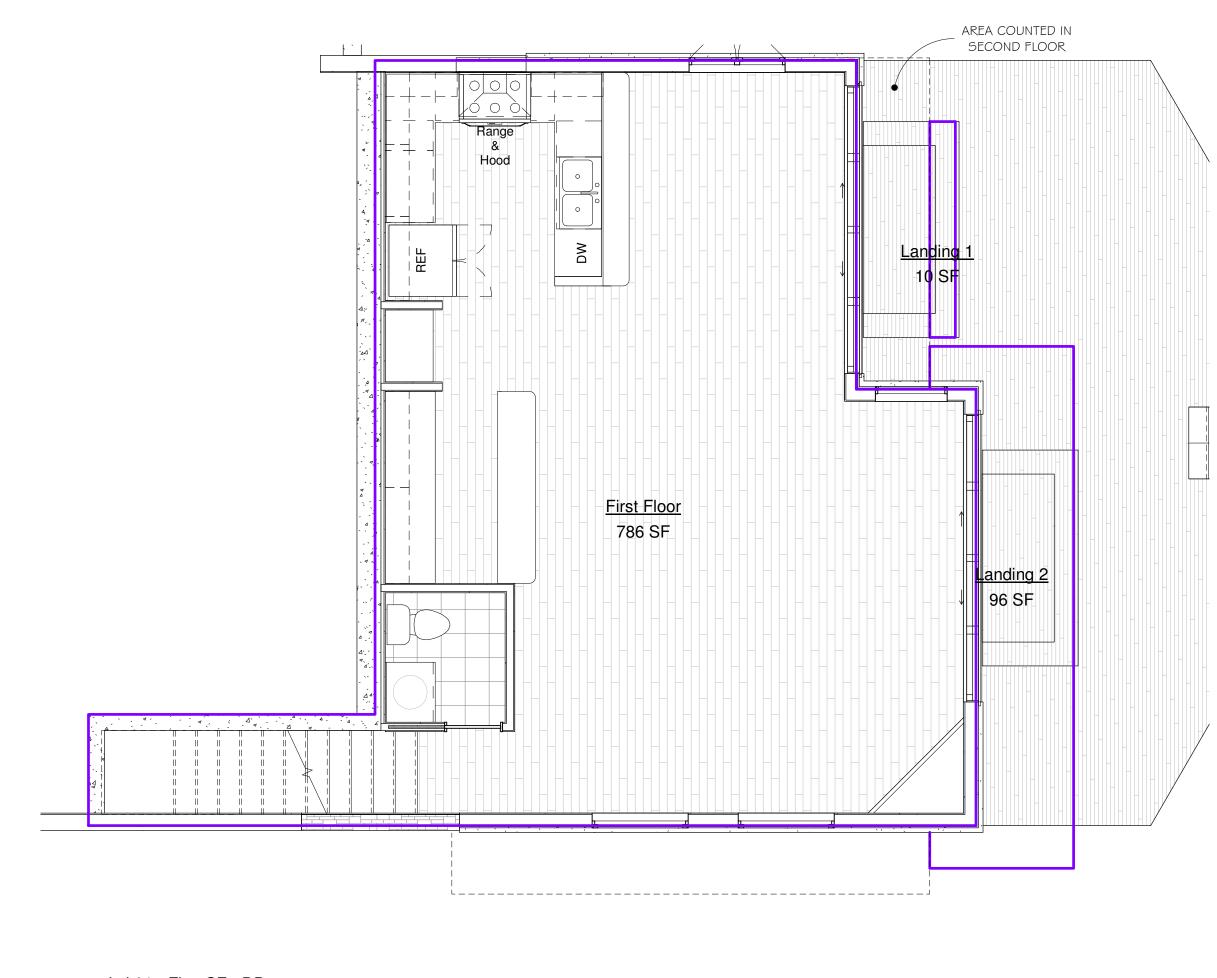
L DRAWINGS, SPECIFICATIONS, AND COPIES THEREOF, PREPARED AND/OR SUPPLIED BY THE ARCHITECT, SHALL REMAIN HIS PROPERTY. THEY ARE TO BE USED ON ANY OTHER PROJECT IS NOT TO BE CONSTRUED AS PUBLICATION OF THE ARCHITECT'S COMMON LAW COPYRIGHT OR OTHER RESERVED RIGHTS.



L ALL DRAWINGS, SPECIFICATIONS, AND COPIES THEREOF, PREPARED AND/OR SUPPLIED BY THE ARCHITECT, SHALL REMAIN HIS PROPERTY. THEY ARE TO BE USED ON LAW COPYRIGHT OR OTHER RESERVED RIGHTS.

		REVISIONS
╍┼ ┿╸╞ ╾┼ ╍╴ ┿╌╍╺╍╌╍╴╍╴╤	╾╌╍╾┼╍╶┼╍╌╍╾╌╍╼╠━╌╍╾╌╍╼╌╍╼╌╍╼┍	
		EDWARD C. LOVE, ARCHITECT
		Love 94019 5 all.com
		C. STREE AY, CA Ch@gm
		Nard Arch 720 MILI MOON B/ (650) 72 (650) 72
A3.01		Edward Arch 720 MI (650) 7 edwardclovea
		New Residence for Stephen & Rita Semprevivo 3rd Avenue Miramar, CA
		ence Ser enue
		New Residence for ohen ≰ Rita Sempre 3rd Avenue Mıramar, CA
		S S S S S S S S S S S S S S S S S S S
		S S S S S S S S S S S S S S S S S S S
		τ. Τ
		ADU Floor Plan
JIREMENTS.	VINYL PLANK FLOORING	ADL
	VINYL FLOORING, TILE	CENSED ARCHIER
	HARDWOOD FLOORING	No. C23077 ★ Ren. 1/31/21
	REDWOOD OR TREX DECKING	OF CALIFORNIA
		DATE: 07/13/20 SCALE: As indicated
		DRAWN: GMH JOB: 3RD AVE EAST
		SHEET: AI.03
		OF SHEETS

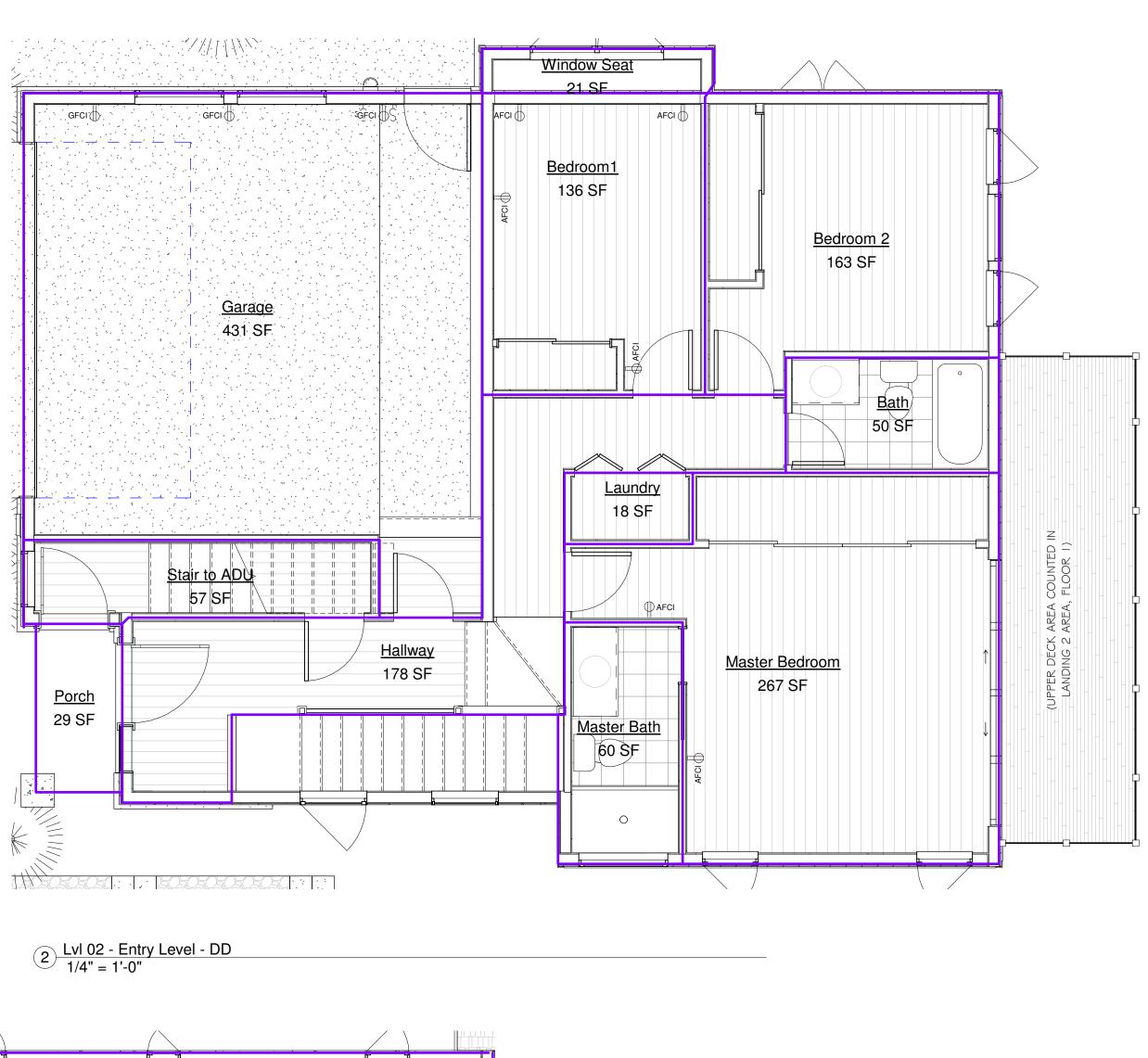


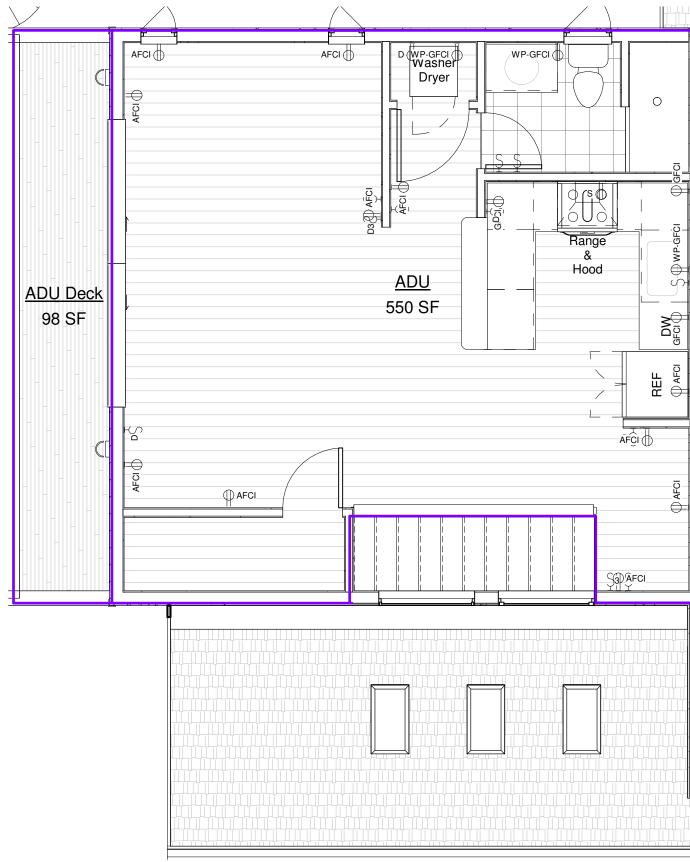


1) Lvl 01 - First SF - DD 1/4" = 1'-0"

Name	Area	Floor Area	Lot Coverage
L	1		
Lvl 01 - First SF - DD			
First Floor	786 SF	Yes	No
Landing 1	10 SF	No	Yes
Landing 2	96 SF	No	Yes
Lvl 02 - Entry Level			
Bath	50 SF	Yes	Yes
Bedroom1	136 SF	Yes	Yes
Bedroom 2	163 SF	Yes	Yes
Garage	431 SF	Yes	Yes
Hallway	178 SF	Yes	Yes
Laundry	18 SF	Yes	Yes
Master Bath	60 SF	Yes	Yes
Master Bedroom	267 SF	Yes	Yes
Porch	36 29 SF	Yes	Yes
Stair to ADU	57 SF	Yes	Yes
Window Seat	21 SF	No	Yes
Lvl 03 - 2nd Unit SF - DD			
ADU	550 SF	Yes	No
ADU Deck	98 SF	No	Yes
TOTAL		2725	1614
		0 700	
		2,732	

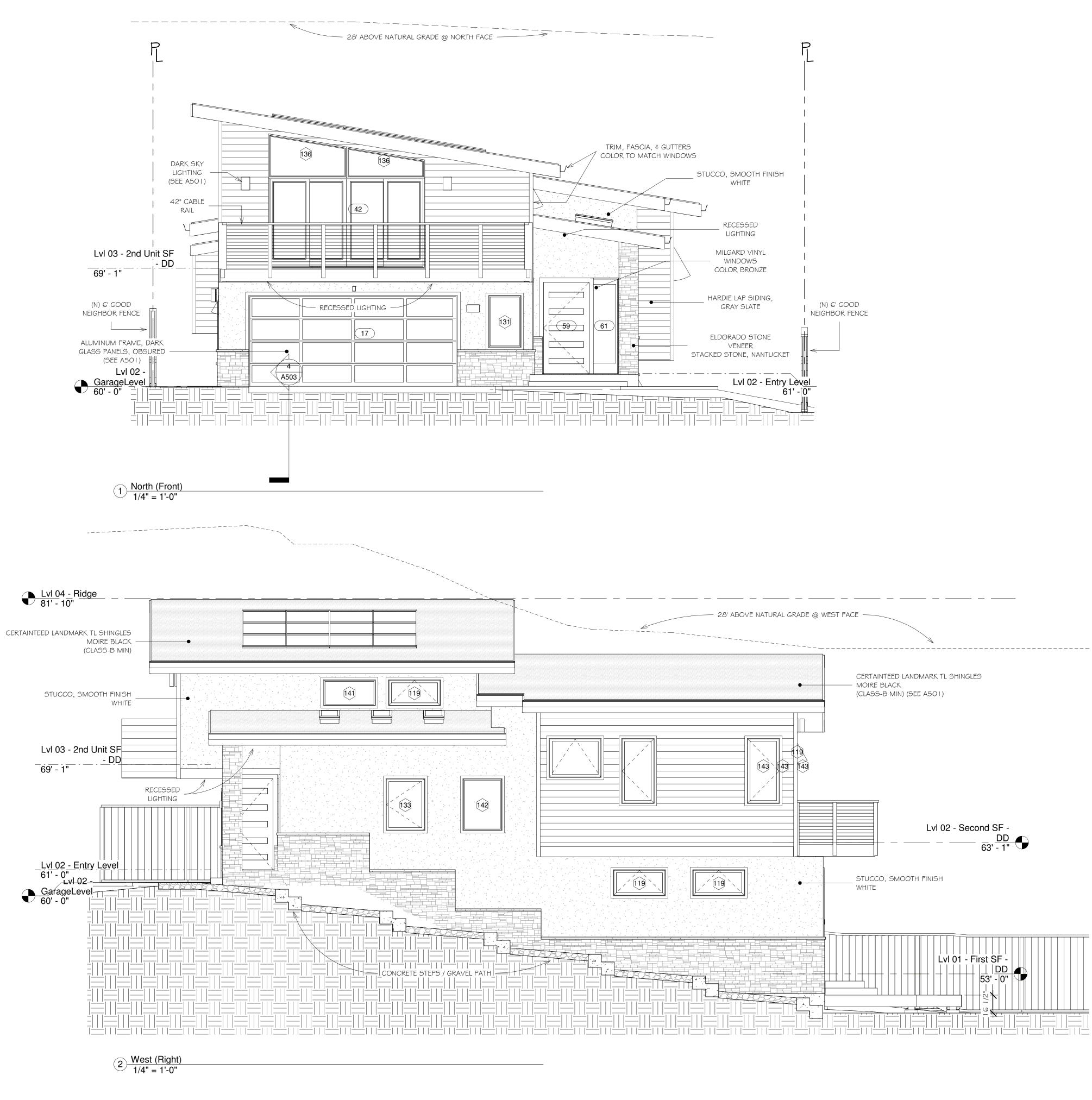
Area Schedule





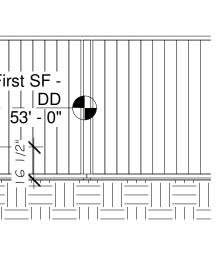
3 Lvl 03 - 2nd Unit SF - DD 1/4" = 1'-0"

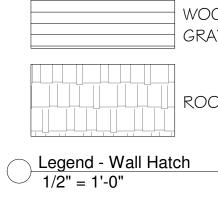




LAL DRAWINGS, SPECIFICATIONS, AND COPIES THEREOF, PREPARED AND/OR SUPPLIED BY THE ARCHITECT, SHALL REMAIN HIS PROJECT IN THE COMPLETION OF THE ARCHITECT'S COMMON LAW COPYRIGHT OR OTHER RESERVED RIGHTS.







ROOF MATERIAL TBD

WOODTONE LAP SIDING, GRAY SLATE

ELDORADO STONE VENEER, STACKED STONE, NANTUCKET

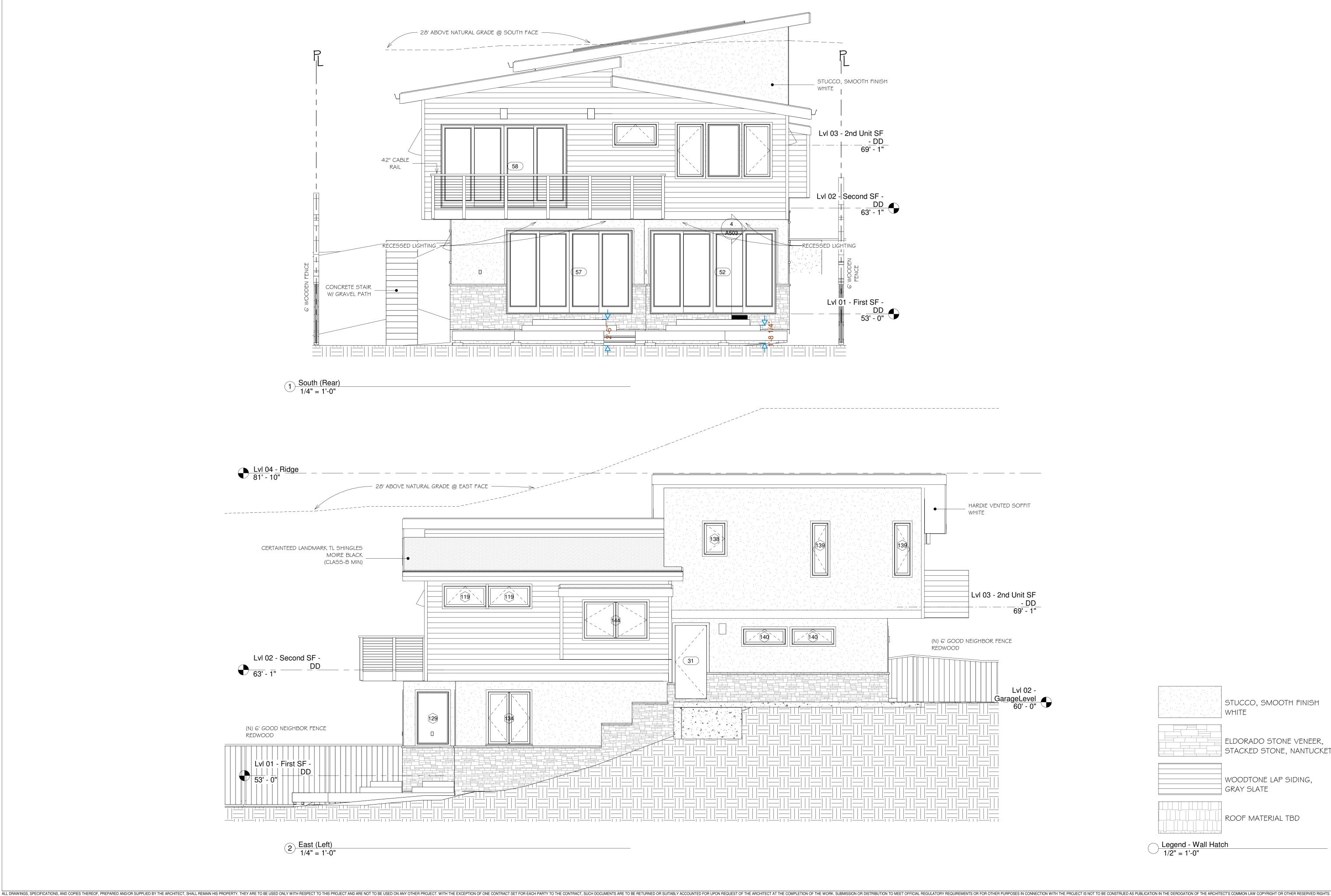
STUCCO, SMOOTH FINISH WHITE

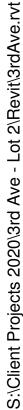
			R		
	Edward C. Love	Architect	720 MILL STREET		edwardclovearch@gmail.com
	New Residence for	Stephen & Rita Semprevivo	3rd Avenue	Miramar, CA	
		Elevation - North ¢	West		
Г		No. C2 Bon) ★ /)
	DATE: SCALE: DRAWN: JOB: 31 SHEET: A	As ır Aut	/I 3/2 ndicat hor /E EAS	ed	


SHEETS

OF

REVISIONS

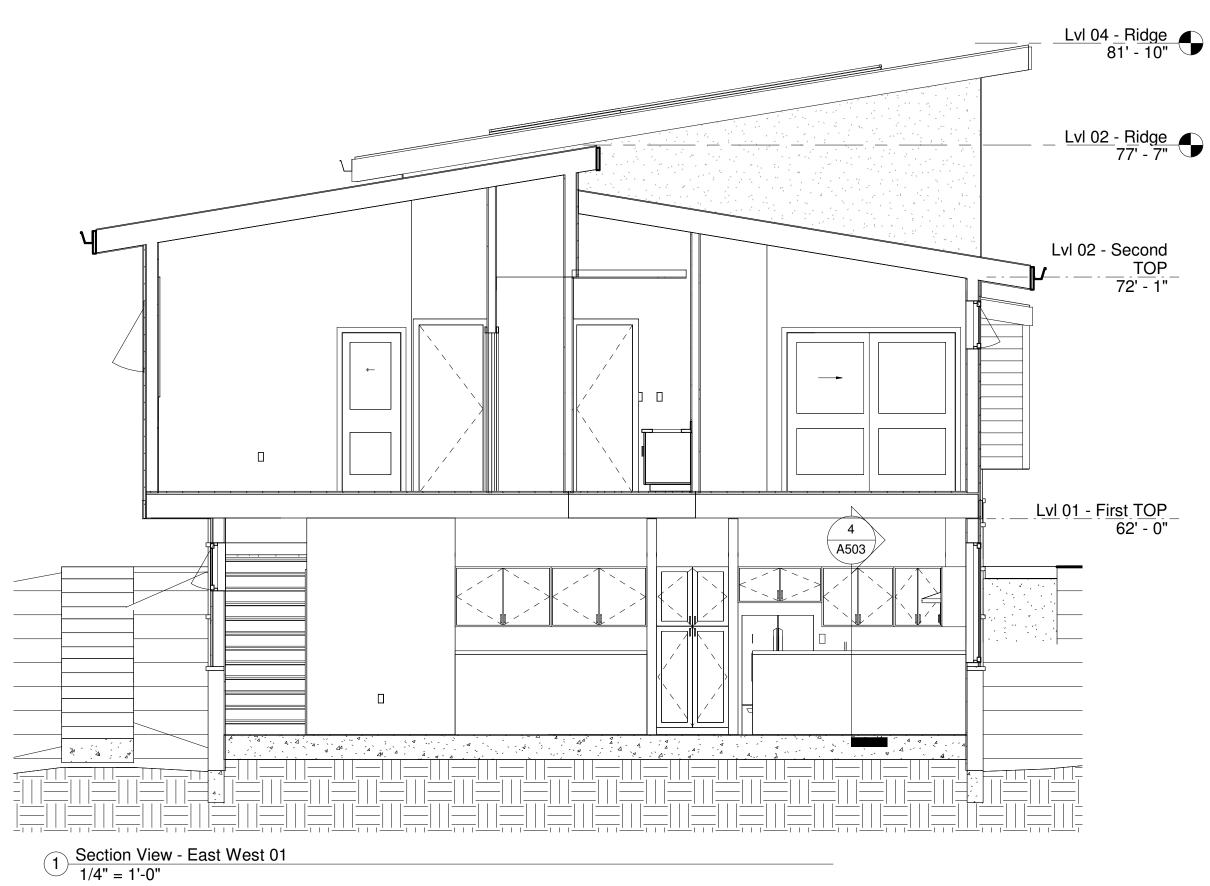


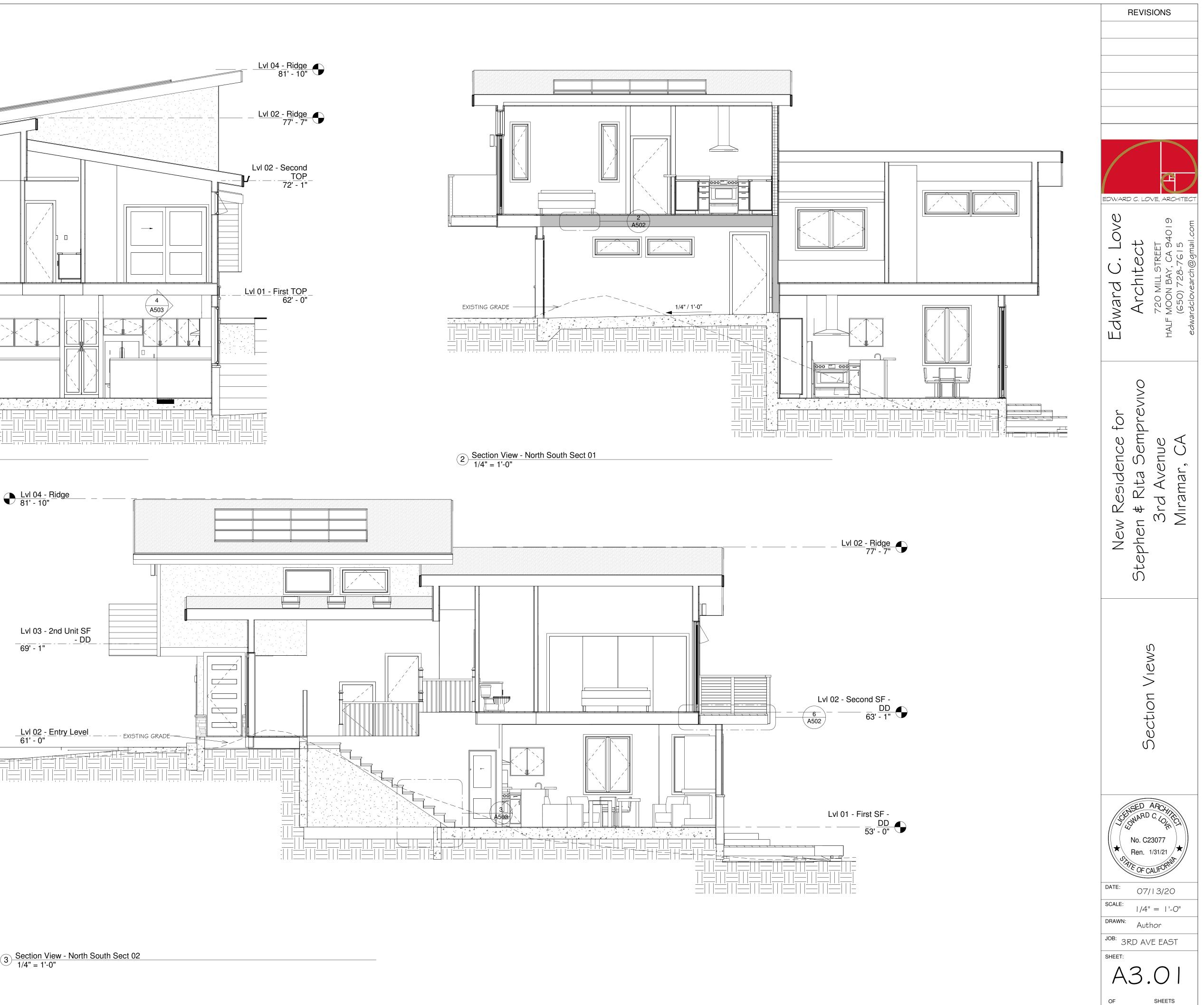


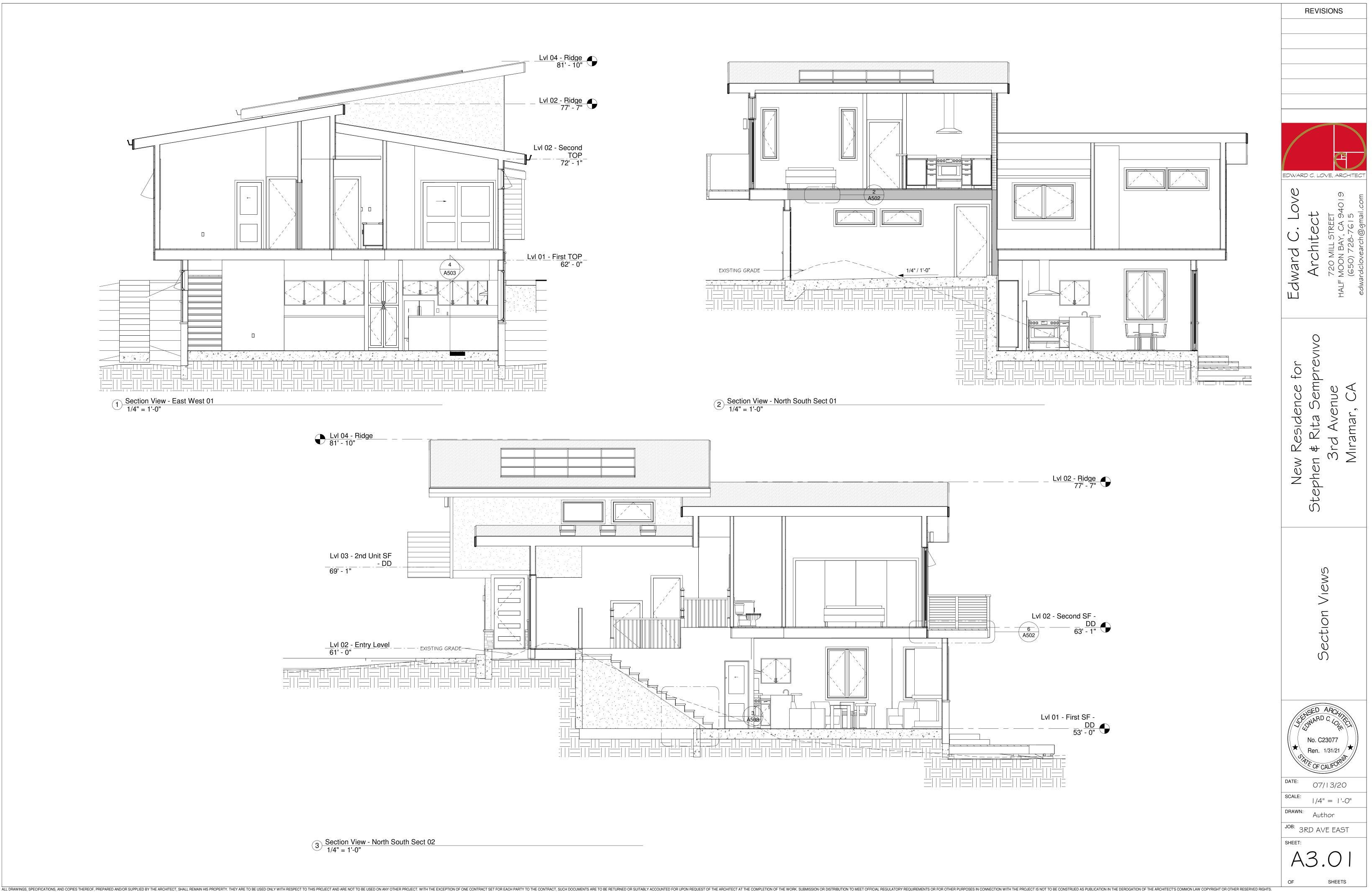


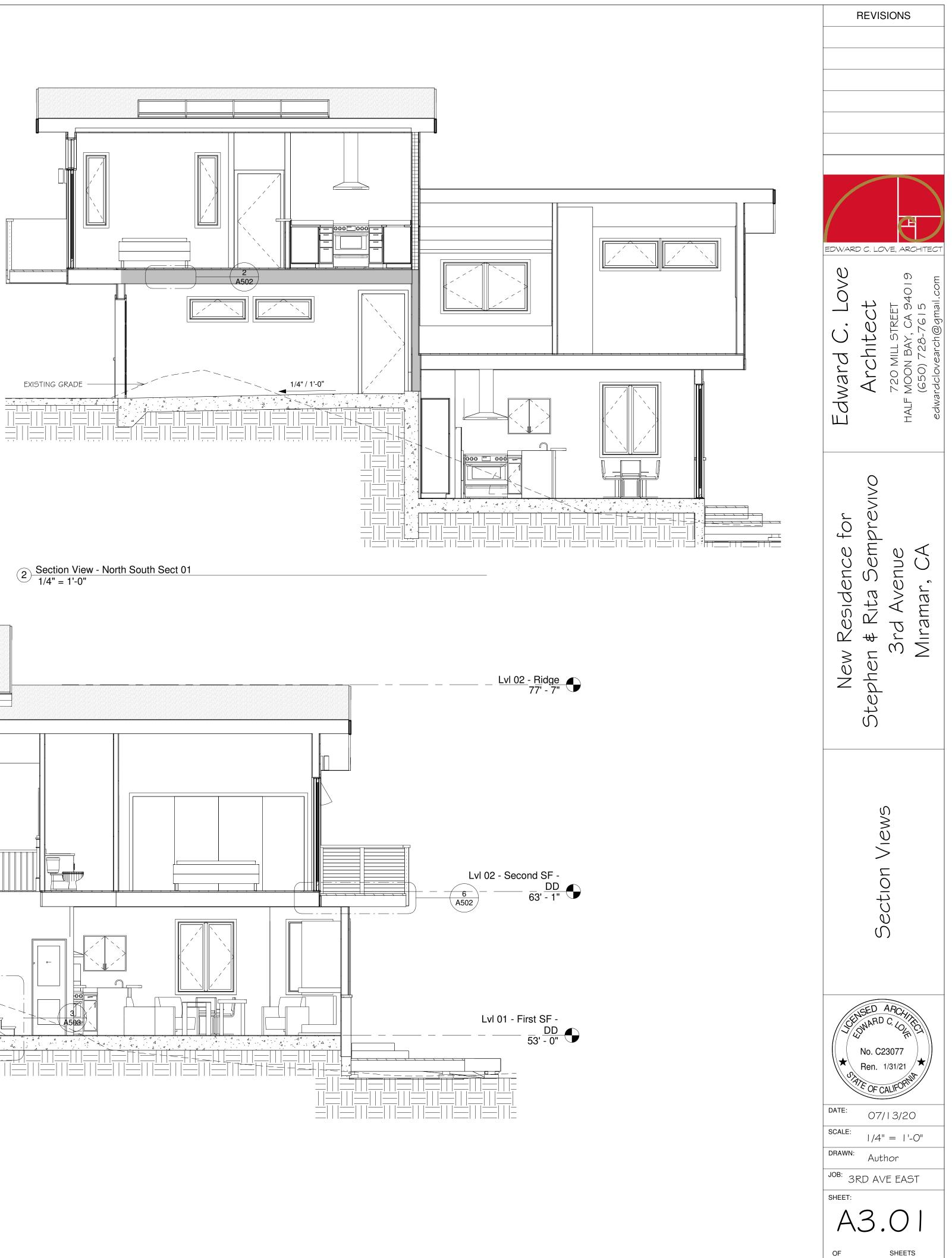
Lvl 02 -GarageLevel 60' - 0"

<u>- DD</u> 69' - 1"












STYLE AND CONSTRUCTION



- Aluminum frame provides a virtually maintenance-free, long-lasting door.
- Tempered glass, acrylic or solid aluminum panel options. Insulated glass is also available for increased energy efficiency. Integral reinforcing fin provides increased
- strength and longevity. Heavy-duty steel ball bearing rollers with


FRAME/SOLID PANEL COLOR OPTIONS



Everything You Need

- Minimal and even sightlines across all operating styles provide a clean look that is visually appealing
- Our reimagined contemporary look to the SmartTouch[®] window lock on single hung and sliders practically disappears from view when closed
- Worry-free vinyl construction that won't corrode and does not need to be painted Eight premium exterior vinyl finishes to choose
- from • Windows made to custom specifications with 2-7/8" jamb depth, perfect for 2" blinds
- · Suitable for new construction and replacement window projects
- ENERGY STAR® packages designed for your specific climate
- · Weep hole covers and pull rail screens come standard to help your windows continue to perform their best

Even Sightlines All Trinsic" Series windows come



Windows and Doors for the Energy-Conscious Homeowner

nd Solar Heat Gain Coefficie			the zones shown.
	hand Whend		
Zone	U-Factor	SHGC	Your energy efficient windows could include one or more of the following features based on your climate.
Zone ENERGY STAR v6 Northern	U-Factor 0.27	SHGC	Your energy efficient windows could include one or more of the following features based on your climate. SunCost* or SunCostMAX*
	and a formation	SHGC - 0.40	Your energy efficient windows could include one or more of the following features based on your climate. SunCoat [®] or SunCoatMAX [®] EdgeGardMAX [®]
ENERGY STAR v6 Northern	0.27		Your energy efficient windows could include one or more of the following features based on your climate.



Product Overview

<u>Specifications</u>





Milgard Energy Performance Options

Zone	U-Factor	SHGC
ENERGY STAR vG Northern	0.27	-
ENERGY STAR v6 North-Central	0.3	0.4
ENERGY STAR v6 South-Central	0.3	0.25
ENERGY STAR v6 Southern	0.4	0.25
R5	0.20	

	Product Heigh Product Width		8.01 4.49		
	3000 Bright White	Color	[•] Rendering Index		80
e Cylin <i>c</i>	ler Lights Fix Aluminum		or/Finish /Lens Type	Black	Frosted
Integi	rated LED Liq O 60		ut (lumens) per of Bulbs Require	360 ed	0
	Dark Sky,Weat	stant			
	Hardwired 2.291b				
	Modern				

<image/> <image/> <section-header><image/><section-header><image/><section-header><section-header><section-header><section-header><section-header><section-header><section-header><section-header><section-header><section-header><section-header></section-header></section-header></section-header></section-header></section-header></section-header></section-header></section-header></section-header></section-header></section-header></section-header></section-header>	<section-header><section-header><section-header><section-header><list-item><list-item><list-item><list-item><list-item><list-item><list-item><list-item><list-item><list-item><list-item><list-item><list-item><list-item><list-item><list-item><list-item><list-item></list-item></list-item></list-item></list-item></list-item></list-item></list-item></list-item></list-item></list-item></list-item></list-item></list-item></list-item></list-item></list-item></list-item></list-item></section-header></section-header></section-header></section-header>	<section-header><section-header><section-header><section-header><section-header><section-header><section-header><section-header><section-header><section-header><text><text><text><text><text></text></text></text></text></text></section-header></section-header></section-header></section-header></section-header></section-header></section-header></section-header></section-header></section-header>	Milgand Energy Performance OptionsZoneU-FactorSHGCENERGY STAR vG Northerm0.27-ENERGY STAR vG North-Central0.30.4ENERGY STAR vG South-Central0.30.25ENERGY STAR vG South-Central0.40.25R50.20-Your energy efficient windows could include one or more of the following features based on your climate:-SunCoat@ or SunCoatMAX@ Low-eEdgeGardMAX@ spacersArgon or Krypton gas-filledHth SurfaceTuple Glaze	sidence for Sidence for Rita Semprevivo Avenue Mar, CA Edward C. Love Architect 720 MIL STREET HALF MOON BAY, CA 94019 (550) 728-7615 edwardclovearch@gmail.com
Per a Province and a province of the next consideration of the next		Construction with hand This uniquely designed who want to enrich the Darksky certified Light color is 3000K (360 Lumens 80 CRI and uses only Specifications Product Depth (in.) Product Length (in.) Product Length (in.) Details Actual Color Temperature	5.5-Watt 5.91 Product Height (in.) 8.01 8.01 Product Width (in.) 4.49 ure (K) 3000 Color Rendering Index 80 Bright White Color Rendering Index 80 ct Type Cylinder Lights Fixture Color/Finish Black Aluminum Glass/Lens Type Frosted ed Integrated LED Light Output (lumens) 360 ts) 0 Number of Bulbs Required 0 GO O Number of Bulbs Required 0	A B B B B B B B B B B B B B B B B B B B

