





Connect the Coastside

Overview Community Meeting

May 30, 2020



Technology Notes



Microphones are muted for the presentation



This workshop is being recorded



You can submit your questions in the chat box



If you are having technical difficulties, email Elaine Melnik emelnik@smcgov.org



Welcome



Agenda

- Welcome
- Group Agreements
- Who's in the Room
- Presentation
- Community Conversation in Breakout Groups
- Report Out
- Next Steps
- Close

Group Agreements



Speak from your own experience



Listen for understanding



Respect differences; be curious



Let everyone participate



Allow the facilitator to guide the process

Poll Question



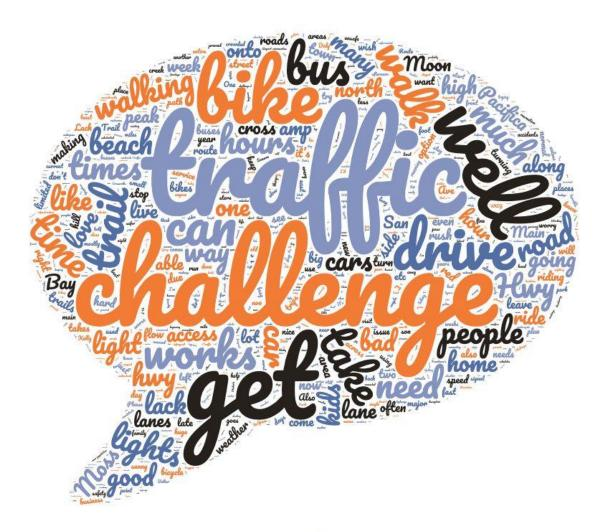
Presentation Topics

- Survey Themes
- Plan Overview
- Planning Goals
- Recommendations
- Plan Implementation





What is working well for you? What is your biggest challenge?

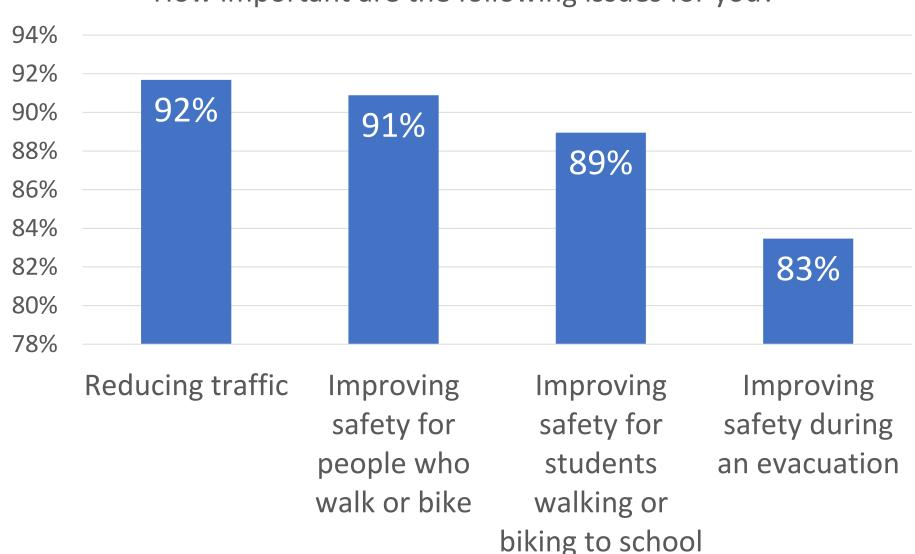


What changes would you most like to see on the Coastside?



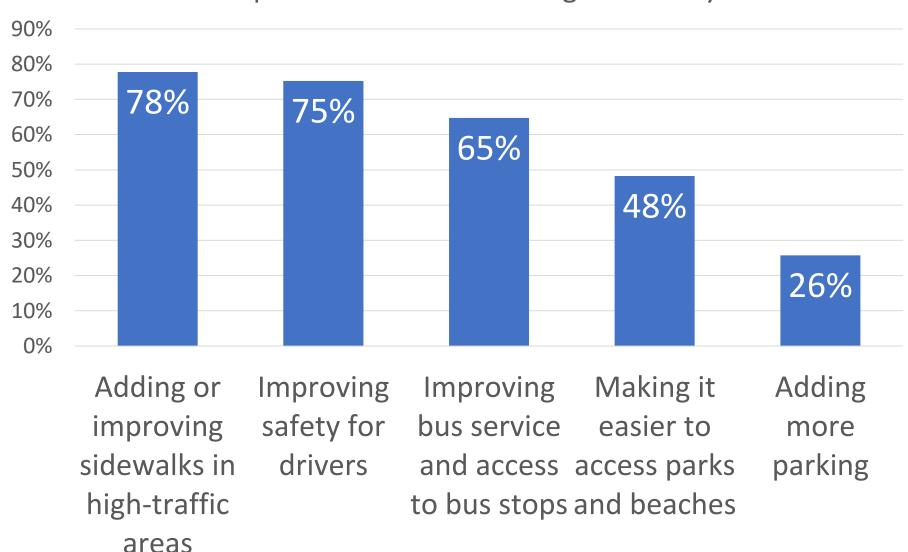
Top issues rates as very important or important:

How important are the following issues for you?



Top issues rates as very important or important:

How important are the following issues to you?





What topics does the plan cover?





BIKING







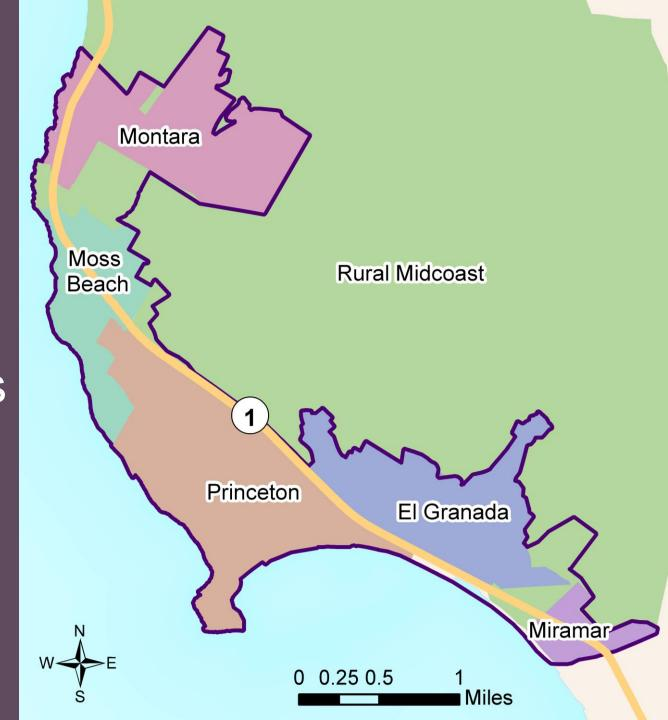
DRIVING

LAND USE

Planning Area



Midcoast Communities



Other Planning Efforts



Active Transportation Plan



Climate Action Plan



Plan Princeton



Reimagine SamTrans





Midcoast Mobility Values

- Improve traffic
- Safety
- Choice
- Sustainability
- Coastal access
- Midcoast character



Poll Question





Goal 1: Improve existing traffic and roadway conditions on the Midcoast.



Goal 2: Lessen the cumulative traffic impacts from future development on the Midcoast.



Goal 3: Increase opportunities for walking, biking, and riding transit on the Midcoast to provide an alternative to motor vehicles and reduce roadway traffic.



Goal 4: Respect the character of Midcoast communities and protect coastal resources.



Goal 5: Maintain and improve access to coastal resources for both residents and visitors.

Poll Question









- A multimodal trail parallel to Highway 1
- Safe crosswalks across Highway 1
- Add sidewalks, where missing
- Complete Coastal Trail















- Multimodal trail
- Bike lanes along Highway 1
- Bikeway along Airport Street
- Widen the shoulders of Capistrano Road for bike route
- · Install bicycle parking







- Add turn lanes, acceleration lanes and passing lanes
- Add stop signs, where missing
- Add roundabout or signals at intersections with heavy traffic
- Traffic calming projects
- Parking improvements
- Highway 1 shoulder improvements



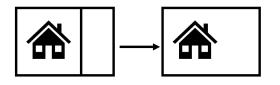






- Bus stop improvements
- Increased Weekend and Commute SamTrans Service
- Park and Ride lots











Lot Merger Program Lot Retirement Program

Transportation Impact Mitigation Fee

Poll Question





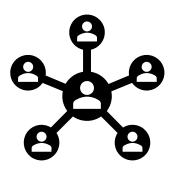
Project Evaluation and Prioritization

- Project Cost
- Ease of Implementation
- Multimodal Connectivity
- Safety and Circulation
- Shoreline Access
- Annual Cost



Questions?

Breakout Conversations



- What have you learned about your transportation experience during this time of shelter in place?
- What is your reaction to the goals of Connect the Coastside?
- Which one or two project ideas are most important to you for improving transportation on the Coastside?

Report Out







Public Outreach

Next Steps



Update plan based on public comments



Final Draft Review Process

Community Focused Meetings



- June 15th Moss Beach and Montara Meeting
 - Register at bit.ly/CTCJune15
- June 25th El Granada, Miramar & Princeton Meeting
 - Register at bit.ly/CTCJune25



Thank You

For questions or comments please contact:

Katie Faulkner kfaulkner@smcgov.org

To read the full plan and view additional resources, please visit:

https://planning.smcgov.org/connectcoastside

Post-meeting Survey



- Share your feedback on today's meeting
- Share additional thoughts about Connect the Coastside